ATTACHMENTS ORDINARY COUNCIL AGENDA 27 MARCH 2018

Attachment No. 1:

Ordinary Council Meeting held on 27 February 2018

Attachment No. 2:

Petition

Attachment No. 3:

85 Old Perth Road, Bassendean

Site, floor and elevation plans

Attachment No. 4:

301 Collier Road, Bassendean

- Site, Floor and Elevation Plans
- Parking allocation plan
- Business details, applicant use confirmation letter, proposed class timetable
- Parking Audit
- Schedule of submissions
- Letter of support from landowner, owner Snapes Removals and current student.
- Correspondence for objections from Catalanos Seafood.

Attachment No. 5:

Lot 125 (Unit 3 No. 335) Collier Road, Bassendean

- JDAP Notice of Determination
- Form 1 Responsible Authority Report
- Proposed plan of development

Attachment No. 6:

2 -8 Clune Street, Bassendean

- SAT Approval
- Proposed plans of development

Attachment No. 7:

Line marking drawing for North Road on-street parking.

Attachment No. 8:

- Public Transport Authority letter of 13 March 2018
- Broadway PSP Map of area showing current structure

Attachment No. 9:

- FLYT Consultation Report Whitfield Street
- Community Responses "Your Say Bassendean"

Attachment No. 10:

2017/18 Revised Financial Statements for the P/E 30 June 2018, including the revised budget amounts.

Attachment No. 11:

Request for Sponsorship - Letter from Applicant

Attachment No. 12:

Copy of the Town of Vincent Advisory Group Policy 4.2.12

Attachment No. 13:

- Minutes of the River Parks Committee held on 6 February 2018.
- Friends of Bindaring Park Bassendean, response to Town of Bassendean on the Bindaring Wetland Concept Plan.
- Department Of Biodiversity, Conservation & Attractions; Rivers & estuaries Division, Bindaring wetland Concept Design Review.
- Co Terra Bindaring Wetland Concept Sheet 1: Rev C, Sheet 2: Rev C and Sheet 3: Rev C.
- Co Terra Bindaring Wetland Concept Plan Development Report Revision 1.

Attachment No. 14:

- Minutes of the meeting of the Bassendean Local Emergency Management Committee held 7 March 2018.
- 2017 Town of Bassendean Local Recovery Plan
- 2017 Town of Bassendean Local Emergency Management Arrangements

Attachment No. 15:

Access and Inclusion Committee Minutes of 14 March 2018.

Attachment No. 16:

Audit & Governance Committee Minutes of 14 March 2018.

Attachment No. 17:

List of Accounts

Attachment No. 18:

Financial Statements

Attachment No. 19:

Circular and application to the Minister from the Department of Local Government

Confidential Report and Attachments

ATTACHMENT NO. 1

TOWN OF BASSENDEAN MINUTES ORDINARY COUNCIL MEETING 27 FEBRUARY 2018

	TABLE OF CONTENTS	NΙα
1.0	Page Declaration of Opening/Announcement of Visitors	1
2.0	Public Question Time and Address by Members of the Public	1
3.0	Attendances, Apologies and Applications for Leave of Absence	8
4.0	Deputations	9
5.0	Confirmation of Minutes	9
6.0	Announcements by the Presiding Person Without Discussion	10
7.0	Petitions	10
8.0	Declarations of Interest	10
9.0	Business Deferred from Previous Meeting	10
10.0	Reports	10
10.1	Adoption of Recommendations en bloc	10
10.2	Street Lighting Audit – Within 200m Radius of Success Hill Tr Station	ain 12
10.3	Waste Collection Option Survey (Three Bin System)	13
10.4	Non-Compliant Verge Treatment at 115A Anzac Terra Bassendean	ice, 15
10.5	Success Hill Ingress and Egress - Community Feedback	15
10.6	Railway Parade Proposed Principal Shared Path -Commun	nity 17
10.7	1 Surrey Street, Bassendean – Expenditure	19
10.8	Unauthorised Reroofing, stormwater management and exter building works to a property listed on the State Register of Herita Places at 1 River Street, Bassendean	
10.9	Draft State Planning Policy (SPP) 4.1 – Industrial Interface	22

	10.10	Crèche Services for Meetings	23
	10.11	Bassendean Bowling Club Lease Agreement Renewal	25
	10.12	Appointment of a Member to the Access and Inclusion Commit 2017-19 Term	tee 25
	10.13	Mayor's Report: Chief Executive Officer Recruitment Process	26
	10.14	Design Bassendean Committee Meeting held on 7 February 2018	8 26
	10.15	People Services Committee (PSC)Meeting held on 13 February 20	018 27
	10.16	Audit & Governance Committee Meeting held on 14 February 20	18 27
·	10.17	Determinations Made by the Principal Building Surveyor	28
1	10.18	Determinations Made by Development Services	28
	10.19	Use of the Common Seal	28
,	10.20	Calendar for March 2018	28
	10.21	Implementation of Council Resolutions	29
•	10.22	Accounts for Payment – January 2018	29
	10.23	Financial Statements – January 2018	29
11.0		Motions of Which Previous Notice has Been Given	30
	11.1	Notice of Motion – Cr Hamilton: Reward and Penalty: Vandalism trees on public property	of 30
12.0	Annou	incements of Notices of Motion for the Next Meeting	31
13.0		Confidential Business	31
	13.1	Request to Purchase Lot 5 (No. 246) Morley Drive East, Eden Hil	l 31
	13.2	Appointment of Members to Economic Development Committee - 2017 to 2019	- 33
	13.3	Sports Achievement Award	34
	13.4	Mayor's Report – Chief Executive Officer Recruitment	34
14.0		Closure	36

TOWN OF BASSENDEAN

MINUTES

ORDINARY COUNCIL MEETING

HELD IN THE COUNCIL CHAMBER, 48 OLD PERTH ROAD, BASSENDEAN

ON TUESDAY 27 FEBRUARY 2018 AT 7.00PM

1.0 DECLARATION OF OPENING/ANNOUNCEMENT OF VISITORS

The Presiding Member declared the meeting open, welcomed all those in attendance and acknowledged the past and present traditional owners and custodians of the land on which the meeting was held.

2.0 PUBLIC QUESTION TIME & ADDRESS BY MEMBERS OF THE PUBLIC

2.1 Public Question Time

<u>Questions from Mr Donald Yates 10 Thompson Road</u> Bassendean

CEO Jarvis' Questions

You have 140 FTE's less 47 involved with Wind in the Willows and HACC for a balance of 93 FTE's.

With 16,000 population in an inner urban local govt, the Productivity Commission has a 77 FTE benchmark.

- 1. After 9 years as CEO, why are there 20% more staff than the FTE benchmark?
- 2. What is the estimated annual cost of the 20% possible overstaffing levels?

In support of his question, Mr Yates provided the following image to Councillors:



July 2012

Performance Benchmarking of Australian Business Regulation: The Role of Local Government as Regulator

Productivity Commission Research Report Volume 1

Table 4.6 Local government full time equivalent employees

By LG o	classification		7			
	Capital City	Urban Metro	Urban Fringe	Urban Regional	Rural	Remote
Number of FTE employ	/ccs					
Median	721	454	433	315	52	105
Highest	9 693	2 630	918	1 665	196	149
Lowest	118	41	92	24	15	26
Per 1 000 population						
Median	0.8	4.8	4.3	7.9	13.8	38.2
Highest	36.3	8.4	9.1	12.4	31.0	119.9
Lowest	1.2	3.5	3.0	4.1	1.1	9.1

Source: Productivity Commission survey of local governments — general survey (2011-12, unpublished).

Bassendean population: 15, 092 (2016 Census) so the Urban Metro LG median number of FTE's is 72.

Please note the last two lines have been added by Mr Yates, and the title and table do not appear together in the report.

Response

The Productivity Commission provided the following response:

"Bob, thanks. I am aware of that work. The use of the term benchmark in that report refers to regulations and related activities. A main object of the report was to establish and compare the main local government regulations and regulatory activities impacting on business (below). This was the intended point of comparison. The report was not intended to provide efficiency metrics or to produce binding points of comparison. I would imagine FTE varies a lot even across comparably sized LGAs for a whole range of reasons. Anyway, hope this helps in answering the question."

Object of report

The Commission has been asked to benchmark the role of LG as regulators and their impact on business costs by:

 identifying the nature and extent of LG regulatory responsibilities that impact on business costs and the variation in these responsibilities across LGs both within, and between, the states and territories.

- clarifying the extent to which LGs implement and enforce national, state and/or territory policies and to what extent they apply additional policies of their own.
- assessing whether differences in regulatory responsibilities and how they are exercised by LGs have material impacts on costs incurred by business
- identifying leading regulatory practices for LG, both domestically and internationally, which have the capacity to reduce unnecessary regulatory costs for business while sustaining good regulatory outcomes.

The West Australian Local Government Association has advised the following:

"I am unaware of the source of Mr Yates industry standard for employment levels in Local Government.

Local Government is a very difficult sector to provide benchmarks as the levels of staffing will be determined by the services and functions the Local Government undertakes and the level of service of those services and functions.

For example some Local Governments provide aged care and child care and some don't, others have fully staffed recreation centres and gymnasiums and some don't.

The list of different services that Local Governments undertake is large and is dependent on the strategic direction of that Local Government.

Also there are different ways of carrying out services, some Local Governments utilise their own workforce for road construction and road maintenance other Local Governments carryout the work by contractors.

For a population of 16,000 the FTE level of 140 or 93 (when you take out the fully funded programs) seems an appropriate staffing level when compared to other Western Australian Local Governments."

Simon Stewert-Dawkins' Questions

3. In what year did you realise that Lord St between Morley Drive and Guildford Rd, (without the Lord St bridge that is the responsibility of PTA), was 100% Town of Bassendean responsibility?

Response

The attached Town of Bassendean Road Hierarchy Map clearly illustrates that Lord Street is a District Distributor Road and as such, Lord Street is under the care and control of the Town of Bassendean. The Director Operational Services commenced at the Town in July 2003 and was aware of the Road Hierarchy Plan when he commenced with the Town. For additional information, Main Roads WA has provided the definitions of the Road Hierarchy.

4. How much (approximately) has been spent by the Town on that part of Lord St under the Town's control since 2005?

Response

Capital budget expenditure from 2005 to 2018 YTD has been \$346,536 with the following breakdown of expenditure provided:

- 2007/2008 Lord Street/Railway Pde Traffic island and Intersection modifications - \$25,406;
- 2007/2008 Lord Street/Walter Rd East intersection modification work \$ 14,896;
- 2008/2009 Lord Street/Walter Rd East Traffic island line marking and traffic light phasing modifications \$122,128;
- 2015/2016 Lord Street Mill and replace asphalt \$171,861;
 and
- 2016/2017 Lord Street footpath renewal \$12,245.

It should be noted that the above figures do not include maintenance work conducted, eg, road sweeping, drainage maintenance etc.

5. Do you accept that Cash-in-lieu funds can be spent on pathways and lighting as per Section 8 in WAPC Planning Bulletin 21?

Response

Yes, where such a pathway or lighting is within a reserve for recreation. No, where the pathway or lighting is associated with a road outside a reserve for recreation.

Michael Costarella's Questions

- 6. With the redevelopment of the Bassendean Village Shopping Centre, what is the approximate value of payments received from the Hawaiian owners for:
- (A) a contribution towards public open space as per JDAP meeting of 30 August 2012, and
- (B) cash in lieu of parking not provided between the approved 450 bays and the actual 310 car bays?

Response

- Q6A No condition was imposed on this approval requiring a contribution to be made towards public open space.
- Q6B No condition was imposed on this approval requiring a cash in lieu payment to be made in relation to car parking.

Graeme Haggart's Questions

7. Would the trend in costs of the annual Australia Day event at Ashfield Reserve be upwards and by how much, say over the last 3 years?

Response

The cost of the Australia Day event in 2016 was \$105,253; in 2017 it was \$113,215; and in 2018 the final amount is still being defined, but was budgeted at \$116,000.

8. Similarly, what is the trend in sponsorship dollars received, for the same time period, in dollar terms?

Response

Lotterywest has provided a \$10,000 sponsorship for the event in each of the past three years. Other income is derived from site fees for the amusement rides and food vendors, and also from parking.

9. Proposed playground at Sandy Beach is in the floodway. If insurance coverage is obtainable, how much more in percentage terms could the insurance premiums cost?

Response

LGIS has advised the facility is insurable. The new infrastructure will be listed with all other assets and the premium determined in the usual way and increase premiums by approximately 2% or \$800 based on the new asset value.

Brian Reed's Questions

10. When was amendment 10 of Local Planning Scheme 10 gazetted?

Response

Notice of the approval of Amendment 10 to Local Planning Scheme No. 10 (LPS10) was published in the Government Gazette on Friday 23 February 2018.

11. When was amendment 10 of Local Planning Scheme 10 advertised after the gazetting?

Response

Arrangements are now being made to have notice of the approval of Amendment 10 to LPS10 to be published in a local paper in accordance with the Town's obligations.

Mr Gary Butler, 20 Haig Street, Ashfield

Mr Butler expressed support of the proposed soccer centre in Ashfield and asked how many of the Town's residents were consulted and asked their opinion. Mr Butler asked that Council reconsider their position on the project.

The Mayor commented that this project was a Liberal government commitment. The previous Council had chosen to support the project based on the feedback it had received from the community through a random survey of 500 households, however, information received from the Department of Sport and Recreation was very limited and it was difficult to make an informed decision on the project. Residents around Ashfield Reserve expressed concern about traffic, parking, lighting and losing access to the public open space. The message that Council were hearing was that the location was not necessarily the right location for the facility. The Town has since had communication from DSR and the state government are still potentially looking at the project and considering other sites, although there is no funding available at this time.

Mr Nathan Jarvis, 1 Walter Road, Bassendean

Mr Jarvis referred to the proposal to reopen Walter Road and asked if the Town has sought advice from Main Roads in regards to their plans for Lord Street as was discussed at the community meeting.

The Director Operational Services advised that the Town had preliminary discussions with Main Roads prior to the workshop and asked for their opinion on the options presented. We have not sought any clarification from Main Roads on what their intentions are for Lord Street.

The Mayor advised that the City of Swan is doing some plans for their section of Lord Street and their intention is to make it dual carriageway, however this has not yet come before Council. There has been some initial discussion with the City of Swan around what the Town of Bassendean's plans are for Lord Street.

The Director Strategic Planning commented that there is no specific vision for the transport study. The outcome will be to produce an integrated local transport plan which will look at all modes of transport and will try to ensure that they are all interconnected.

Mr Jarvis asked why the relevant crash statistics weren't provided to the community. Lord Street is a busy road and something has to be done about it.

The Mayor commented that Main Roads do not consider the crash statistics as having an impact on the various solutions proposed. Those statistics have since been made available to the community.

Mr Jarvis asked what the Town has done in terms of setting parameters and an overarching vision for the proposed Bassendean Traffic Study.

The Director Strategic Planning commented that part of the consultant's role will be to consult with Main Roads over the Lord Street design. What might the impact be if they don't go through with the proposed duplication of Lord Street. There are wider regional traffic issues and traffic passing through Bassendean is a problem.

The Mayor confirmed that the Town needs to provide the consultant with an overarching vision.

2.2 Address by Members of the Public

It should be noted that public statements are not recorded in the minutes.

3.0 ATTENDANCES, APOLOGIES AND APPLICATIONS FOR LEAVE OF ABSENCE

Present

Councillors

Cr Renee McLennan, Mayor Cr Bob Brown, Deputy Mayor Cr Kathryn Hamilton Cr Melissa Mykytiuk Cr Sarah Quinton Cr Jai Wilson

Apologies

Cr John Gangell

Officers

Mr Bob Jarvis, Chief Executive Officer
Mr Michael Costarella, Director Corporate Services
Mr Graeme Haggart, Director Community Development
Mr Simon Stewert-Dawkins, Director Operational Services
Mr Anthony Dowling, Director Strategic Planning
Mr Brian Reed, Manager Development Services
Mrs Amy Holmes, Minute Secretary

Public

Approximately 20 members of the public were in attendance.

Press

One member of the press was in attendance.

3.1 <u>Leave of Absence</u>

COUNCIL RESOLUTION - ITEM 3.0(a)

OCM - 1/02/18

MOVED Cr Brown, Seconded Cr Quinton, that Cr Gangell be granted a retrospective leave of absence for 20-28 February 2018.

CARRIED UNANIMOUSLY 6/0

COUNCIL RESOLUTION - ITEM 3.0(b)

OCM - 2/02/18

MOVED Cr Mykytiuk, Seconded Cr Wilson, that Cr Hamilton be granted a leave of absence for 14-18 March 2018.

CARRIED UNANIMOUSLY 6/0

4.0 DEPUTATIONS

Mr Tony Chapman of Chapman & Associates addressed Council on Item 13.1.

5.0 CONFIRMATION OF MINUTES

5.1 Ordinary Council Meeting held on 30 January 2018

<u>COUNCIL</u> RESOLUTION/OFFICER RECOMMENDATION — ITEM 5.1(a)

OCM - 3/02/18

MOVED Cr Hamilton, Seconded Cr Quinton, that the minutes of the Ordinary Council Meeting held on 30 January 2018, be received, with the following amendments:

Item 11.4 – Cr Wilson's name was recorded twice as voting in favour of the motion. Also, Cr Quinton's name should be recorded as voting in favour of the motion.

Item 13.2 - Stated the CEO's contract as expiring on 19 January 2019, it should read 15 January.

CARRIED UNANIMOUSLY 6/0

<u>COUNCIL RESOLUTION/OFFICER RECOMMENDATION - ITEM 5.1(b)</u>

OCM - 4/02/18

MOVED Cr Wilson, Seconded Cr Quinton, that the minutes of the Ordinary Council Meeting held on 30 January 2018, as amended, be confirmed as a true record.

CARRIED UNANIMOUSLY 6/0

6.0 ANNOUNCEMENT BY THE PRESIDING PERSON WITHOUT DISCUSSION

Nil

7.0 PETITIONS

Nil

8.0 DECLARATIONS OF INTEREST

- 8.1 Mr Bob Jarvis, Chief Executive Officer, declared a Financial Interest for Item 10.13 as he is the subject of the report.
- 8.2 Cr Wilson declared an Impartiality Interest for Item 10.11 as he is a frequent user of the Bassendean Bowling Club.

9.0 BUSINESS DEFERRED FROM PREVIOUS MEETING

Nil

10.0 REPORTS

10.1 Adoption of Recommendations En Bloc

It was agreed that items 10.2, 10.3, 10.5, 10.6, 10.8, 10.10 & 10.11 be removed from the en-bloc table and considered separately.

<u>COUNCIL RESOLUTION/OFFICER RECOMMENDATION – ITEM 10.1</u>

OCM - 5/02/18

MOVED Cr Mykytiuk, Seconded Cr Hamilton, that Council adopts en bloc the following Officer recommendations contained in the Ordinary Council Meeting Agenda of 27 February 2018:

Item	Report
10.4	Non-Compliant Verge Treatment at 115A Anzac Terrace, Bassendean
10.9	Draft State Planning Policy (SPP) 4.1 – Industrial Interface
10.14	Design Bassendean Committee Meeting held on 7 February 2018
10.15	People Services Committee (PSC)Meeting held on 13 February 2018
10.16	Audit & Governance Committee Meeting held on 14 February 2018
10.17	Determinations Made by the Principal Building Surveyor
10.18	Determinations Made by Development Services
10.19	Use of the Common Seal
10.20	Calendar for March 2018
10.21	Implementation of Council Resolutions
10.22	Accounts for Payment – January 2018
10.23	Financial Statements – January 2018

CARRIED UNANIMOUSLY 6/0

Council was then requested to consider the balance of the Officer recommendations independently.

Item	Report
10.2	Street Lighting Audit – Within 200m Radius of Success Hill Train Station
10.3	Waste Collection Option Survey (Three Bin System)
10.5	Success Hill Ingress and Egress – Community Feedback
10.6	Railway Parade Proposed Principal Shared Path –Community Feedback
10.7	1 Surrey Street, Bassendean – Expenditure
10.8	Unauthorised Reroofing, stormwater management and external building works to a property listed on the State Register of Heritage Places at 1 River Street, Bassendean
10.10	Crèche Services for Meetings
10.11	Bassendean Bowling Club Lease Agreement Renewal
10.12	Appointment of a Member to the Access and Inclusion Committee 2017-19 Term
10.13	Mayor's Report: Chief Executive Officer Recruitment Process
11.1	Notice of Motion – Cr Hamilton: Reward and Penalty: Vandalism of trees on public property
13.1	Request to Purchase Lot 5 (No. 246) Morley Drive East, Eden Hill
13.2	Appointment of Members to Economic Development Committee – 2017 to 2019
13.3	Sports Achievement Award

10.2 <u>Street Lighting Audit – Within 200m Radius of Success Hill</u> <u>Train Station (Ref: ROAD/STMNGT/6 - Ken Cardy, Manager</u> Asset Services)

<u>APPLICATION</u>

The purpose of this report was to provide Council, as per (OCM-24/11/16), with the footpath lighting report for footpaths within a 200 metres radius of the Success Hill Railway Station.

OFFICER RECOMMENDATION — ITEM 10.2

That:

- Council receives the Consulting Engineer's Street/Road Lighting Report and the preliminary information received from Western Power in regards to the proposed new lightemitting diode (LED) replacement program;
- 2. Lists \$132,000 in the draft 2018-19 Capital budget to upgrade the current street lights to P3 within a 200 metre radius of the train stations, in line with the consultant's recommendation:
- Officers obtain a quote from Western Power for the installation of an additional street light pole in accordance with the consultant's report; and
- 4. After the light-emitting diode (LED) lighting is installed, that a lighting assessment in Anzac Terrace, Railway Parade, Lamb Street, Thompson Road and Nurstead Avenue be undertaken, and be compared to the AS/NZS 1158 Road Lighting requirements, and provide a further report to Council for consideration.

Cr Quinton moved an Alternative Motion.

COUNCIL RESOLUTION - ITEM 10.2

OCM - 6/02/18

MOVED Cr Quinton, Seconded Cr McLennan/Cr Wilson, that Council:

1. Revokes Council Resolution OCM-24/11/16 which reads:

"That the Town of Bassendean allocates funds in the budget review to upgrade the footpath lighting within a 200 metre radius of Success Hill Railway Station to the minimum Main Roads WA Lighting Design Guidelines of no less than 5 lux and that this be in warm white light, not interfere with the structural integrity of the significant Morton Bay fig tree in Thompson Rd and include pedestrian lighting through Kelly Park".

- 2. Notes the consulting engineer's street/road lighting report and the preliminary information received from Western Power in regards to the proposed new light-emitting diode (LED) replacement program;
- 3. Waits until Western Power completes its proposed new light-emitting diode (LED) replacement program expected in July 2018 and presents its findings to the Town Assets committee for further investigation; and
- Requests officers obtain a quote from Western Power for the installation of an additional street light pole on Thompson Road in accordance with the consultant's report.

CARRIED UNANIMOUSLY 6/0

The alternative motion was supported as Main Roads advised today that they do not have a lighting guideline, and also based on advice received from staff at the briefing session that 5 lux would be too bright for that type of street.

10.3 <u>Waste Collection Option Survey (Three Bin System) (Ref: WSTMNGT/TENDNG/10); Ken Cardy, Manager Asset Services)</u>

APPLICATION

The purpose of this report was to present Council with the results of the December 2017 - Waste Collection Option Survey (three Bin System).

OFFICER RECOMMENDATION — ITEM 10.3

That Council:

- 1. Receives the Survey Data Report on the implementation of a 3-bin waste collection system;
- Notes that Officers have submitted a funding application to the Waste Authority - Community and Industry Engagement, for the placement of a UV rated sticker, attached to recycling bin lids, in order to educate residents to recycle correctly;
- Considers listing an amount of \$38,000 in the 2018/19 Capital Budget, for the placement of a UV rated sticker, attached to recycling bin lids;

- 4. Notes that Officers are preparing a funding submission to the Government of Western Australia's Waste Authority, for funding to implement a "Better Practice Kerbside Collection Service" (3 bin system), that will support higher recovery and the achievement of the State Government's 2020 municipal solid waste targets; and
- 5. Considers listing an preliminary estimate of \$1,200,000 within the 2018/19 and 2019/20 Capital Budgets, for the introduction of the 3 bin system within the Town of Bassendean; and
- 6. Notes a further report will be presented to Council in May 2018 relating to the proposed initiatives.

LAPSED FOR WANT OF A MOVER

Cr Hamilton moved an Alternative Motion.

COUNCIL RESOLUTION - ITEM 10.3

OCM - 7/02/18

MOVED Cr Hamilton, Seconded Cr Mykytiuk, that Council:

- 1. Receives the Survey Data Report on the implementation of a 3-bin waste collection system;
- 2. Notes that Officers have submitted a funding application to the Waste Authority Community and Industry Engagement, for the placement of a UV rated sticker, attached to recycling bin lids, in order to educate residents to recycle correctly;
- Notes that Officers are preparing a funding submission to the Government of Western Australia's Waste Authority, for funding to implement a "Better Practice Kerbside Collection Service" (3 bin system), that will support higher recovery and the achievement of the State Government's 2020 municipal solid waste targets;
- 4. Requests staff to apply for the highest level of funding by stipulating that a Preference 1 service will be offered as the standard to all households, which includes a "Opt Out" option for the smaller general waste service and differential pricing for the general waste service.
- 5. Requests staff prepare draft project timelines that include a period of public education about the three bin system followed by implementation of the project, and that this Draft Project Timeline (that will assist in informing the budgetary requirements of the project) be presented to council via the Council Bulletin, in March 2018;

6. Notes a further report will be presented to Council in May 2018 relating to the proposed initiatives.

CARRIED UNANIMOUSLY 6/0

The officer recommendation was not supported as the implementation time-line and strategy will influence the budget allocation required for this project. Additional information and refinement of both the timeline and strategy is needed before budget allocation can be estimated. The Waste Authority has advised that the grant submission can be made and further details refined at a later stage.

10.4 Non-Compliant Verge Treatment at 115A Anzac Terrace, Bassendean (Ref: PARE/MAINT/1 – Andreea Balica, Engineering Technical Assistant/Compliance Officer)

APPLICATION

The purpose of this report was to bring to Council's attention the non-compliant verge treatment that was installed on the verge adjacent to 115A Anzac Terrace, Bassendean.

COUNCIL RESOLUTION/OFFICER RECOMMENDATION – ITEM 10.4

OCM - 8/02/18

MOVED Cr Mykytiuk, Seconded Cr Hamilton, that Council advises the owner of 115A Anzac Terrace, Bassendean, that her request for an exemption from the Verge Treatment Policy is declined, and that the owner be required to comply with the Verge Treatment Policy.

CARRIED UNANIMOUSLY BY EN BLOC RESOLUTION - OCM-5/02/18 6/0

10.5 <u>Success Hill Ingress and Egress - Community Feedback</u> (Ref: TRAF/PLANNG/3 ROAD/DESCONT/5 - Trent Macpherson, Engineering Technical Coordinator)

APPLICATION

The purpose of this report was to provide Council with the Success Hill entry and egress community survey feedback results, as resolved by Council at the October 2017 Ordinary Council Meeting.

<u>OFFICER RECOMMENDATION — ITEM 10.5</u>

That Council:

 Acknowledges the results from the survey and preferred treatments at the Walter Road East/Lord Street intersection and Success Road/Lord Street intersection;

- Requests Main Roads WA to review the traffic light phasing to improve traffic flow between Walter Road East/Lord Street and the Guildford Road/Lord Street intersections in order to provide gaps in traffic flow to permit vehicles to gain entry to and exit from Success Road;
- 3. Forwards the feedback and surveys received from the community workshop to the consultant appointed to undertake the Bassendean Transport Study; and
- 4. Notes that the recommendations from the Bassendean Transport Study will be presented to Council for consideration.

Cr McLennan moved an Alternative Motion.

COUNCIL RESOLUTION - ITEM 10.5

OCM - 9/02/18

MOVED Cr McLennan, Seconded Cr Quinton, that Council:

- 1. Acknowledges the results from the survey and preferred treatments at the Walter Road East/Lord Street intersection and Success Road/Lord Street intersection;
- Requests Main Roads WA to review the traffic light phasing to improve traffic flow between Walter Road East/Lord Street and the Guildford Road/Lord Street intersections in order to provide gaps in traffic flow to permit vehicles to gain entry to and exit from Success Road:
- 3. Requests MRWA approve a "Keep Clear" pavement marking at the junction of Success Road & Lord Street:
- 4. Forwards the feedback and surveys received from the community workshop to the consultant appointed to undertake the Bassendean Transport Study;
- 5. Notes that the recommendations from the Bassendean Transport Study will be presented to Council for consideration; and
- Requests survey respondents and workshop attendees be contacted to communicate the summary of the survey results and Council's decision on this matter.

CARRIED UNANIMOUSLY 6/0

The officer recommendation was not supported as potential to intersections that aim to ingress/egress to the Success Hill precinct would be costly and should be considered in the context of the overall traffic/transport plan for the area. However, residents' concerns around difficulties at the single point of exit warrant investigating more immediate solutions such as optimising traffic light timing and road markings. The effectiveness of these solutions should be determined prior to considering any more significant Council is also committed to changes. improving communication with residents and ratepayers and therefore seeks to provide feedback on Council's decision following the recent consultation.

10.6 Railway Parade Proposed Principal Shared Path - Community Feedback (Ref: TRAF/PLANNG/3 ROAD/DESCONT/5 - Trent Macpherson, Engineering Technical Coordinator)

APPLICATION

The purpose of this report was to provide Council with the community feedback on the proposed Principal Shared Path on Railway Parade, as resolved by Council at the November 2017 Ordinary Council Meeting.

OFFICER RECOMMENDATION — ITEM 10.6

That Council

- 1. Receives the community feedback regarding the proposed Principal Shared Path in Railway Parade, Bassendean;
- Acknowledges the Department of Transport's responses provided at the Councillors' Workshop held on the 13 February 2018, including the new concept design that mitigates the loss of vegetation;
- Approves in principle the revised concept plan 245215-54-SKE-001 Rev A for the design and construction of the Railway Parade Principal Shared Path; and
- 4. Requests that the Department of Transport implement the "Green Route" pilot project to support activation of the proposed Railway Parade Principal Shared Path.

Cr McLennan moved an Alternative Motion.

COUNCIL RESOLUTION - ITEM 10.6

OCM - 10/02/18 MOVED Cr McLennan, Seconded Cr Mykytiuk, that Council:

- 1. Receives the community feedback regarding the proposed Principal Shared Path in Railway Parade, Bassendean;
- Acknowledges the Department of Transport's responses provided at the Councillors' Workshop held on the 13 February 2018, including the new concept design that mitigates the loss of vegetation;
- 3. Approves in principle the revised concept plan 245215-54-SKE- 001 Rev A for the design and construction of the Railway Parade Principal Shared Path subject to:
 - (i) any vegetation requiring removal being replaced 3:1 along the Principal Share Path through the Town of Bassendean as per the previous offer; and
 - (ii) the Department of Transport implementing the "Green Route" pilot project to support activation of the proposed Railway Parade Principal Shared Path;
- 4. Liaises with the Department of Transport around community engagement with the "Green Route" pilot project;
- Requests survey respondents and workshop attendees be contacted to communicate the summary of the survey results and Council's decision on this matter.

CARRIED UNANIMOUSLY 6/0

The officer recommendation was not supported as community feedback clearly communicated concern around the loss of vegetation associated with the PSP construction. Discussions with the Department of Transport confirmed a willingness to replace any trees/vegetation needing to be removed 3:1; indicated the intention to use the site as a pilot for a Green Route; and support for assisting with community engagement around this. Furthermore, Council is also committed to improving communication with residents and ratepayers and therefore seeks to provide feedback on Council's decision following the recent consultation.

10.7 <u>1 Surrey Street, Bassendean – Expenditure (Ref: COMDEV/TENDNG/10 - Director Operational Services, Simon Stewert-Dawkins)</u>

APPLICATION

The purpose of this report was to confirm that on Wednesday 31 January 2018, a Councillor workshop was held in accordance with OCM – 12/12/17.

In order to progress any proposals, the Town requires Council authority to expend funds from the 2017/18 allocated budget.

OFFICER RECOMMENDATION - ITEM 10.7

That Council amends the 2017/18 Budget allocated for account 151359: Pensioner Guard Cottage – Architect General for the purpose of engaging a suitable contractor to explore the SIA Architect Option 1 or Option 2c designs.

Cr McLennan moved an Alternative Motion.

COUNCIL RESOLUTION - ITEM 10.7

OCM - 11/02/18

MOVED Cr McLennan Seconded Cr Quinton, that Council amends the 2017/18 Budget allocated for account 151359: Pensioner Guard Cottage – Architect General for the purpose of engaging a suitable contractor to explore the SIA Architect Option 2c design with a view to repurposing the homestead and extension for use as a Family & Children's Services Facility.

CARRIED BY AN ABSOLUTE MAJORITY 6/0

Option 1 was removed from the Officer recommendation as, following a recent Councillor workshop on this topic, it was evident that there is no support for pursuing this option by Council. However, significant funds have been invested in preparing plans for the homestead and Council would like to be in a position to accept the Lotterywest grant for this project. Therefore, Council would like to explore the potential of using the Option 2C design to house the Family & Children's Services Facilities which has been highlighted as a priority for the Bassendean community through the recent community strategic planning process.

10.8 <u>Unauthorised Reroofing, stormwater management and external building works to a property listed on the State Register of Heritage Places at 1 River Street, Bassendean (Ref: DABC/BDVAPPS/2011-224 Timothy Roberts, Planning Officer)</u>

APPLICATION

The purpose of this report was to seek Council's authorisation to commence prosecution proceedings in the event that unauthorised reroofing, stormwater maintenance and external building works at 1 River Street, Bassendean, are not modified in line with the recommendations of the State Heritage Office, within 60 days from the date of any development approval.

OFFICER RECOMMENDATION — ITEM 10.8

That:

- Council authorises the Chief Executive Officer to initiate legal action if a competent application for development approval at No. 1 River Street, Bassendean, is not lodged within 28 days, being 27 March 2018, with the development application to demonstrate compliance with the following:
 - (a) The unauthorised replacement roof sheeting is to be removed and replaced with short sheet galvanised iron roof sheeting to match the original;
 - (b) A gutter is to be provided for the whole length of roof in either an ogee (preferable) or Stramit S profile to match the existing;
 - (c) All unauthorised external PVC pipes are to be removed and replaced with galvanised iron pipes. These are to be located discreetly, consistent with their original location and with a profile and material to match the originals. Materials should be compatible with existing roof materials to avoid galvanic corrosion; and
- In the event that a competent development application is received and approved by the Town and required works are not substantially commenced within 60 days of the date of that approval, Council authorises the Chief Executive Officer to initiate legal action.

Cr McLennan moved an Alternative Motion.

COUNCIL RESOLUTION – ITEM 10.8

OCM - 12/02/18 MOVED Cr McLennan, Seconded Cr Wilson, that Council:

- Defer this item until the outcome of the landowners' application for a heritage grant under the Heritage Council's 2018-2019 Heritage Grants Program is known, following which a further officer report be referred back to Council for consideration; and
- 2. Offers the landowners of 1 River Street, Bassendean assistance from Town staff in preparing their application for the Heritage Council's 2018-2019 Heritage Grants Program.

CARRIED UNANIMOUSLY 6/0

The officer recommendation was not supported as the landowners of 1 River Street, Bassendean, have indicated that they do not have the financial capacity to fund the required modifications to the dwelling located at 1 River Street, Bassendean, to bring the unauthorised works into line with the recommendations of the State Heritage Office.

The Heritage Council's Heritage Grants Program assists private owners of State Registered places to undertake urgent conservation works, and allows for grants of up to \$100,000 through an annual competitive application process. Owners are required to contribute at least 50% of the value of the total project.

The landowners of 1 River Street, Bassendean have indicated that they are unaware of the processes to obtain approvals for 'development' associated with a State Registered place. In the past, development has occurred on site without the requisite Town of Bassendean approvals and without the basic understanding and knowledge of heritage conservation and sympathetic building materials.

The Heritage Grants Program requires a suitably qualified and experienced heritage professional to supervise and guide any project that incorporates work to buildings that is a recipient of a heritage grant.

The Town of Bassendean strongly encourages the landowners to apply for the Heritage Council's 2018-2019 Heritage Grants Program as Council would like to give the property owners of 1 River Street, Bassendean the opportunity to bring the unauthorised works in line with the recommendations of the State Heritage Office without the need to resort to formal prosecution proceedings.

The grant process would also allow works to be undertaken to the timber framed balcony and verandah structure which also appears to be in urgent need of repair and restoration. Advice from the property owner was that the grants officer at the State Heritage Office had recommended that works associated with roofing, stormwater management, external building works and balcony/verandah repair all be combined into a single grant application.

The Local Government values the contribution that private owners make to conserving heritage places and is committed to providing advice and support to promote the long-term viability of the Town's heritage.

10.9 <u>Draft State Planning Policy (SPP) 4.1 – Industrial Interface (Ref: GOVR/STLIAS/5 – Anthony Dowling, Director Strategic Planning)</u>

APPLICATION

The Western Australian Planning Commission (WAPC) recently released for public consideration and comment draft *State Planning Policy 4.1 – Industrial Interface*.

The draft Policy is intended to replace existing State Planning Policy (SPP) 4.1 – State Industrial Buffer.

Submissions on the proposed new policy are open until 5.00pm Wednesday 21 February 2018. This date precedes the February 2018 meeting date, however, an extension of time to lodge a submission from the Town has been granted by the Department of Planning, Lands and Heritage (DPLH) until at least Thursday 1 March 2018, in order for Council to consider and determine at the February 2018 Ordinary Meeting whether it wishes to make a submission on the draft policy.

<u>COUNCIL RESOLUTION/OFFICER RECOMMENDATION —</u> <u>ITEM 10.9</u>

OCM – 13/02/18 MOVED Cr Mykytiuk, Seconded Cr Hamilton, that in response to the invitation from the Western Australian Planning Commission (WAPC) to consider and comment upon its draft State Planning Policy (SPP) 4.1 – Industrial Interface, Council advise the WAPC as follows:

- 1. The draft SPP as presented is generally supported; and
- 2. That the WAPC consider developing a similar State Planning Policy that addresses locational and buffer requirements for major sports venue and stadia, given that these types of uses can also generate adverse off-site impacts, particularly if they are proposed to be located within proximity of existing sensitive land uses.

<u>CARRIED UNANIMOUSLY BY EN BLOC RESOLUTION – OCM-5/02/18 6/0</u>

10.10 <u>Crèche Services for Meetings (Ref: GOVN/CCLMEET/1 -</u> Graeme Haggart, Director Community Development)

APPLICATION

Council was requested to receive an officer report on the provision of crèche service for meetings of Council and other meetings open to community participation.

OFFICER RECOMMENDATION — ITEM 10.10

That Council:

- 1. Notes the information on cost and logistics of providing crèche services for Council's meetings and meetings involving the public;
- Provides sessional care at Wind in the Willows for enrolled children during normal working hours as available and establishes a baby sitter register to assist parents to provide childcare in order they can participate in Council decision making processes on Council Committees;
- 3. Agrees to trial the reimbursement of the cost of the childcare for parents who are participating on Council Committees up to a maximum of \$2,500 from Account 391361, until 30 June 2018, whichever is the sooner; and
- 4. Considers allocating funds for the purpose in the 2018/19 draft budget based on the trial period outcome.

Cr Wilson moved an Alternative Motion.

COUNCIL RESOLUTION – ITEM 10.10

OCM - 14/02/18 MOVED Cr Wilson, Seconded Cr Quinton, that:

- 1. Council notes the information on options and associated costs in providing on-request crèche services at Town meetings, such as Council, committee and general meetings, that are open to community participation;
- Council agrees to a trial of providing crèche services provided by WITW staff at the venue of Town meetings that are open to community participation, provided that at least three business days notice is given by a parent seeking access to a crèche service;
- 3. This crèche trial be allocated \$2,150 or last until 30 June 2018, whichever is sooner;
- 4. The People Services Committee be tasked with conducting an assessment of the uptake, delivery, and effectiveness of the trial, and make recommendations to Council in relation to the 2018/19 draft budget for the provision of crèche, or other forms of child care services, that will remove barriers for community members who are caring for children from participating in Town meetings;
- 5. During the trial period, all meeting notices/agendas and Town communications about Town meetings open to community participation alert the reader to the availability of on-request free crèche services, where at least three business days' notice has been given, including the contact details of how community members can make this request; and
- 6. The existence of this new trial service and how it is accessed, be communicated in the next edition of the Bassendean Briefings, the Town's webpage, and in any Town communications about Town meetings that are open to community participation.

CARRIED BY AN ABSOLUTE MAJORITY 6/0

The Officer recommendation was not supported as Council felt it did not address the issues detailed in Council resolution OCM-37/11/17.

10.11 Bassendean Bowling Club Lease Agreement Renewal (Ref: LEGL/AGMT/9 - Tim Dayman, Recreation Development Officer)

PURPOSE

The purpose of this report was for Council to consider the renewal of the lease agreement with the Bassendean Bowling Club.

OFFICER RECOMMENDATION – ITEM 10.11

That Council instructs its solicitors to draft a new lease agreement for the use of the Bowling Club facilities at 10 Whitfield Street, Bassendean, by the Bassendean Bowling Club Inc, that includes a 5-year term with a 5-year option, commencing with the 2018 season.

Cr Hamilton moved an Alternative Motion.

COUNCIL RESOLUTION - ITEM 10.11

OCM - 15/02/18

MOVED Cr Hamilton, Seconded Cr Mykytiuk, that this matter be deferred for consideration at the next Audit and Governance Committee meeting.

CARRIED UNANIMOUSLY 6/0

The officer recommendation was not supported as Council expressed a wish for the lease to be considered by the Audit & Governance Committee before being submitted to Council for consideration.

10.12 Appointment of a Member to the Access and Inclusion Committee 2017-19 Term (Ref: GOVN/CCLMEET - Graeme Haggart, Director Community Development)

APPLICATION

Council was requested to consider nominating a replacement member to the Access and Inclusion Committee as Cr Quinton tendered her resignation in writing to the CEO on 22 February 2018.

COUNCIL RESOLUTION/OFFICER RECOMMENDATION -**ITEM 10.12**

OCM - 16/02/18 MOVED Cr McLennan, Seconded Cr Quinton, that Council appoints Cr Hamilton to the Access and Inclusion Committee for a two year period expiring on the next ordinary Local Government Election Day.

CARRIED BY AN ABSOLUTE MAJORITY 6/0

10.13 <u>Mayor's Report: Chief Executive Officer Recruitment</u> Process (Ref: HR/PER-FIL/2018 – Cr McLennan, Mayor)

The CEO declared a financial interest and left the Chamber, the time being 8.06pm.

In accordance with Clause 5 of the CEO's contract of employment, the Mayor initiated discussions with the Chief Executive Officer on the 3rd of January 2018. As a result of these discussions, a report was presented to the January 2018 Ordinary Meeting of Council to formally inform Council of the CEO's intention not to seek employment with the Town of Bassendean beyond 15 January 2019 when the current contract expires.

COUNCIL RESOLUTION - ITEM 10.13

OCM – 17/02/18 MOVED Cr Wilson, Seconded Cr McLennan, that this item be considered behind closed doors under Item 13.0 Confidential Business.

CARRIED UNANIMOUSLY 6/0

The CEO returned to the Chamber, the time being 8.09pm.

10.14 <u>Design Bassendean Committee Meeting held on 7 February</u> 2018 (Ref: GOVN/CCL/MEET/39 – Anthony Dowling, Director Strategic Planning)

APPLICATION

Council was requested to receive this report on the inaugural Design Bassendean Committee meeting held on 7 February 2018.

COUNCIL RESOLUTION/OFFICER RECOMMENDATION – ITEM 10.14

OCM – 18/02/18 MOVED Cr Mykytiuk, Seconded Cr Hamilton, that the report on the inaugural meeting of the Design Bassendean Committee

held on 7 February 2018, be received.

<u>CARRIED UNANIMOUSLY BY EN BLOC RESOLUTION - OCM-5/02/18 6/0</u>

10.15 <u>People Services Committee (PSC)Meeting held on 13</u> <u>February 2018 (Ref: GOVN/CCL/MEET/36 – Graeme</u> Haggart, Director Community Development)

APPLICATION

Council was requested to receive the report on a meeting of the People Services Committee held on 13 February 2018.

<u>COUNCIL RESOLUTION/OFFICER RECOMMENDATION – ITEM 10.15</u>

OCM - 19/02/18

MOVED Cr Mykytiuk, Seconded Cr Hamilton, that the report on a meeting of the People Services Committee held on 13 February 2018, be received.

CARRIED UNANIMOUSLY BY EN BLOC RESOLUTION - OCM-5/02/18 6/0

10.16 <u>Audit & Governance Committee Meeting held on 14</u> <u>February 2018 (Ref: GOVNCCL/MEET/3 – Ken Lapham, Manager Corporate Services)</u>

APPLICATION

The purpose of this report was for Council to receive the report on a meeting of the Audit & Governance Committee held on 14 February 2018, and adopt the recommendations from the Committee.

<u>COUNCIL RESOLUTION/COMMITTEE RECOMMENDATION</u> – ITEM 10.16

OCM - 20/02/18 MOVED Cr Mykytiuk, Seconded Cr Hamilton, that:

- The Audit & Governance Committee's Instrument of Appointment & Delegation be reviewed by the Committee and presented to Council for consideration;
- 2. The Audit & Governance Committee hold an additional meeting on Wednesday 14 March 2018; and
- Council receives the report on the Audit and Governance Committee meeting held on 14 February 2018;
 CARRIED UNANIMOUSLY BY EN BLOC RESOLUTION – OCM-5/02/18 6/0

10.17 <u>Determinations Made by the Principal Building Surveyor</u>

Ref: LUAP/PROCED/1 – Kallan Short, Principal Building
Surveyor)

<u>COUNCIL RESOLUTION/OFFICER RECOMMENDATION —</u> ITEM 10.17

OCM – 21/02/18 MOVED Cr Mykytiuk, Seconded Cr Hamilton, that Council notes the decisions made under delegated authority by the Principal Building Surveyor.

CARRIED UNANIMOUSLY BY EN BLOC RESOLUTION – OCM-5/02/18 6/0

10.18 <u>Determinations Made by Development Services (Ref: LUAP/PROCED/1 – Christian Buttle, Senior Planning Officer)</u>

<u>COUNCIL RESOLUTION/OFFICER RECOMMENDATION – ITEM 10.18</u>

OCM – 22/02/18 MOVED Cr Mykytiuk, Seconded Cr Hamilton, that Council notes the decisions made under delegated authority by the Manager Development Services.

CARRIED UNANIMOUSLY BY EN BLOC RESOLUTION – OCM-5/02/18 6/0

10.19 <u>Use of the Common Seal (Ref: INFM/INTPROP/1 – Sue</u> Perkins – Executive Assistant)

<u>COUNCIL RESOLUTION/OFFICER RECOMMENDATION – ITEM 10.19</u>

OCM – 23/02/18 MOVED Cr Mykytiuk, Seconded Cr Hamilton, that Council notes the affixing of the Common Seal to the document listed in the Ordinary Council Meeting Agenda of 27 February 2018.

CARRIED UNANIMOUSLY BY EN BLOC RESOLUTION – OCM-5/02/18 6/0

10.20 <u>Calendar for March 2018 (Ref: Sue Perkins, Executive</u> Assistant)

<u>COUNCIL RESOLUTION/OFFICER RECOMMENDATION - ITEM 10.20</u>

OCM – 24/02/18 MOVED Cr Mykytiuk, Seconded Cr Hamilton, that the Calendar for March 2018 be adopted.

CARRIED UNANIMOUSLY BY EN BLOC RESOLUTION – OCM-5/02/18 6/0

10.21 **Implementation** Council Resolutions of (Ref: **GOVN/CCLMEET/1 – Sue Perkins)**

COUNCIL RESOLUTION/OFFICER RECOMMENDATION -ITEM 10.21

OCM - 25/02/18

MOVED Cr Mykytiuk, Seconded Cr Hamilton, that the outstanding Council resolutions detailed in the table listed in the Ordinary Council Meeting Agenda of 27 February 2018, be deleted from the Implementation of Council Resolutions list. CARRIED UNANIMOUSLY BY EN BLOC RESOLUTION -OCM-5/02/18 6/0

10.22 Accounts for Payment - January 2018 FINM/CREDTS/4 Ken Lapham, Manager Corporate Services)

APPLICATION

The purpose of this report was for Council to receive the Accounts for Payment in accordance with Regulation 13 (3) of the Local Government (Financial Management) Regulations 1996.

COUNCIL RESOLUTION/OFFICER RECOMMENDATION -ITEM 10.22

OCM - 26/02/18

MOVED Cr Mykytiuk, Seconded Cr Hamilton, that Council receives the List of Accounts paid for January 2018, as attached to the Ordinary Council Agenda of 27 February 2018. CARRIED UNANIMOUSLY BY EN BLOC RESOLUTION -OCM-5/02/18 6/0

Financial Statements - January 2018 (Ref: FINM/AUD/1 -10.23 Ken Lapham, Manager Corporate Services)

<u>APPLICATION</u>

The Local Government Financial Management Regulations, Clause 34(1) requires that a monthly financial report be presented to Council. A Local Government is to prepare each month a statement of financial activity that clearly shows a comparison of the budget estimates with the actual revenue and expenditure figures for the year to date.

.....

<u>COUNCIL RESOLUTION/OFFICER RECOMMENDATION - ITEM 10.23</u>

OCM - 27/02/18

MOVED Cr Mykytiuk, Seconded Cr Hamilton, that the Financial Reports for the period ended 31 January 2018, as attached to the Ordinary Council Agenda of 27 February 2018, be received. CARRIED UNANIMOUSLY BY EN BLOC RESOLUTION – OCM-5/02/18 6/0

11.0 MOTIONS OF WHICH PREVIOUS NOTICE HAS BEEN GIVEN

11.1 <u>Notice of Motion – Cr Hamilton: Reward and Penalty:</u>
Vandalism of trees on public property

COUNCIL RESOLUTION - ITEM 11.1

OCM - 28/02/18

MOVED Cr Hamilton, Seconded Cr Mykytiuk, that Council requests staff prepare a Tree Vandalism Policy for presentation at the next OCM that includes the following:

- Rewards for information leading to the conviction of any person responsible for the vandalism of trees on public property;
- 2. Financial penalty applicable to any person found to have caused vandalism to trees on public property. Said penalty should adequately cover the costs associated with Arborist Reports, Remedial Treatments, Reward, Staff time, Vandalism shaming signs, Tree Loppers, Traffic Management, New Tree Planting and the like;
- Long term prominent placement of large Tree Vandalism shaming signs at the sites of trees that have suffered damage;
- 4. Prominent display of the "Reward leading to conviction" dollar amount on Tree Vandalism Signs;
- A two for one replacement tree planting program to be implemented at sites where vandalised trees do not recover;
- 6. Public education program re the value of retaining trees and the implications of diminishing tree canopy; and
- 7. Education for both public and staff in remedial actions that may be swiftly applied to assist in the recovery of vandalised trees."

CARRIED UNANIMOUSLY 6/0

12.0 ANNOUNCEMENTS OF NOTICES OF MOTION FOR THE NEXT MEETING

Nil

13.0 CONFIDENTIAL BUSINESS

COUNCIL RESOLUTION - ITEM 13.0(a)

OCM - 29/02/18

MOVED Cr Brown, Seconded Cr Hamilton, that the meeting go behind closed doors in accordance with Section 5.23 of the Local Government Act 1995, the time being 8.10pm.

CARRIED UNANIMOUSLY 6/0

All members of the public vacated the Chamber, the time being 8.10pm.

13.1 Request to Purchase Lot 5 (No. 246) Morley Drive East, Eden Hill (Ref: A3693, Christian Buttle, Acting Manager, Development Services)

This report was considered with members of the public excluded from the Chamber under Clause 5.23 of the Local Government Act 1995 as the Officer report discusses matters that relate to Clause 5.23.

<u>OFFICER RECOMMENDATION — ITEM 13.1</u>

That:

- 1. In response to the offer from the owners of Lot 4 (No. 248) Morley Drive East, Eden Hill to purchase the adjoining Town of Bassendean owned Lot 5 (No. 246) Morley Drive East, Eden Hill, and the subsequent correspondence from Chapman & Associates dated 19 January 2018, Council thanks the adjoining owners for their interest in the purchase and advise that:
 - (i) Council acknowledges the valuation dated 9 May 2017 as the agreed basis for the disposal of this land by private treaty pursuant to provisions contained within section 3.58 of the Local Government Act, and acknowledges that it may be necessary to have this valuation updated, having regard to the timing of any future sale;
 - (ii) Council advises the owners of Lot 4 that for the Town to sell Lot 5 by private treaty, community benefit will need to be demonstrated to the satisfaction of Council, including:

- (a) Arrangements to ensure that demolition of all existing building structures on the land occurs within a specified timeframe;
- (b) Remediation of site contamination as/if required;
- (c) Arrangements for comprehensive site planning and redevelopment of the land (including detail of staging and timing); and
- (d) Agreed timeframes associated with all actions identified above that can be legally enforced by the Town.
- (iii) Council reaffirms that prior to any further consideration of this matter, that the applicant is required to prepare concept plans for the redevelopment of the land, including staging and timing for the whole development for the approval of Council;
- (iv) Subject to a further report being brought back to Council for endorsement, Council reaffirms its commitment to reduce any future purchase price for Lot 5 by an amount equivalent to carrying out the reporting on site contamination and associated required remediation of this land;
- (v) The applicant be advised that in order to sell the land by private treaty, that procedures are to be followed under the Local Government Act 1995, before a contract to enter into sale can be made, including:
 - (a) Advertising the proposal for public comment; and
 - (b) Giving consideration to comments received during the advertising period.

Specific detail of any subsequent contract to be entered into would also need to be reviewed and endorsed by Council.

2. In the event that actions associated with the preparation of required concept planning for the ultimate redevelopment of Lots 4 and 5 (Nos. 246 and 248) Morley Drive East, Eden Hill, including staging of the whole development, does not progress to a point where it is possible for staff to report back to Council's Ordinary meeting in May 2018, then the Chief Executive Officer be requested to arrange for the presentation of an alternative report to the May meeting which details options and opportunities that are available to Council to advance the planning and redevelopment of Lots 4 and 5 for the benefit of the local community.

Cr McLennan moved an Alternative Motion.

COUNCIL RESOLUTION – ITEM 13.1

OCM - 30/02/18 MOVED Cr McLennan, Seconded Cr Hamilton, that:

- 1. In response to the offer to purchase the Town of Bassendean owned Lot 5 (No. 246) Morley Drive East, Eden Hill, by the owners of the adjoining Lot 4 (No. 248) Morley Drive East, Eden Hill, the owners of No. 248 Morley Drive East and their representatives be advised that Council declines the current offer to purchase.
- Council requests that the Chief Executive Officer proceed immediately with actions required to have an Improvement Plan prepared for Lots 4 & 5 (Nos. 246 & 248) Morley Drive East, Eden Hill, pursuant to the provisions contained within Part 8 of the Planning and Development Act 2005.
- Officers present a further report to the Ordinary Council Meeting in March 2018 detailing proposed actions to be undertaken in conjunction with the initiation of an Improvement Plan for the land in question and remediation works required to be undertaken for Lot 5, for Council's consideration.

CARRIED UNANIMOUSLY 6/0

13.2 <u>Appointment of Members to the Economic Development Committee - 2017 to 2019 (Ref: GOVN/CCLMEET/1 - William Barry, Snr Economic Development Officer)</u>

This matter was considered with members of the public excluded from the Chamber under Clause 5.23 (2) (b) of the Local Government Act 1995, as the officer report discusses information of a personal nature.

<u>COUNCIL RESOLUTION/OFFICER RECOMMENDATION – ITEM 13.2</u>

OCM - 31/02/18 MOVE

MOVED Cr Wilson, Seconded Cr Mykytiuk, that Council Appoints Mr Kim Veal, Mr Michael Gordon and Ms Petra Richardson as members of the Economic Development Committee for the 2017/19 term.

CARRIED BY AN ABSOLUTE MAJORITY 6/0

13.3 <u>Sports Achievement Award (Ref: COMR/AWADP/4 – Salvatore Siciliano, Manager Recreation & Culture and Tim</u> Dayman, Recreation Development Officer

This report was discussed with members of the public excluded under Section 5.23 (2) (b) of the Local Government Act in order to maintain the confidentiality of the name of the nominee.

<u>COUNCIL RESOLUTION/OFFICER RECOMMENDATION – ITEM 13.3</u>

OCM - 32/02/18 MOVED Cr Brown, Seconded Cr Quinton, that:

- Council awards the Town of Bassendean Sports Achievement Award in the junior category to the recipient shown in the Confidential Report of 27 February 2018;
- 2. Council presents the Sports Achievement Award at 27 March 2018 Ordinary Council Meeting; and
- The report and name of the recipient of the Award remain confidential until after the Award is presented.
 CARRIED UNANIMOUSLY 6/0

The following item was listed as Item 10.13 in the agenda.

13.4 <u>Mayor's Report: Chief Executive Officer Recruitment</u> Process (Ref: HR/PER-FIL/2018 – Cr McLennan, Mayor)

The CEO and staff left the Chamber, the time being 8.30pm.

COUNCIL RESOLUTION – ITEM 13.4

OCM – 33/02/18 MOVED Cr McLennan, Seconded Cr Hamilton, that Council:

1. Invites quotations and statements addressing relevant experience and capacity from suitably qualified recruitment consultants to assist in the recruitment process of the Town of Bassendean's Chief Executive Officer, in accordance with the Scope set out in the report;

- 2. Establishes the "Chief Executive Officer Recruitment and Selection Committee" in accordance with Section 5.8 and Section 5.9(2)(a) of the Local Government Act;
- 3. Appoints the Mayor Cr McLennan, Cr Brown and Cr Hamilton as members to the "Chief Executive Officer Recruitment and Selection Committee":
- 4. Authorises the "CEO Recruitment and Selection Committee" to liaise with the appointed independent recruitment consultant under the following Terms of Reference:
 - (a) The "CEO Recruitment and Selection Committee" is to be an advisory Committee for the duration of the CEO recruitment process;
 - (b) The "CEO Recruitment and Selection Committee" is to coordinate the recruitment process in an appropriately confidential manner, including working with the appointed recruitment consultant to attract and select appropriate candidates;
 - (c) The "CEO Recruitment and Selection Committee", with the assistance of the recruitment consultant, is to coordinate the advertising, search for candidates, short listing, development of interview process, conducting interviews, screening, assessing, conducting second round interviews, conducting referee checks, writing reports and contract preparation; and
 - (d) The "CEO Recruitment and Selection Committee" is to report back to Council throughout the process and with a short list of suitable candidates with sufficient advice to enable a decision to be made at an Ordinary Meeting of Council regarding the final selection, appointment and contracting of the CEO;
- 5. Commences its endorsed recruitment process as of March 2018; and
- Request staff obtain quotes for contracting the services of a recruitment consultant for consideration in the 2018/2019 Budget.

CARRIED BY AN ABSOLUTE MAJORITY 6/0

COUNCIL RESOLUTION - ITEM 13.0(b)

OCM - 34/02/17 MOVED Cr Brown, Seconded Cr Quinton, that the meeting come from behind closed doors, the time being 8.45pm. **CARRIED UNANIMOUSLY** 6/0

> As no members of the public returned to the Chamber, the reading aloud of the motions passed behind closed doors was dispensed with.

14.0 **CLOSURE**

The next Briefing Session will be held on Tuesday 20 March 2017 commencing at 7.00pm.

The next Ordinary Council Meeting will be held on Tuesday 27 March 2018 commencing at 7.00pm.

There being no further business, the Presiding Member declared the meeting closed, the time being 8.45pm.

ATTACHMENT NO. 2 (O:\General\Covers attachments and confidential reports.doc)

Submission To the Bassendean Town Council

We, the undersigned, request that the council consider installing a proper doggy bag dispenser and bin at the entrance to the old carpark on Cyril Jackson property, running off Chapman St. This would be on the council verge.

The reason for this is that a number people use the old playing fields at Cyril Jackson for various recreational purposes, including walking their dogs. The nearest doggy bag dispenser and bins are at Ashfield Reserve and not all dog walkers go there. The land is crown land leased by the Education Department, and has been used for many years as an informal 'green space' by the local community.

Installing a proper doggy bag dispenser and bin would improve the amenity for all users and decrease the summer fly problem in the area.

Please give this matter some consideration.

NAME	ADDRESS	SIGNATURE	COMMENTS
1) Valda Rose	21 Chapman	ST More	I like nearby + would like this area dether managed.
	Bassender	~	like this area Obitler
2		. 1 (
2) NATHAN LEACH	KENNY ST BASSENIGHU	ard-	HURZE WITH SCUSMESTOW.
S JAMELLE KIRKHOM	CHISMANS	an f	NGREE
4) Don D'Le	no Kenny	St, DX	In favour of subminion
5) Jane Re	11	Kithleen St	and comments above.
6) Paul Re	Base	ser dern Kathleen St	Town of Basso just Say 17's Cycl J's problem. But perhaps it could go
	13 25	sendem	problem But could go
1			is Tof Bland.

Submission To the Bassendean Town Council

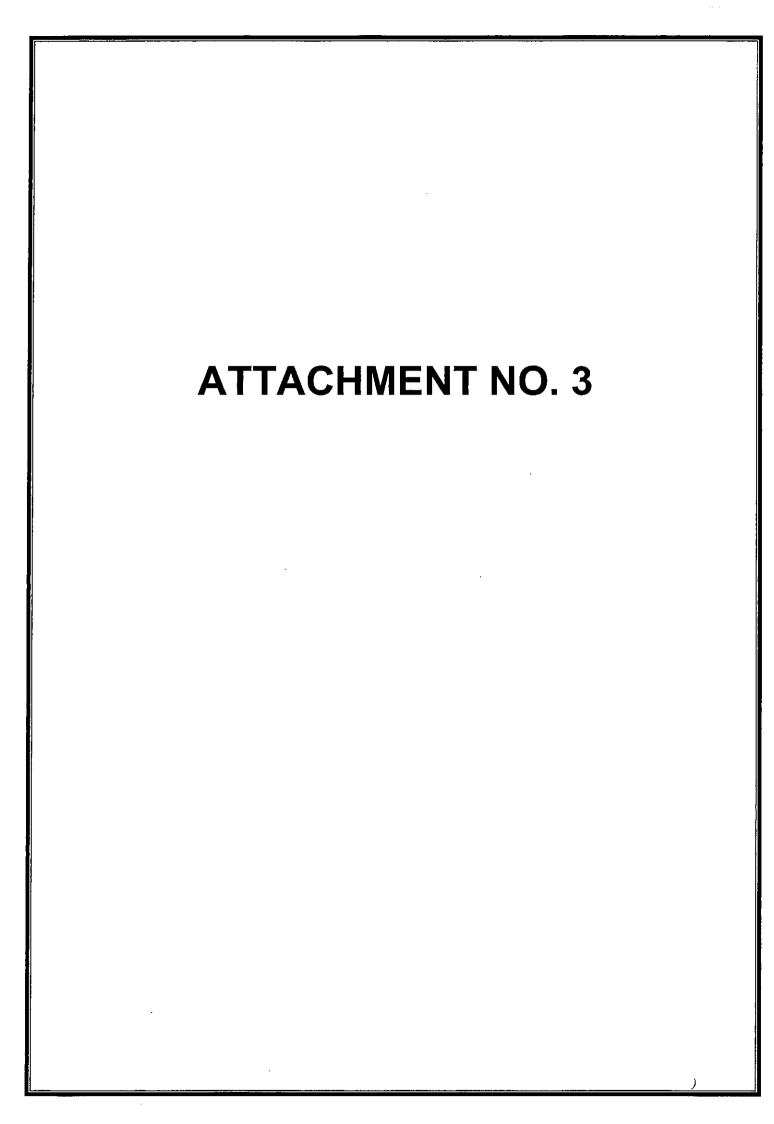
We, the undersigned, request that the council consider installing a proper doggy bag dispenser and bin at the entrance to the old carpark on Cyril Jackson property, running off Chapman St. This would be on the council verge.

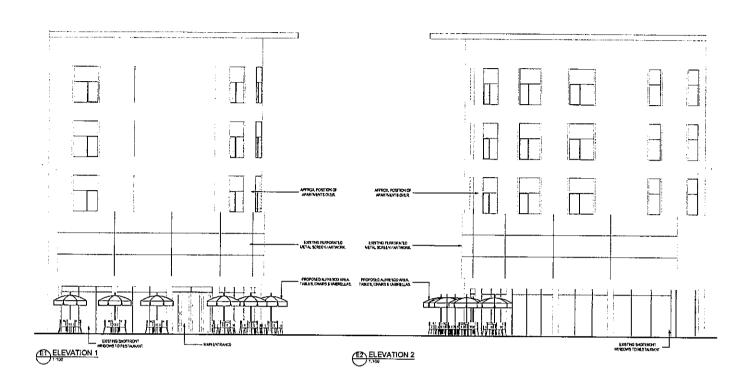
The reason for this is that a number people use the old playing fields at Cyril Jackson for various recreational purposes, including walking their dogs. The nearest doggy bag dispenser and bins are at Ashfield Reserve and not all dog walkers go there. The land is crown land leased by the Education Department, and has been used for many years as an informal 'green space' by the local community.


Installing a proper doggy bag dispenser and bin would improve the amenity for all users and decrease the summer fly problem in the area.

Please give this matter some consideration.

»		
NAME	ADDRESS SIGNATURE	COMMENTS
1, AMMNDA GREENLAND	o Konny St, Jel	Joree with
3, ROLAND CROOK	ROTHESSHIT, BUINDINGEAN	This willness .
(1) CATTLAN OCONNER	RENUT ST , & ASSENDEAN	a property in
10) Liz Edmondson	^	About have been nominally on there to beaute.
11) Telen Thorn.	ton Vathleenst	
•	Fassendean Th	and Agree
RONDIE SYI	CLARKE WAY BASSENDEAN	
fo C 4	130135 ENDERN	1 1 1 1 1 1 1 1 1 1 1 1 1 1 1 1 1 1 1
Meg Gul	Hardyikd, Ashhebi	Mojel 748
2 is helly	Brugger Dr Brygnon	Hojee Yes
Marin Pason	Knthleens + Basade M	Roya Maria
33 Kathlean S	V BESSENGREEN Ch	
Scord Foundation		SENSTAN) ACRE
Jano Evans	KATHLEEN ST BASSE	n h n 1
	Unsje	NOCTON 175 A GOOG WALK IF
	•	Yal F-00-CVano

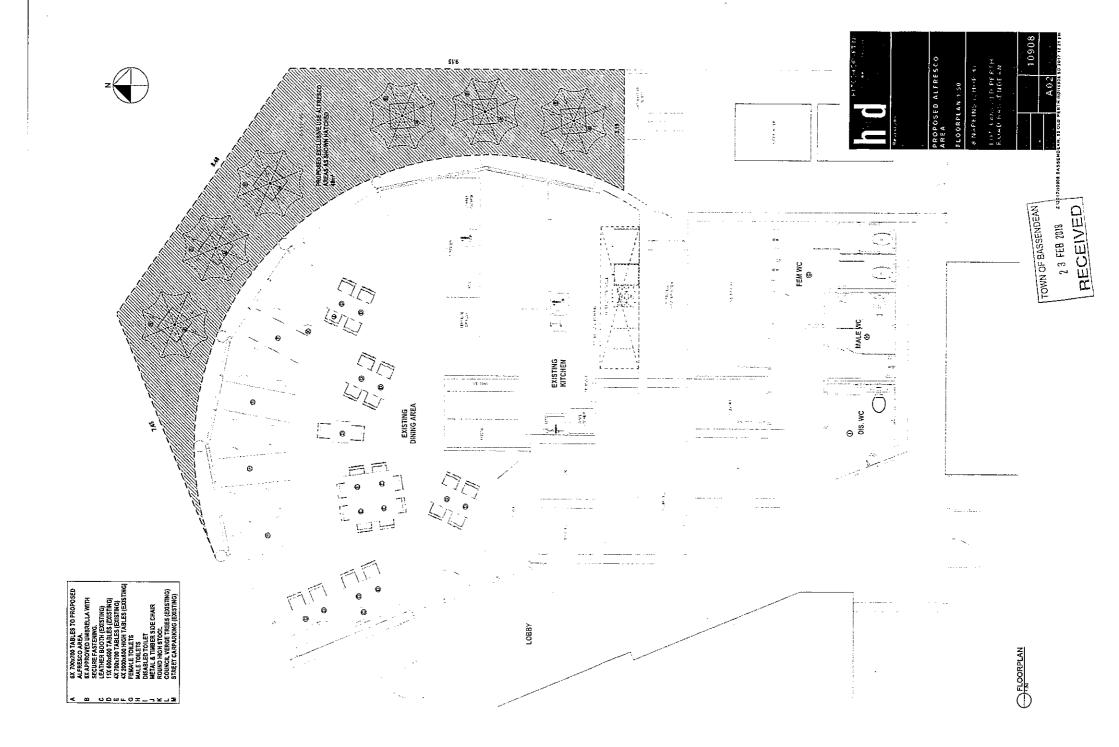


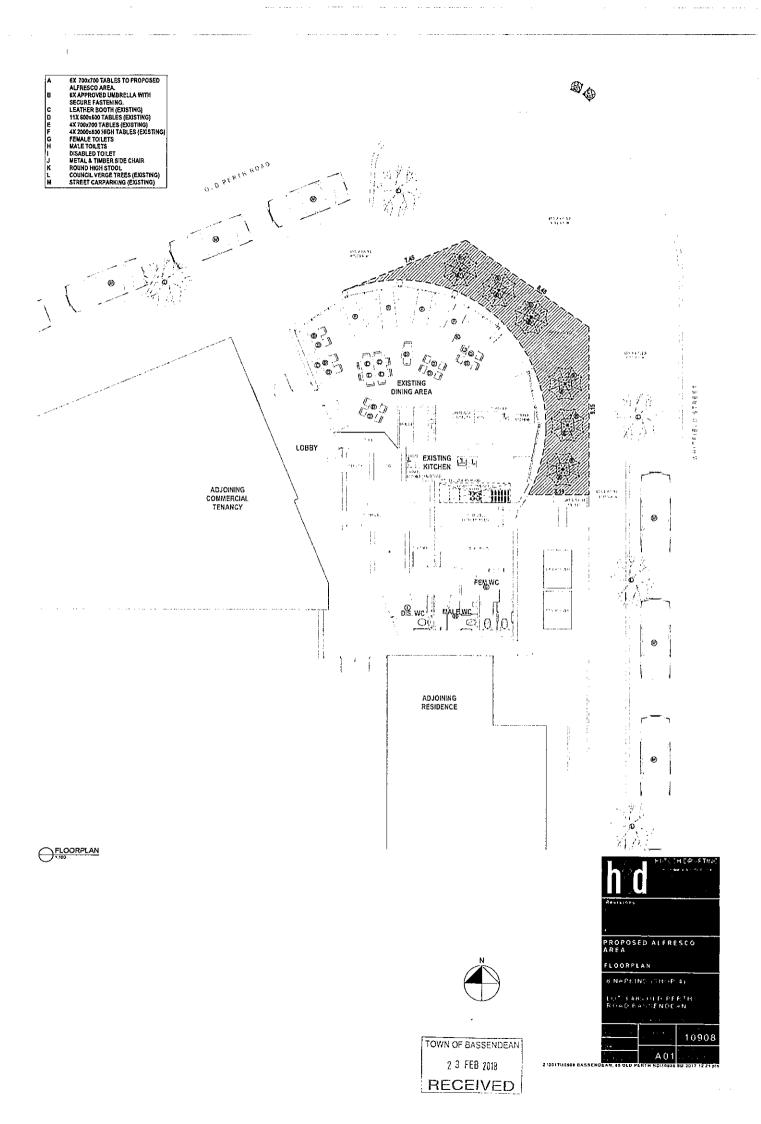


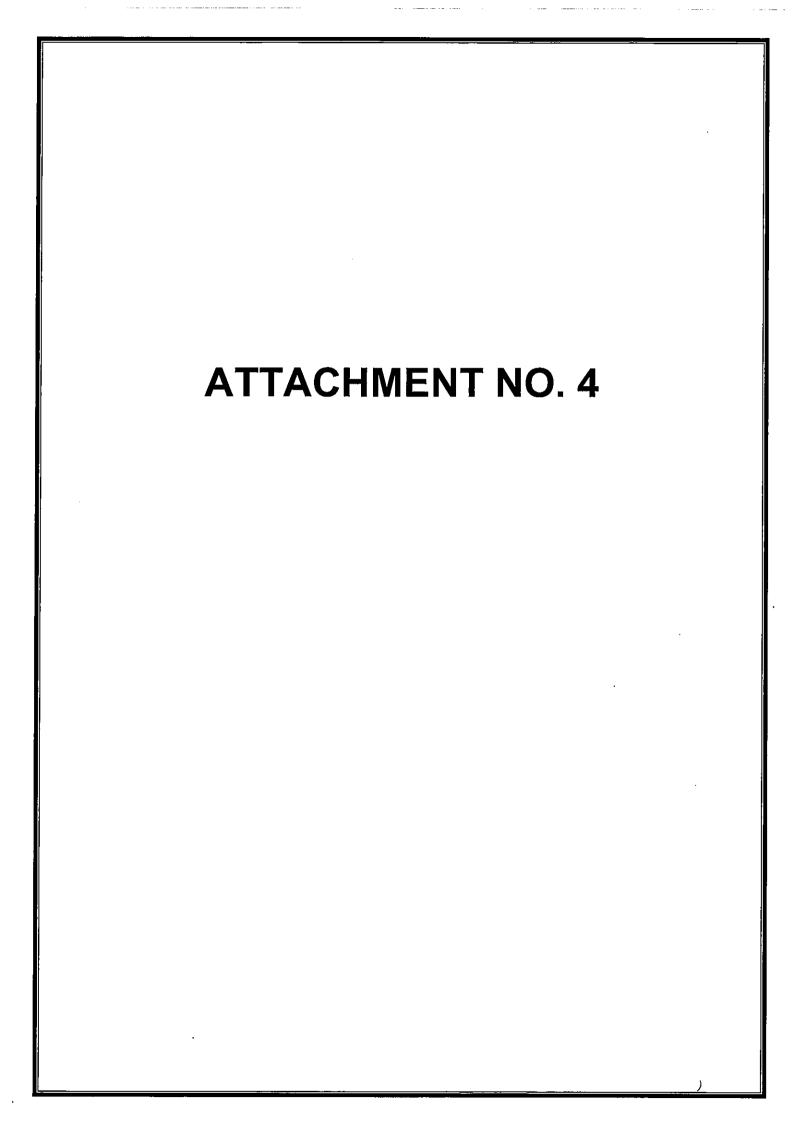


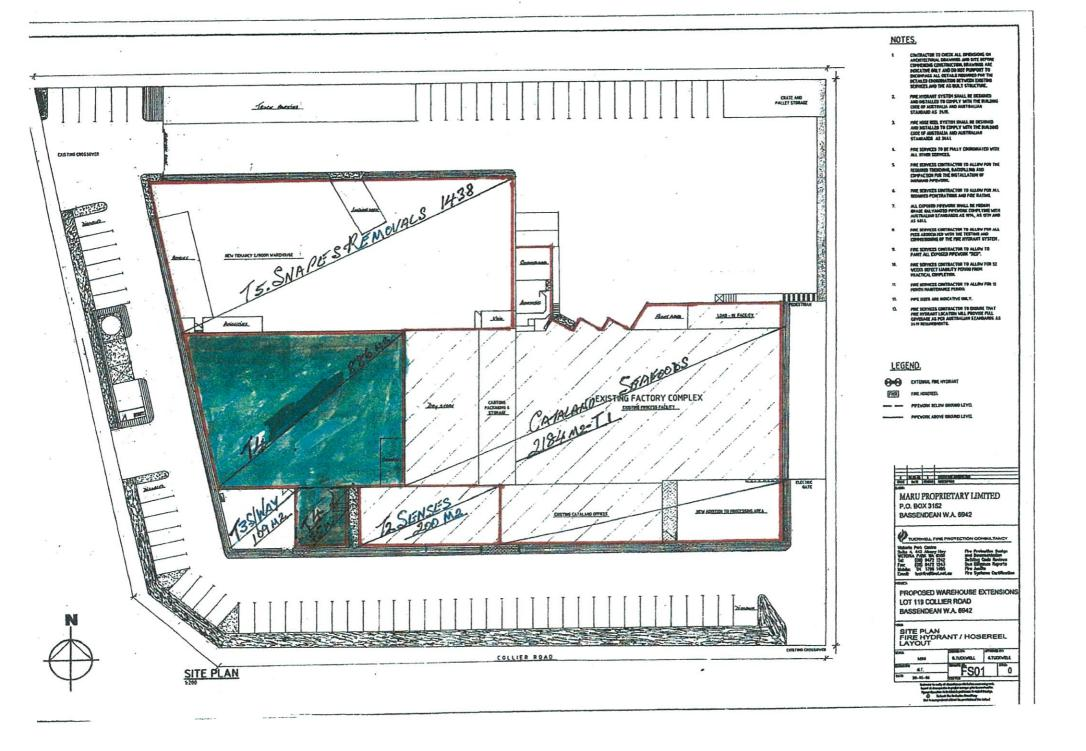


TOWN OF BASSENDEAN
2 3 FEB 2018
RECEIVED

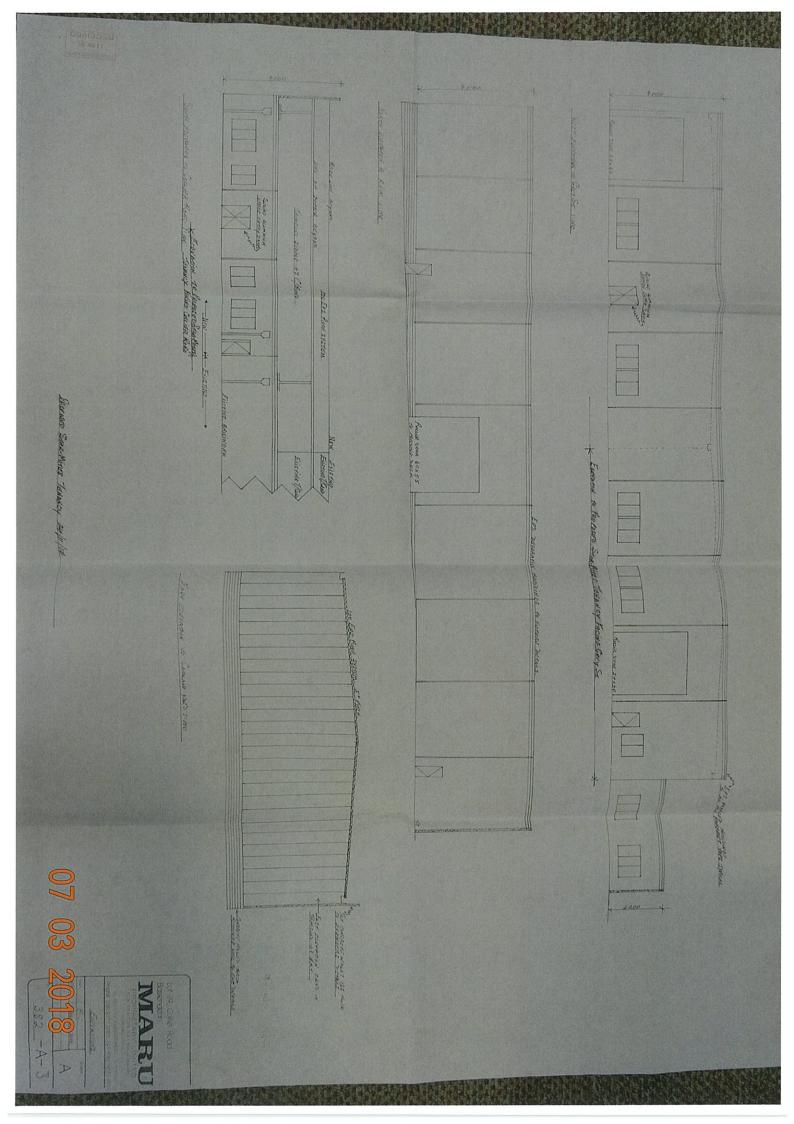


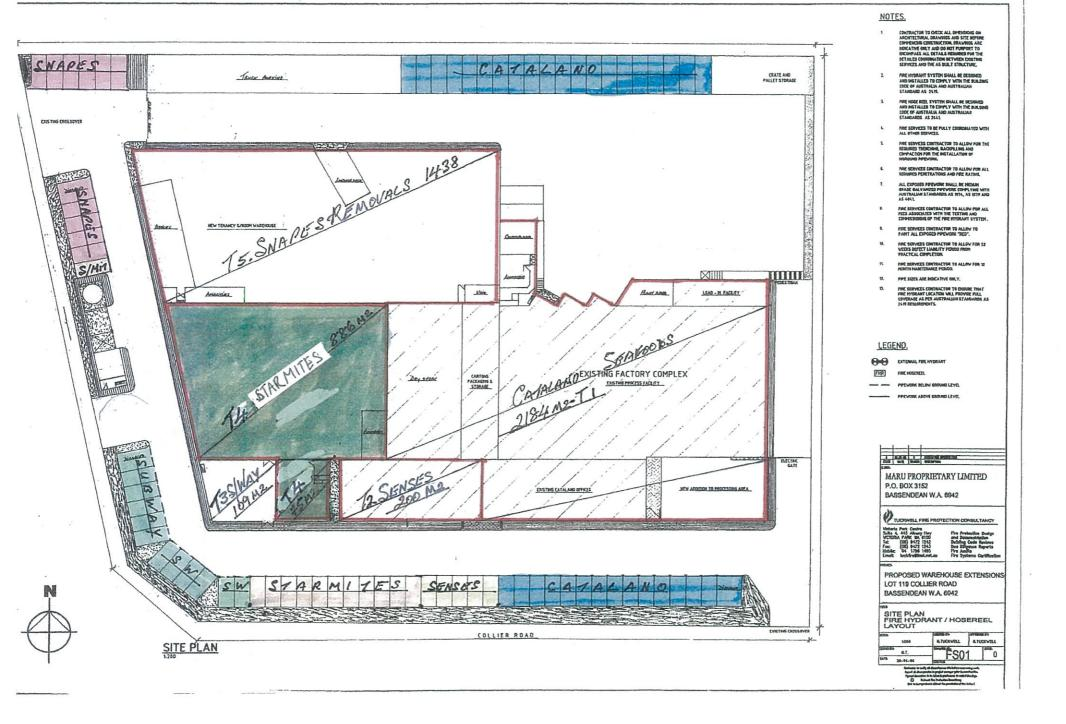














Our Ref: 18-056

15 February 2018

Town of Bassendean PO Box 87 BASSENDEAN WA 6934

Attention: Cameron Hartley - Planning Officer

Dear Cameron,

CHANGE-OF-USE DEVELOPMENT APPLICATION – TO CHILDRENS GYMNASIUM TENANCY 4 - LOT 119 (No. 301) COLLIER ROAD, BASSENDEAN

Further to our recent discussions and the Towns request for additional information/clarification in relation to the proposed change of use at Tenancy 4 – Lot 119 (No. 301) Collier Road, Bassendean (the subject site), we now provide the following information for the Towns consideration of the proposal.

Land use

We understand that the Town have identified the use as described above as a 'Health Centre/Gymnasium' under the provisions of the Town's Local Planning Scheme No. 10 (LPS 10) – at least for the purposes of calculating car parking for the proposal. We note however that there is actually no land use definition provided by LPS 10 for a 'Health Centre/Gymnasium'. We believe that this land use would typically be more akin to that of an adult gym (eg. Jetts Fitness or similar) rather than one which primarily services school aged children as its primary clientele.

Notwithstanding the above, we understand that pursuant to Clause 4.4.2 of LPS 10, the Town is capable of approving the proposal as a 'use not listed', if determined that the use is consistent with the objectives of the 'General Industry' zone.

The description of the proposed business activity/operations

The subject site is proposed to be used by 'Star-Mites Gym Sports / Star Mites Cheer and Dance', which is generally described as a sporting club for children which includes the sports of gymnostics, cheerleading, dance and trampoline. Star-Mites encourages the wider local community to be involved in sport and helps all children gain confidence in sport and personal fitness, all whilst having fun.

Star-Mites is a family run business who currently operate three other small facilities around Perth (in other local governments locations). This proposal will see a replication of that same successful children's gymnasium formula brought to Bassendean. For continuity purposes, Star-Mites proposes to use all the PERTH OFFICE



exact same class times and structures as it current conducts elsewhere. The advantage of this site however is that there is a notable increase in floor area over the Morley branch (which is relatively smaller).

In addition to this, Star-Mites have been actively looking to introduce additional classes which expand upon and complement its current offerings. Accordingly, this application also seeks approval to introduce:

- 1) An 'Elite dance' class for up to 18 athletes between 2:30-4:30pm on Saturday. This class is proposed to be introduced late 2018.
- A 'Mums and Bubs' class during the day on two weekday occasions (nominally provided to Tuesday and Thursday). These classes will be limited to a capacity of 10 (in line with the dedicated parking bays assigned to Star-Mites); and
- 3) A 'School / Physical Education' session which would see a bus load of children attend the site for a period of no more than 45 mins - 1 hour at a time. This class has been notionally indicated on Tuesday and Thursdays between the hours of 1:00-3:00pm.

Class capacity is generally capped at 15 students per session but does on occasion run up to 20 students in some cases, such as on the weekends when 'open' classes are operating.

Most regular class sessions are generally between 1hr-2hrs in length depending on the specific class being taken. However, 'open' class sessions operating on Sunday may extend to 3 hours or so, when students are free to come and go as they please.

Please note, that both additional work week classes are to be scheduled at different times, to ensure minimal conflict occurs with other existing business' already operating at the site. The 12 parking bays dedicated to Star-Mites are more than sufficient to service the land use during these periods.

Previously the subject tenancy was used by 'Brewcorp' as an industrial land use which occupied the warehouse space for several years as small-scale production facility for a boutique brewery. Tenancy 4 has however remained vacant and untenanted since Brewcorp relocated in late 2016. Star-Mites propose to utilise the warehouse space (886m²) to conduct their gym sports and dance classes.

Operation hours, frequency and duration of appointments

Star-mites are proposing to operate 7 days a week. To further assist in this regard, a detailed indicative class timetable is appended to this letter (Refer Appendix A).

During the working week (Monday - Friday) the primary operating hours are after school hours (ie. after 4pm), with the exception of the two additional classes proposed (ie. the Mums and Bubs and school physical education sessions).

The following table provides a summary of both the exiting operating hours and the proposed extension which includes the future classes Star-Mites would eventually like to incorporate (noted above):

MONDAY	TUESDAY	WEDNESDAY	THURSDAY	FRIDAY	SATURDAY	SUNDAY
4:15pm-	Ex: 4:00pm-	4:00pm-9:30pm	Ex: 4:00pm-	4:15pm-8:00pm	Ex: 8:00am-	8:00am -
8:30pm	9:30pm		9:00pm		12:00pm	8:00pm
	Prop: 10:00am-		Prop: 10:00am-		Prop: 8:00am-	1
	9;30pm		9:30pm		4:30pm]

Number of employees, expected customer numbers clients, staff and student numbers

Star-Mites have advised that 15 students per class, with up to 5 staff (with 3 classes running at any one time) is the maximum numbers they work towards, but that it rarely reached this point (meaning there are 50



people on site). Under the Appended timetable, this 'maximum capacity' situation occurs on two occasions during the week being Monday evenings between the 6:30-7:00pm and Thursday evening between 6:00-7:30pm. Accordingly, during this 'worst case' scenario there are no other land uses operating at the site other than the Subway fast food outlet at Tenancy 3 (which is open to 9pm), so Star-Mites will have an abundance of car parking available during these periods.

During the weekend periods, combined class number accommodate no more than 20 students/athletes at any one time with 2-3 staff.

Access to availability and number of onsite car parking bays provided for staff, customers or clients.

As indicated on site plan, Star-Mites has exclusive use rights to 12 parking bays at all times. Outside of normal operating hours of the other tenants on site however, Star-Mites have potential use of up to 55 bays adjacent to Collier Road and Grey Street frontages under a reciprocal parking arrangement. This however is reduced to 40 bays during the times when Catalano's is operating simultaneously on Saturday mornings.

As noted above, we understand that the Town to have used the 'Health Centre/Gymnasium' at a designated parking requirement rate of 1 per 20m² of gross floor area, despite the use not being suitably defined by the LPS 10. We believe that this parking rate is more suited to an 'adult' gym where there is a genuine need to provide parking bays in line with its customer base. As an alternative we note that a 'Day Care/Child Minding Centre' with a parking rate of 1 per employee and 1 per 6 children would perhaps better suited to the proposal. Notwithstanding we note that Town may approve a variation to the associated parking bay requirements in any instance.

Car Parking audit

We understand the Town has conducted their own parking audit on the parking situation on Saturday mornings, to gain a level of confirm that a reciprocal parking arrangement will function appropriately in conjunction with Catalano's during their trading period between 7:30 am-1pm. Star-Mites do not intend to interfere with the Catalano's ability to operate/conduct business, so we can appreciate the Towns thoroughness in this regard.

The landowner has also confirmed this requirement for themselves. The results being that even in a worst-case scenario there are at least 28 free parking bays available at all times. This aligns well with the proposed cap of 20 athletes/students attending at any one time. Accordingly, there is clearly more than enough capacity at the site to accommodate all of the parking needs of the site.

Conclusion

This additional information been prepared by TPG+Place Match on behalf of the land owner, seeking approval from Town of Bassendean to change the use of the subject tenancy to a 'Children's Gymnasium'.

We trust that the information provided herein will assist the Town in its assessment and provision of a positive recommendation to the Council for the change of use. Should you have any queries or require clarification on any of the matters presented herein please do not hesitate to contact the undersigned on (08) 9289 8300.



Yours sincerely
TPG+PLACE MATCH

Sam Jeleric Senior Planner





March 12, 2018

Town of Bassendean Attn: Cameron Hartley

Re: U4 / 301 Collier Rd, Bassendean – SM Cheer & Dance Customer Drop off & Pick up Policy.

Star-Mites Gym Sports / SM Cheer & Dance is a sporting club for children. Our main age of students is 3 years to 16 years. Our classes will be dance, cheerleading, trampoline and tumbling. Majority of our classes currently run after school hours, weekends and we are a kiss and drive club as we do not allow parents/guardians to stay and watch our lessons. All our classes are scheduled with rotating start and finish times so we do not have congestion within the carpark or in the centre. Our policy states that parents have a 15min window to pay fees or ask questions prior to class's commencement or after classes have finished.

Monday – Friday: Drop off 3.50pm – 4.10pm / Pick up after 6pm Saturdays – 8.50 – 9.10am drop off Sunday – 15min prior to start or 10mins at end of class

All training sessions are closed for viewing as stated in our agreement pack and signed off by parents / guardian upon joining our club.

Parking may be used by our senior/open team members but this is after 6pm weekdays, after 12pm Saturdays and from 9am Sundays.

We will run occasional come and watch sessions throughout the year and these mainly run on a Sunday to allow working family members to come and watch athlete progress. As we are competitive sport parents viewing is at local competitions held outside of our training venue.

As we are all about fitness and fun for children, we are a hugely community focused and support our local council by opening up an all-inclusive place for local children and teenagers.

Regards,

Liz Gardiner

EL Gardiner

CEO

Star-Mites Gym Sports / SM Cheer & Dance

Postal Address – 10 Mercer Place, Noranda 6062 W.A. E: info@starmites.com.au – Office Ph: 92765028







		MONDAY		TUE	SDAY	WEDNESDAY		THURSDA	Υ	FR	DAY	SA	TURDAY	SUNDAY	
3.00am												TRAMP	1	OPĖNI GYM	8.00am
3.30am												9 Athletes		UPTO	8.30am
9.00am												8-12pm	Mini Cheer - 9am	15 Athletes	9.00am
9.30am													8yr younger	7:45AM-1PM	9.30am
.0.00am				M&B (10)				M&B (10)				Turn III (Break)	10 Athletes		10.00am
L0.30am				10:00-11:00				10:00-11:00					Tiny Cheer (10)		10.30am
.1.00am									_				10.30-11.30		11.00am
1.30am															11.30am
2.00pm													J		12.00pm
.2.30pm															12.30pm
.00pm					School				School						1.00pm
30pm					Phys ed				Phys.ed					EAGORET ROUTES	1.30pm
.00pm					30 Students				30 Students						2.00pm
.30pm												Elite Dance		Open Iv4	2.30pm
3.00pm										1		2.30-4.30pm		2.30-5.00pm	3.00pm
3.30pm			<u></u>									18 Athletes		11 Athletes	3.30pm
.00pm		YTH 1		JNR 1			TRAMP			YTH 1	1	Poss late 2018		14-20vrs	4.00pm
.30pm		12 Athletes	TRAMP	3:50-6.00pm	JNR 2	TUMBLE CLASS	3:50pm start	SNR 3 (16)		11 Athletes	JNR 1	or 2019			4.30pm
.00pm		3:50pm-5:45pr	10 Athletes	12 Athletes	4.30-6.30	3:50 start	15 Athletes	4.30-6.00PM		3:50-5.45pm	4.30-6.00pm				5.00pm
.30pm		SNR 3		14YRS & BELOV	15 Athletes	10 ATHLETES		11-18yrs		Open lv4	12 Athletes			Open lv5	5.30pm
.00pm		5.30-8.30PM		TUMBLE CLASS	14YRS BELOW	OPEN LV2		SENIOR DANC	EJNR 2	5.45-8pm	14yrs & BELOW	,		5.00-8.10pm	6.00pm
.30pm	YTH DANCE	11-18yrs		10 Athletes		5.30-7.30pm		6-9PM	6.00-7.30pm	11 Athletes				20 Athletes	6.30pm
.00pm	8 Athletes	16 Athletes		SENIOR DANCE		8 Athletes		16 DANCERS	15 Athletes	14-20yrs				14-25YRS	7.00pm
.30pm				7-9PM		20YRS & DOWN			14YRS BELOW	5.45-8pm					7.30pm
.00pm				16 DANCERS		OPEN LV5									8.00pm
.30pm						7.30-9.30pm	- 1								8.30pm
:00pm						20 Athletes									9:00pm
:30pm						14-25YRS									9:30pm
pen Hours		3:50-8:30		10:00)-9:30	3:50-9:30		10:00 - 9:00		3:50	-8:00	8:	00-4:30	7:45 - 8:10	

LEGEND	Class	Comments	Capacity
	Mini cheer	under 8s	10
	Tiny Cheer	4-5yrs	10
	TRAMP	Under 16yrs	15
	YTH 1	under 11s	12
	YTH Dance	under 12s	8
Division in the	SNR Dance	12-17yrs	16
	Elite Dance	14-20s	18
	SNR 3	11-18s	16
	JNR 1	under 14s	12
	JNR 2	under 14s	15

Tumble	5yrs - 20s	10	
Open lv4	14-20s	11	
Open Lv5	14-25s	20	
Open	All ages	15	
M&B	under 2	10	
School	11-18s	30	

^{*} Possability of running a mum & bub classes 10-11am on 2 weekdays. Max of 10 per class

** Possability of running school classes between 1.00pm - 2.30pm



		Parking Audit - 301 Colli	er Road Bassendean (January an	d February 2018)	
Day	<u>Date</u>	<u>Time</u>	Bays Available	Bays occupied	
Monday		15/01/2018 4:11PM		44	11
		15/01/2018 4:31PM		47	8
Tuesday		16/01/2018 4:15PM		43	12
		16/01/2018 4:31PM		43	12
Wednesday		17/01/2018 4:14PM		41	14
		17/01/2018 4:31PM		40	15
Thursday		18/01/2018 4:13PM		36	19
		18/01/2018 4:30PM		37	18
Friday		19/01/2018 4:11PM		41	14
		19/01/2018 4:31PM		45	10
Saturday		3/02/2018 8:00AM		36	19
		9:00AM		37	18
Saturday		10/02/2018 10:10AM		38	17
		12:30PM		49	6
		4:15PM		55	0
Saturday		17/02/2018 8:15AM		35	20
		11:10AM		42	13
		2:05PM		55	0

Notes that parking is based on front parking available, parking at rear of site behind security gates not included as bays available to applicant

Submission Number	Objection	Applicant Justification	Council Officer Response
1	The number of parking bays	The use is to operate largely outside	The operating hours proposed by
	available through a reciprocal	of the existing operating hours of	the applicant seek to utilise these
	agreement on the site will decrease	the businesses on site. Any overlap	parking bays with minimal overlap
	should the application be approved,	will be accommodated in the	and conflict with existing land uses.
	exacerbating the shortfall on the	allocated bays for the tenancy.	Classes proposed to be held on
	site from 22 car parking bays to 48 car parking spaces. This is an		Tuesdays and Thursday will be
	established car parking conflict on		restricted in number so that only
	the site.		the allocated parking on site will be occupied.
			A car parking audit under taken by
			the assessing officer for the week
			starting 15 January 2018 as well as
			individual audits undertaken on 3,
			10 and 17 of February to gauge
			Saturday usage of car parking during
			times when the use is to occur,
			suggests there will be minimal
			conflict for car parking bays.
			The number of parking bays, on
			average, available to the proposed
			use would be approximately 40
			based on the Monday to Friday
			operating hours. Whilst there is
			some overlap with businesses on
			Saturday, the Town does not
			consider this to significantly and
			detrimentally affect business
			activities of other uses on site
			during these times.

			Sunday operating hours will provide no conflict or competition for parking bays. As part of this approval, strict opening hour, maximum attendance and staff numbers conditions will be placed on the approval.
2	Any Joint Use Parking contingent likelihood, should accommodate the operating hours of the seafood's factory complex site during principal hours from 5AM to 5PM 6 days a week, Saturday to Friday with 48-62 employees.	N/A	The perceived overlap of operating hours will be minimal and where this does occur on Saturday, the Town suggests that available bays along the western portion of the site will be able to be used by the use.
3	Should the Town rely on information obtained from the Land Owner / Lessor without a full LGA compliance audit of the aggregated rateable land gross rental revaluation under gross rental value – valuation policy 3.107 is exposed to major flaw miscalculation and prime error	N/A	This is not a planning related concern.

4	A joint use agreement should be sought whereby each built strata unit has common rateable land, a water corp direct supply water meter and creation of easements for car parking. The council should instruct Landgate Valuer-General to reconfigure both Gross Rental and Capital Land Valuations for 301 Collier Road Bassendean and redress the affected parties forthwith.	N/A	This is not a planning related concern. It is noted that a built strata is not applicable as all tenancies are held in single ownership.
---	--	-----	--

.



PO. BOX 3152 BASSENDEAN DC, WA. 6942, AUSTRALIA. PH/FAX; [D8] 9377 3346. EMAIL: admin@maru.com.au

1st March 2018

Our ref: 7739

The Manager Planning Department Town of Bassendean 35 Old Perth Road BASSENDEAN WA 6054

RE: CHANGE OF USE APPLICATION - 4/301 COLLIER ROAD, BASSENDEAN

We write in support of Star-Mites application to the Town for change of use classification at 4/301 Collier Road, Bassendean.

Maru Pty Ltd as the property owners are keen to introduce the gymnastic, dance and cheerleading services provided by Star-Mites into the mix of tenancies already established at 301 Collier Road.

We trust the Town will look favourably on Star-Mites application and look forward to the vibrancy and happiness such an operation would bring to the Town.

Yours sincerely
Maru Pty Ltd

Brendan Curran General Manager



SNAPES REMOVALS & STORAGE

ABN 27 009 472 842

Camley Holdings Pty Ltd

Trading As

Attention: Cameron Hartley Planning Officer Development Services Town of Bassendean

Dear Mr Hartley

Re: Parking Bays

This morning I have spoken with the owner of the building, Brendan Curran and the potential tenant's for unit 4/301 Collier Road, Bassendean and understand that the amount of car parking bays required is pending their approval to lease the mentioned premises.

After our discussion and gaining the understanding of Star-Mites Gym Sports primary business and operating hours, I give approval for their staff and parents to have access and use of my allocated car bays at the front and side of the building, this being 11 bays plus I disabled bay. Furthermore I am also willing for them to use the side area behind the gate along the fence line. This will accommodate a further 26-30 car bays.

Snapes Removals and Storage primary operating hours are 7am to 3.00pm Monday to Friday. Weekend work is kept to a minimum, but in such cases only 1-2 workers would be on site.

As Star-Mites main operating hours are from 4pm Monday to Friday and weekends I believe. The above proposal for use of parking space in the complex would be an ideal solution that will accommodate both businesses.

Please contact me should you need to discuss further or if you would like to visit the site for further explanation of the above proposal.

Regards

JOHN GODFREY Managing Director 23 January 2018

86 Grey Street, Bassendean WA 6054 PO Box 3161. Bassendean WA 6942 Ph: 9379 2122 Mob: 0409 108 122 Email: john@snapesremovals.com.au

Town of Bassendean,

Good morning,

I am writing in support of the proposed move of SM Cheer & Dance.

My daughter Ashley is a 16 year old year 11 ATAR student at Hampton Senior High School. Since she has been at Hampton she has been a member of the Specialist Cheer Program and Gifted and Talented Dance Program.

Ashley started at SM Cheer & Dance at the beginning of 2015 on a cheer team and has thrived ever since. In 2016 she joined the SM Dance program along with cheer and has been afforded many opportunities and enjoyed great success. During 2016/17 she travelled to Queensland 3 times and Melbourne once to compete in National competitions.

This year her Open Pom Dance team has been selected to represent the country as Team Australia in the 2018 International Cheer Union Cheer & Dance World Championships.

Ashley is also employed as a junior coach at the Starmites gymnastics gym in Bayswater. Part of her employment includes the attainment of coaching accreditations.

Not only has Ashley been fortunate to experience these many opportunities but has been taught and reinforced the values of hard work and discipline. She has been led and mentored by very experienced and wonderful coaches who provide a positive and nurturing environment. I regularly recommend SM Cheer and Dance to others and have full trust children are being developed in a safe and positive environment.

As Ashley is currently undertaking 5 ATAR and a certificate qualification we are very keen to see the club remain in the local area to minimise travel time. Please feel free to contact me via mobile or email if you wish to discuss to discuss further.

Thank you for your time.

Kind regards,

Rachel Bell

rachelbell@iinet.net.au



Town of Bassendean 48 Old Perth Road, BASSENDEAN WA 6054 19 January 2018 nont #: 11 FT_13220918

Document #: ILET-13220918 Date: 19.01.2018

Officer: CAMERON HARTLEY
File: DABC/BDVAPPS/2017-160

Attention: Planning Officer Development Services, Cameron Hartley.

RE: Private Recreation Use Re-Lease, Application Objection - # 301 Collier Road Premises Tenancy #2. / 4. – Health Centre/Gymnasium - 961 m²

Catalano's Factory Complex has been the Major Tenant Lessee at Lot 119 since 1st October 1998. Since that time, the 1987 Complex, has had at least four (4) Building Development Additions with no accredited increase in Car Parking Spaces (CPS).

This TPS 10. - 5.7.2.4 Joint Use of Parking Facilities Objection Notice is lodged with The Town of Bassendean Development Services Planning Department, by Catalano Seafoods Pty Ltd, in response to the substantial increased conflict and established detriment to Business Activity, since 2012. The Joint Use Parking contingent likelihood is 48 to 62 employees being at the Seafoods Factory Complex site during principal hours from 5:00 am to 5:00 pm Friday to Saturday.

Note 1:

- Any thought: By the Town of Bassendean, that Catalano Seafoods may be experiencing a "Parking Shortfall due to a greater need of parking bays for Business Activities", is ill-founded!
- Catalano Notice is: "The proposed Re-Let and current Business uses, of the 2010/12 Tenancy 2, 3 & 4 Additions, were Not Compliant for Warehouse Use with the applicable TPS 10. Table 2., 1 CPS per 100m² of gross floor area, thereby creating a Minimum Car Parking space shortfall of Minus 41 / 48 CPS. (Refer Attachment IV)
- Reference: Landgate # 301 Premium Property Report
 Details Property: Type of Property, OFFICE FACTORY and Property Use, INDUSTRIAL.
 Land Details: LGA BASSENDEAN, Zoning General Industry, Size of Land Area 10,954 m², Land ID Lot 119 on Plan 15673 and Cert. Title No 1776/670 (Attachment: I. Copy Request number: 49666452, 13/12/2015)

Based upon TPS 10. - 5.7.2.1 Car Parking General Table 2, Current Business Activities use on-site and applied minimum Car Parking assessment at the time of 1998 - 2006 occupations, discloses a <u>Lot 119 Margin of + 7 CPS, whereas after the 2010 - 12 occupations Site shortfall became - 22 CPS.</u>

Should the Health Centre / Gymnasium use be supported Lot 119 CPS shortfall will blow out a further 26 to – 48 CPS. Therefore, for Council, to "Rely on information such as obtained from the Land Owner / Lessor without a full LGA compliance audit of the Aggregated Rateable Land Gross Rental Re-Valuation under Gross Rental Value – Valuation Policy 3.107" is exposed to major Flaw miscalculation and Prime error? ("Attachment: II. Copy Landgate Valuation Policy 3.107")

Conclusion:

The # 301 prior existing 1987 - 2008 Business Activity use has a minimum margin of + 23 CPS and "If the Proposed Application as "Health Centre / Gymnasium", is granted to re-lease T. #T.4. / T. 2. the Shortfall will blow out to - 41 CPS?

This aggregated Multiple Tenancy Use circumstance of "Non-Strata" is without precedent and requires the Local Government, Town of Bassendean under TPS 10. - 5.7.2.4 Joint Use of Parking Facilities, to Oversee the Owner / Landlord facilitating an agreement between the Owner and Occupiers of all Lot aggregated Tenancy's as to the terms and conditions of the joint use of the parking facilities Wherein:

• Each occupied Tenancy Property Type is designated as a Built Strata area equal to the apportionment of the Tenancy area % of the total Lot 119 aggregated 5,842 m² Common Ratable Land.

Tena	ancy	Addition	Use	Lease m²	Joint m ² .	Rateable r	n².
1.	1998/2008.	Catalano - Factory	Complex	2266 m²,	2,588	4,854	Work/Staff (48-62)
2.	1987. NC Rei	d / Senses – Exist	ing Office	200 M²,	230	430	
3.	15/07/2010.	Lunch Bar - Addit	ion	109 m²,	124	233	
4/2A	2012. Brewe	ery (Office - Facto	ry)	961 M²,	1,100	2,061	
5.	2006. Snape:	Removals - Addi	tion	1,576 m²,	1800	3,376	
				5,112 m².	5,842 m ² .		
		Co	mmon Use Land m ² .	5,842 m².		10,954 n	n².

- A Watercorp direct supply water meter shall connect to Each Individual Tenancy leased Rateable land with Water Use and Services (Sewerage & Drainage Non-Residential) charged according to the building activity apportioned use.
- Such other Council conditions of the Joint use of the Car Parking Facilities and providing for the creation of easements or other rights in order to ensure availability of non-substantial conflicts in the Principal hours or Peak Demand of the Buildings or Use (Ref. TPS 10. 5.7.2.4 (a) & (b).
- In light of the prolonged Overvaluation (seven (7) years), via significant shortfall in mandatory Minimum CPS of the Lot 119 Rateable Land GRV and CLV, that Council instruct Landgate – Valuer General to "Re-Configure" both Gross Rental and Capital Land Valuations for #301 Collier Road Bassendean and redress the affected parties forthwith.

Yours Sincerely

Nick Catalano
Managing Director
Catalano Seafoods

Attached:

- I. Copy: Landgate # 301 Premium Property Report Details 13/12/2015.
- II. Copy: "Landgate Valuation Policy 3.107
- III. Copy: WAREHOUSE EXTENSIONS FS01 Extract 20 September 2017
- IV. TPS 10. 5.7.2. CPS Calculation Schedule No. 1
- V. Photos of Joint Use Parking Conflict during Principle Time Activity use.





Premium Property Report

ATTACHMENT 1.







301 COLLIER RD BASSENDEAN



Image captured on 23 March 2015

About the Property

Property Details

N/A Year Built Size of Building Area N/A

OFFICE - FACTORY Type of Property INDUSTRIAL

Property Use Wall/Roof Type N/A

Pool Installed No

8.5km (straight line) Distance to Perth

NOTE: Property details in this report are the most current available to Landgate at the time the report was generated

Attachment Details

Copy of Certificate of Title - Attached

Copy of Survey - Attached

NOTE: Refer to Certificate of Title for any registered encumbrances, including Heritage Memorials and Caveats

Land Details

BASSENDEAN LGA Zoning General industry Size of Land Area 10954m²

Lot 119 On Plan 15673 Land ID

Certificate of Title No 1776/670

Valuation Details

Gross Rental Value	\$645,810	01/07/2014
	\$563,012	01/07/2012
	\$563,012	01/07/2011
Unimproved Value	\$4,550,000	01/07/2015
Commence of Security (Commence of Security Commence	\$4,550,000	01/07/2014
	\$4,140,000	01/07/2013

Need help? Your Premium Property Report Explained.





Gross Rental Value for a Portion of a Lot

Gross Rental Value - Valuation Policy 3.107

Background

The Valuation of Land Act 1978 Section 18 prescribes that the Valuer-General shall determine values for rateable land which is defined at Section 4 as being land for which any rate or tax is assessed under any of the rating or taxing acts by a rating authority.

It is the rating authority that determines whether land is rateable and also whether it is valued on either the unimproved value (UV) or gross rental value (GRV) basis. It is open to a rating authority to define a portion of a lot as being rateable. Where less than a lot is defined as rateable land it must be because the balance of the lot is either not rated at all or because the balance is to be rated on the alternative valuation basis. This precludes a rating authority declaring an unsubdivided lot as comprising various portions requiring individual GRVs.

It is quite common for one portion of a lot to be rated on its GRV and the balance on its UV. This may arise from the prescribed GRV boundary being fixed by reference to a Town Planning Scheme zoning boundary, a known future subdivisional boundary, or by technical description provided by local government.

Policy

In determining the gross rental value for a portion of a lot, the value is to be obtained by first valuing the whole of the land and apportioning that value to the parts on the basis of the actual location of any improvements, topographical features and the development potential of the land.

Date of Most Recent Review

19 January 2016

Authorising Officer

Graham Jeffery Valuer-General Director of Property and Valuation Services

LANDGATE

HI CHIVED

PAP. N . WAN

NAME OF BRIDE

MOTE:

ARMANA WHO ARE BE BEN'T CERNATED TO THE BEN'T WITH THE BEN'T WE WANT TO THE BEN'T WAS TO TH

TANDARDS AT TEST

all scentific to be their standards of the

ec colo hitaminina di biopados per della recultar di corta mininada saglimos describus desc entra bastes succidade antil de sallam

CONCESSOR AND ESTIMATE AND CONTRACTOR OF THE CONTRACTOR AND PARTIES AND AND CONTRACTOR OF THE CONTRACT

CARL ALL ENGINEES SEARCH CASO. THE CARLO BE CONTENDED TO MINE AT

OF STREET, CONTRACTOR OF ACCOUNTS ALTER SHELLS THEELIT & SESSON ESTA-

THE SUMMERS CONTRACTOR THE MAN TO SUMERICA AT THE SUMMERS CONTRACTOR THE SUMERICA AT THE SUMER

LEGENIN

7:31 ------

MART PROPRIETARY LIMITED

PO BOX 3152

BASSENDEAN W.A. 8912

Introductive Control
When A 472 Among the
Proper NATH WA 8507
For DNS 4872 1271

Phys Pinne the Arman get Bergmanister Berling Ende Speech the Bildnerg Engels Fig. Andr. Line Sarbgen , will calc

PROPOSED WAREHOUSE EXTENSIONS LOT 119 COLLIER ROAD BASSENDEAN WARRING

SITE PLAN FIRE UN DRANT UN GEREEL LA LOUI

or present in term of it. FS01

Addition 1994 Addition 1998

Secretary

EXISTING FACTORY COMPLEX

SPACES OF THE PART AND

witte . 1 Sunsace GHANCY.

2012. DOOUD

Janney: 4. Browery

(Factory

- ANANGY 3 SUBWAY

2006

mumma TENNACY: 5

15/07/10

1987

SITE PLAN

44 750

ACRES CO BOAL

Attachment: III.

Town Bassendean - Proposed LOT 119 WAREHOUSE EXTENSIONS FS01:

Site Plan Approval extract (20 SEP 2017). Extract Details referenced to assess number of Car parking spaces required against each building or Tenancy use involved. (Attached Copy WAREHOUSE EXTENSIONS FS01 Extract - 20 September 2017)

Attachment: IV.

CPS Calculation Schedule No. 1: Lot 119 Development Additions Car Parking Spaces -

Tenancy # Date			Occupier	Use Involved	Land Area	CPS	
•	2.	1987.	NC Reid / S	$200 M^2$	10	(Lot initial 77 CPS)	
•	1.	1998/2008.	Catalano - Factory Complex - addition,		2,266 m ² ,-	48	Staff (48-62).
0	5.	2006.	Snapes Removals - Addition		1,576 m ² ,	28	12+16 Equiv CPS
Subsequent Addition Uses Car Parking Spaces: Margin + 7 CPS						86	77+16 Equiv = 93
•	3.	15/07/2010. Addition - Lunch Bar			109 m ² ,	6	WW.
0	2A/4	2012. Addition - Brewery (Office-Factory) (75+886 m²) <u>961 M², 22)</u>					
0	2A/4	2018. Re-Letting (Health Centre/Gymnasium)			961 M ² ,	+26)	(48 CPS)
						134	CPS Shortfall = - 41
TOTAL: FACTORY – OFFICE Area					5,112 m ² ,		
TOTAL: Tenancy's Car & Truck Parking Spaces constructed 280 m ² (+ 16 Space Equiv.)							
TOTAL: Joint Use / Shared Tenancy Space include parking spaces. 5,562 m ²							
TOTAL: Lot 119 Area					10,954 m ²		

Tenancy 1. Catalanos 1998 / 2008 Additions defined Minimum Car Parking Spaces (CPS) comply with Landgate - Type of Property (Office 255 m². – Factory 2011 m²). and TPS 10. Zoning - General Industry, as 48 of the Notified as 93 CPS in the Maru 2006 Tenancy # 5. Addition Site Plan FS01. 28/11/2006. Notified as Equivalent (Truck Parking) 16 Car Spaces, with substantial parking Space minimal conflict existed, at the time, in the principal hours or peak demand of the aggregated buildings activity uses on site.

Tenancy 5. - Snapes Removals addition TPS 10 Office - Warehouse 1,576 m², 2006 require 28 Minimum CPS. The T. # 5. Minimum CPS appear satisfied with a Lot 119 allocation of 12 constructed <u>plus</u> common land space offset for Truck Parking equivalent of 16 (3.0 X 5.8) CPS. reducing the Lot adequacy of Common Area Vehicular maneuvering by some 280 m².

Tenancy # 5. Snapes and Catalanos # 1. (28+48) = 76 minimum credited CPS as the underwrite for a reconfigured aggregated 2011 Gross Rental Valuation assessment. (Ref. Valuer General - Phil Chinnery Oct. 16. 2012).

The subsequent # 301 reconfigured 2011 Gross Rental Values absorbed and subverted the + 7 minimum CPS available for further Additions development as stand-alone Rateable Land with requirement of 48 Credited, as a shortfall of - 41 CPS.


The Preliminary CPS Assessment above discloses, that, if a "Health Centre / Gymnasium use is Incorporated to Lot 119 Use and Approved into the existing Multiple Tenancy, the Minimum CPS required will increase to 134, thereby increasing existing shortfall of - 15 CPS to a Joint Lot 119, "Adjoining Business Use total required CPS minimum shortfall at - 41 CPS.


[&]quot;Subway (Lunchbar 5 - CPS) 109 m² 15/07/2010" and


[&]quot;Tenancy # 4. /# 2. Brewery (Factory 21 - CPS) 961 m². 2012" plus


[&]quot;Re-Leasing Tenancy # 2. To Senses (Office 10 - CPS) 200 m².2017".

[&]quot;Releasing Tenancy # 4. /# 2. (Health Centre / Gymnasium 48 CPS) 961 m² as an application approval compounds the Credit shortfall further for Lessees Business Activity Use up at - 41 CPS.









Cameron Hartley

From:

Nick Catalano <nick.catalano@catalanos.net.au>

Sent:

Wednesday, 24 January 2018 11:20 AM

T_,o:

chartley@bassendean.wa.gov.au

Cc:

Robert Suann

Subject:

Parking shortage 301 Collier Road.

Attachments:

image001.jpg; image002.jpg; Front n rear cars parked.pdf; Wharehouse Advert.pdf;

Land lord's notice.pdf

Follow Up Flag:

Follow up

Flag Status:

Flagged

Hi Cameron,

Excuse me for further communication and these attachments but I just could not contain myself with the parking frustration this morning.

Please find attached -:

Photos of our front and rear car parks this morning. At that time there was not a single parking bay for our customers and as I e-mail (10.53am) I notice more and more visitors coming to Senses next door and I expect they will be here most of the day if not all day.

Real Estate advert for the application in question dated 22/1/2017 advising zero parking bays but ample parking on site.

Landlord notice on one of our utes that couldn't find parking but was parked in a safe spot in front of the advertised premises.

Hope this assist you with processing the application in question.

Regards,

Nick Catalano

Managing Director



Head office | 301 Collier Road, Bassendean WA 6054 | t: (08) 9378 0900 | 0413 431 831 | f: (08) 9379 3055 |

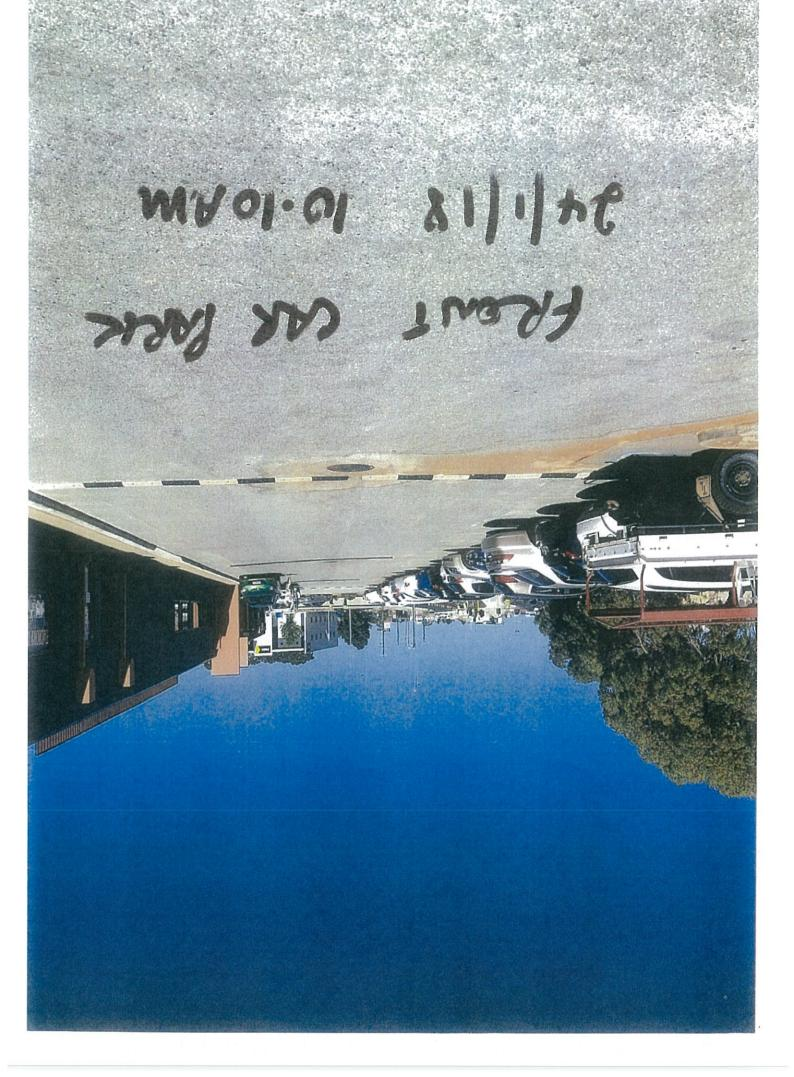
Catalano's Seafood | Bassendean | Garden City | Morley Galleria | Karrinyup | Sister SIGA Joondalup | Waterford SIGA | Whitfords

www.catalanos.net.au

>*##**

Please consider the environment before printing this e-mail.

Disclaimer - This message (and any attachments to this e-mail) may contain privileged and confidential information intended only for the use of the addressee named above. If you are not the intended recipient of this message you are hereby notified that any use, dissemination, distribution or reproduction of this message is prohibited. If you have received this message in error, please notify Catalano's immediately. Any views expressed in this message are those of the individual sender and may not necessarily reflect the views of Catalano's. Catalano's accepts no responsibility for any viruses this e-mail may contain. This notice should not be removed.








301 Collier Road, Bassendean WA

🛅 Industrial / Warehouse 🛴 961m²



OFFICE / **WAREHOUSE ON** THE BUSY COLLIER **ROAD***

Enquire about a commercial loan

Colliers International is delighted to present to the market 301 Collier Road, Bassendean for lease.

The property is located 10kms from the Perth CBD and 5kms to the International Airport, plus convenient access to Tonkin Highway, with over 7,500 vehicles passing the site on a daily basis which will suit the requirements of a variety of industrial tenants.

Key Features -

- Warehouse area 886 sqm
- Office area 75 sqm
- High truss
- Ample parking on site

\$86,490 per annum plus GST and outgoings. -\$90.00/m²

For more detail or to arrange an inspection, please contact the listing agents be...

Property Highlights

Floor area 961m²

Property ID 10883164

Category

Industrial / Warehouse

Land area 961m2

Parking 0 x Onsite parking

Last updated 19 Jan 2018

NOTICE TO VEHICLE OWNERS

YOU ARE PARKED IN A NON PARKING AREA.
PLEASE DO NOT PARK HERE IN FUTURE.

0488 920 777

This email has been scanned by the Symantec Email Security.cloud service. For more information please visit http://www.symanteccloud.com



Town of Bassendean Appointed Officers and Elected Councilors 48 Old Perth Road, BASSENDEAN WA 6054 19 January 2018

Document # ILET-13226618
Date: 19.01.2018
Officer: BOB JARVIS

File. DABC/BDVAPPS/2017-160

RE: Private Recreation Use Re-Lease, Application Objection - # 301 Collier Road Premises Tenancy #2. / 4. — Health Centre/Gymnasium - 961 m²

In October 1998 Catalano Seafoods was encouraged, in support of maximising the Fresh Fish yield of the Western Australian Fishing Industry's live catch, to relocate as a Tenant into the 1987 established Seafood Processing Office - Factory Complex located at 301 Collier Road Bassendean. As Major Lessee their operation has continued with the likelihood of 48 to 62 employees being at the Complex during principal hours.

Over that time the 1987 Complex has had at least four (4) Building Development Additions with no increase in accredited Car Parking Spaces (CPS). Nor has the Industrial Office – Factory, as Rateable land, progressed to Built Strata Status with designated Portion Lots. This, without precedent since 2012 circumstance, coupled with application of an incorrect Aggregated Multiple Use Gross Rental Value Land Rates has contributed to substantial increased Joint Use conflict and established detriment to Business Activity with the possibility of Business failure.

This TPS 10. - 5.7.2.4 Joint Use of Parking Facilities Objection Notice is lodged with the plea to The Town of Bassendean Development Services Planning Department should the Health Centre / Gymnasium use be supported Lot 119 CPS shortfall will blow out a further 26 CPS to minus – 48 CPS.

Therefore, to "Rely on information such as obtained from the Land Owner / Lessor", without a full LGA compliance audit of the Aggregated Rateable Land Gross Rental Re-Valuation under Gross Rental Value — Valuation Policy 3.107" Council is exposed to a major Miscalculation Flaw and Prime error with the real prospect of an Established Business failure?

Yours Sincerely

Nick Catalano

Managing Director

Catalano Seafoods

Attached:

Private Recreation Use Re-Lease, Application Objection - # 301 Collier Road Complex





Town of Bassendean

Document #: IPA-13266118
Date: 22.01.2018
Officer: BOB JARVIS

e: DABC/BDVAPPS/2017-160

Appointed Officers and Elected Councilors 48 Old Perth Road, BASSENDEAN WA 6054 22 January 2018

Dear Mayor:

Cr Renée McLennan.

RE: Portion of a Lot - Private Recreation Use Re-Lease, Application Objection - # 301 Collier Road Premises Tenancy #2. / 4. – Health Centre/Gymnasium - 961 m²

Further to registration of the above, "Joint Portion of a Lot Use Objection" 19 January 2018, Catalano Seafoods Management Team Invite you, Cr Renée McLennan – Mayor, the Chief Executive Officer - Bob Jarvis and any of the other Town Councillors to inspect our Premises and share with us our concern to the substantial increased Joint Use conflict and established detriment to Business Activity associated with the effect on profitability of our Business.

We understand that currently The Town of Bassendean has some 84 Industrial - General Industry Properties advertised as available?

Please contact Mr. Nick Catalano to arrange an inspection time.

Yours Sincerely

Nick Catalano Managing Director Catalano Seafoods





Town of Bassendean 48 Old Perth Road, BASSENDEAN WA 6054 5 February 2018

Attention: Planning Officer Development Services, Cameron Hartley. RE 2017-160 - 301 Collier Road - Application for Development Approval

RE: Application Objection -

301 Collier Road Premises Tenancy #2. / 4. - Health Centre/Gymnasium - 961 m²

Cameron please find response comments to your "Recreation – Private' facility ("Application for Development Approval"?) advice of 8:43 AM 31 January 2018.

Catalano Seafoods comments remain as stated in their original objection lodged with Town of Bassendean on 18 January 2018.

Based upon Bassendean TPS 10. - 5.7.2.1 Car Parking General Table 2, Current Business Activities use on-site and applied minimum Car Parking assessment at the time of Lot 119, 1998 - 2006 occupations, discloses a <u>Margin of + 7 CPS, whereas after the 2010 - 12 Brewery (Factory/Office) occupations Site shortfall became - 22 CPS.</u>

Existing 5 / 6? Tenancy Development Approval Uses over time have contributed to a substantial increased car parking conflict and established detriment to Catalano Seafoods Business Activity, since 2012.

Should the 'Recreation Private' - Change of Use - Health Centre / Gymnasium 'Development Approval Use be applied Lot 119 CPS shortfall will blow out a further 26 to - 48 CPS.

Any Joint Use Parking contingent likelihood, being at the Seafoods Factory Complex site during principal hours from 5:00 am to 5:00pm six (6) days, Saturday to Friday, is 48 to 62 employees.

To this end, "RE 2017-160 - 301 Collier Road - Application for Development Approval". Comments on the above as to what extent these address your concerns is to confirm:

'If the Town of Bassendean allows this application for Development Change of Use to proceed, then it will only compound the existing increased car parking conflict, expand the aggregated Lot 119 Gross Rental Value error, for a portion of a Lot, and add further detriment to Catalano Seafoods Business Activity in the future'.

Yours Sincerely

Nick Catalano Managing Director Catalano Seafoods

THE THE THE

Cameron Hartley

From:

Nick Catalano <nick.catalano@catalanos.net.au>

Sent:

Tuesday, 13 March 2018 8:13 AM

To:

Cameron Hartley

Cc:

Robert Suann; Paul Catalano

Subject:

RE: 301 Collier Road Bassendean - Application for Development Approval - Change

of Use

Attachments:

image003.jpg; image004.jpg; image005.jpg; image006.jpg; IMG 0527.jpg; IMG

0502.jpg; IMG_0442.jpg; IMG_0439.jpg; IMG_0554.jpg

Hi Cameron,

Thank you you're e-mail and update.

Unfortunately Robert is away until 22nd March and so therefore we will not be able to make a deputation at the briefing session. In saying that I will be available for the Councillors site visit 20th March.

Just to keep you further informed please find attached some more parking photos taken 1st 2nd, 22nd, 27th February and 8th March. The parking dilemma is mainly due to Senses' (office next door) visitors utilising our parking bays and staying for most of the day.

Thank you for your assistance thus far.

Regards,

Nick Catalano Managing Director



Head office | 301 Collier Road, Bassendean WA 6054 | t: (08) 9378 0900 | 0413 431 831 | f: (08) 9379 3055 |

Catalano's Seafood | Bassendean | Garden City | Morley Galleria | Karrinyup | Sister SIGA Joondalup | Waterford SIGA | Whitfords

www.catalanos.net.au

>***

Please consider the environment before printing this e-mail.

Disclaimer - This message (and any attachments to this e-mail) may contain privileged and confidential information intended only for the use of the addressee named above. If you are not the intended recipient of this message you are hereby notified that any use, dissemination, distribution or reproduction of this message is prohibited. If you have received this message in error, please notify Catalano's immediately. Any views expressed in this message are those of the individual sender and may not necessarily reflect the views of Catalano's. Catalano's accepts no responsibility for any viruses this e-mail may contain. This notice should not be removed.

From: Cameron Hartley [mailto:chartley@bassendean.wa.gov.au]

Sent: Thursday, 8 March 2018 3:01 PM

To: Robert Suann < robert.suann@wanet.com.au>; Nick Catalano < nick.catalano@catalanos.net.au> Subject: 301 Collier Road Bassendean - Application for Development Approval - Change of Use

Good afternoon Robert and Nick,

This is a courtesy email to inform you that the above application is headed to the next available council meeting, being 27 March 2018.

Prior to the determination being made, the Town runs a briefing session which occurs a week before the council meeting date, on the evening of 20 March 2018. The purpose of this meeting is to allow any affected parties to provide their point of view for the application and to have the councillors receive a briefing on the application.

I will provide you with further information, including times of a site visit to be undertaken by staff and councillors in the next week or so.

In the meantime, I would recommend you consider whether you wish to make a deputation or not at this briefing session and if so please inform me so that I can make appropriate arrangements with the Town's Council Support

Furthermore, if you do wish to meet councillors on site please ensure you are available from 5pm on Tuesday 20 March.

Kind regards,


Cameron Hartley Planning Officer **Development Services**



9377 8098



mail@bassendean.wa.gov.au









Please consider the environment before printing this e-mail


The contents of this email and any attachments are intended solely for the named recipient(s), and may be of a confidential nature. If you are not the intended recipient, any use, disclosure, retransmission, publication or copying of any part of this email or its attachments is unauthorised. The views expressed in this email are those of the author, and do not represent those of the Town of Bassendean unless this is clearly indicated. If you are not the intended recipient, please inform the sender and delete the email and its attachments. While the Town of Bassendean endeavours to ensure that it operates a virus free environment, this cannot be guaranteed and accepts no liability for any interference or damage from a virus that may be attached to an email.

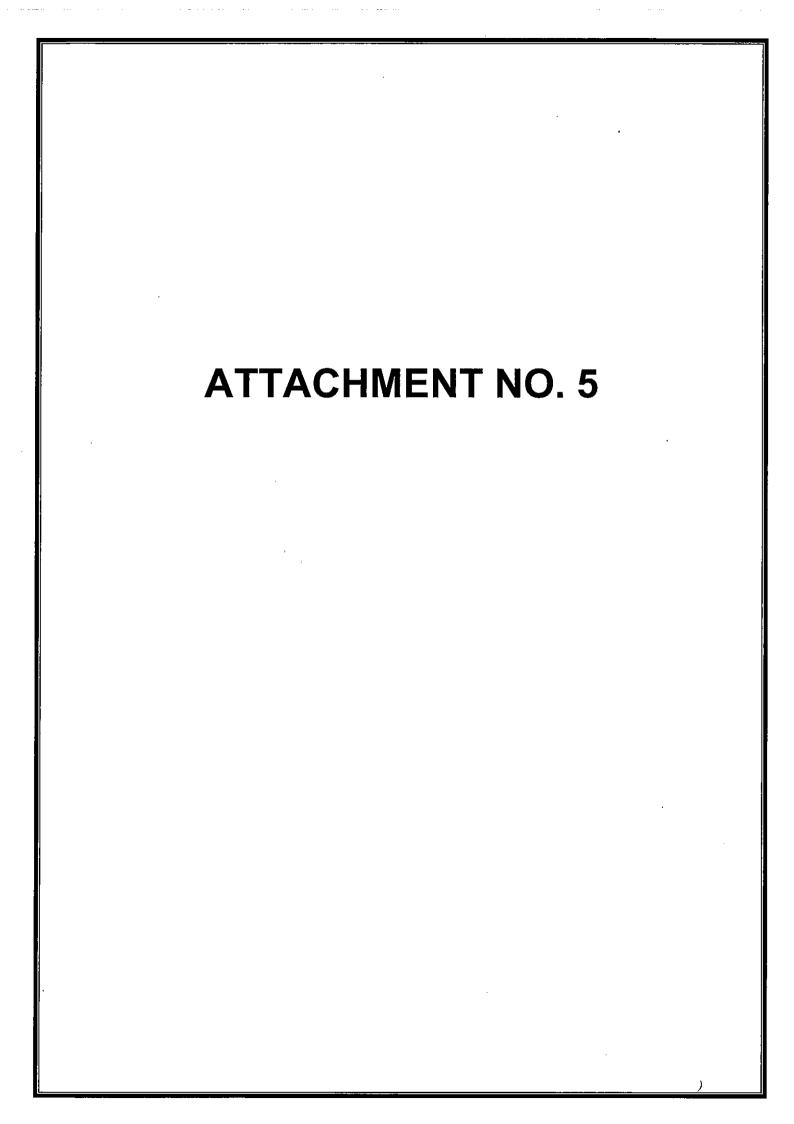














LG Ref: DAP Ref: Enquiries: 2017-087 DAP/17/01224 (08) 6551 9919

Mr Marc Re Planning Solutions

Dear Mr Re

METRO CENTRAL JDAP - TOWN OF BASSENDEAN - DAP APPLICATION - 2017-087 - DETERMINATION

Property Location:	Lot 3 (Unit 3 335) Collier Road, Bassendean
Application Details:	Use and Development of a Convenience Store

Thank you for your Form 1 Development Assessment Panel (DAP) application and plans submitted to the Town of Bassendean on 23 May 2017 for the above-mentioned development.

This application was considered by the Metro Central JDAP at its meeting held on 21 August 2017, where in accordance with the provisions of the Town of Bassendean Local Planning Scheme No.10, it was resolved to **approve** the application as per the attached notice of determination.

Should the applicant not be satisfied by this decision, an application may be made to amend or cancel this planning approval in accordance with regulation 17 and 17A of the *Planning and Development (Development Assessment Panels) Regulations 2011.*

Please also be advised that there is a right of review by the State Administrative Tribunal in accordance with Part 14 of the *Planning and Development Act 2005*. Such an application must be made within 28 days of the determination, in accordance with the *State Administrative Tribunal Act 2004*.

Should you have any queries with respect to the conditions of approval, please contact Mr Dylan Stokes on behalf of the Town of Bassendean on 9377 8098.

Yours sincerely,

DAP Secretariat

23 August 2017

Encl.

DAP Determination Notice

Approved plans

Cc:

Mr Dylan Stokes Town of Bassendean





Planning and Development Act 2005

Town of Bassendean Local Planning Scheme No.10

Metro Central Joint Development Assessment Panel

Determination on Development Assessment Panel Application for Planning Approval

Property Location: Lot 3 (Unit 3 335) Collier Road, Bassendean Application Details: Use and Development of a Convenience Store

In accordance with regulation 8 of the Planning and Development (Development Assessment Panels) Regulations 2011, the above application for planning approval was granted on 21 August 2017, subject to the following:

Approve DAP Application reference DAP/17/01224 and accompanying plans:

Dwg No.	Drawing Name	Rev No.	Dwg Date
SK10	Site Plan – Car Bays	В	11 July 2017
SK08	Elevations	С	11 July 2017
T17.041.sk01b	Austroads 2013 – 19.0m Semitrailer	N/A	17 May 2017
T17.041.sk02b	Austroads 2013 – 8.8m Service Vehicle (Left turn into the site from Collier Road, accessing the fill point and right turn out onto Fairford Street)	N/A	17 May 2017
T17.041.sk03b	Austroads 2013 — 8.8m Service Vehicle (Exit the loading bay in forward gear and right turn out onto Fairford Street)	N/A	17 May 2017
T17.041.sk04b	Austroads 2013 – B99 Car (Entry from Fairford Street)	N/A	17 May 2017
T17.041.sk05b	Austroads 2013 – B99 Car (Exit to Fairford Street)	N/A	17 May 2017
Town of Bassendean Right Turn from Collier Road	19m Semitraller – Right hand	N/A	17 May 2017

In accordance with Clause 68 of the Planning and Development (Local Planning Schemes) Regulations 2015 and the provisions of the Town of Bassendean Local Planning Scheme No. 10 subject to the following conditions as follows:

This approval is for the use of the building as a Convenience Store only. Any alternative use of the premises will require the submission of an application to the Town for a change of use.



- Revised drawings shall be submitted in conjunction with the application for a building permit and such drawings shall demonstrate:
 - a. A reduced height to Price Board sign from 7m to a maximum height of 6m.
 - b. The bin area is to be masonry in construction and equipped with a hose cock. The floor must be graded to a floor waste and connected to sewer.
 - c. A replacement crossover to Fairford Street incorporating a 5m turning radius for both the crossover wings.
 - d. The median strip on Collier Road is to be modified to be flush for a length of 10m as shown on the approved turning template to allow fuel vehicles to turn right from Collier Road and adequately enter the site.
 - Details of a sign to be added inside the lot adjoining the Fairford Street crossover preventing fuel vehicles from entering the site from Fairford Street.
 - f. Increase the length of car bay 2 to 5.9m whilst maintaining a car bay length of 6.2m for bay 1 and 3.
- 3. The applicant is responsible for all costs and works associated with modifying the kerbed median strip within Fairford Street and to the modification of the median strip within Collier Road. The works are to be completed to the satisfaction of the Western Australian Planning Commission and the Town of Bassendean prior to the occupation of the Convenience Store.
- 4. A detailed and professionally prepared landscaping plan being submitted prior to or with the application for a Building Permit for the Town's approval which provides full detail of the scope of works to be undertaken in both the private and public realms adjoining the development site, including:
 - a. All the requirements listed under Local Planning Policy 18 including but not limited to: street frontages, contours, reticulation details, details of ground treatment and a plant legend showing:
 - i. quantity of plants,
 - ii. species name
 - iii. pot size of plants at the time of planting;
 - iv. height at full growth
 - b. Details of the location and type of proposed trees, shrubs, ground cover and lawn areas to be planted;
 - c. All plants to be of low water use;
 - d. Landscaping of the verge area adjacent to the development site, including the provision of 4 substantial street trees (2 x Corymbia Ficifolia to Collier Road and 2 x Eucalyptus Todtiana to Fairford Street) of a minimum 90L pot size in accordance with the Town's adopted Street Tree Master Plan;
 - e. Two additional shade trees located on site or in the verge with a minimum 90L pot size;
 - f. The total number of plants to be planted at a minimum rate of 4 per 1m²; and
 - g. Details of the proposed watering system to ensure the establishment of species and their survival during the hot, dry summer months.
- Landscaping shall be installed and subsequently maintained in accordance with the approved landscaping plan.
- No vehicle used for the delivery of fuel is permitted on site between 7:30am to 9:00am and 2.30pm to 5:00pm on weekdays.
- 7. No products, goods or materials are to be stored outside of the building, unless in a designated area approved by the Town for this purpose.
- 8. Fuel pumps are not permitted to the west side of the westernmost fuel bowser in accordance with the details shown on the approved drawings.
- 9. Separate approval being sought from the Town for any proposed fencing in Strata Lot 3.



- 10. All storm water being contained on site. Details of the method of storm water being submitted for approval in conjunction with the application for a Building Permit.
- 11. The car parking spaces and access ways to be designed and constructed in accordance with Local Planning Policy No. 8 and AS 2890.1 and being maintained thereafter to the Town's satisfaction.
- 12. All building works carried out under this planning approval are required to be contained within the boundaries of the subject lot.
- Any proposed signage not clearly shown on the plans as signage is subject to a separate development application.
- 14. Prior to the issue of a building permit, a development bond for the sum of \$42,000 being lodged with the Town to ensure the satisfactory completion of all works associated with landscaping, car parking, access ways, screen walls, and other associated works.
- 15. The incorporation of public art into the proposed development or a cash-in-lieu payment of \$21,000 (one per cent of development cost) in accordance with the Town's adopted Local Planning Policy No. 15 'Percent for Art Policy'. Detailed arrangements and agreement with respect to art to be provided on-site with a bond being provided to the Town for the full cost of the art or alternatively payment of the required fee shall be made prior to or in conjunction with the application for a Building Permit.
- 16. The building hereby approved shall not be occupied until all of the conditions of development approval have been complied with to the satisfaction of the Town, unless the applicant has entered into an agreement with the Town to comply with those conditions within a specified period.

Advice Notes

- 1. The issue of a Building Permit is required prior to the commencement of any on-site works.
- Modifications or works done to the existing crossovers in the verge will require approval
 from the Town's Asset Services. The applicant is to notify the Town's Asset Services
 department and gain all necessary approvals prior to commencing construction in the
 verge.
- 3. Regarding the proposed modifications to the median strip to Collier Road, the applicant is to ensure that all necessary approvals as required have been provided by the Western Australian Planning Commission.
- 4. Any development on the site is required to comply with the relevant Sub-surface Management Plan as found in the Mandatory Auditors Report by the Australian Environmental Auditors released on 26 June 2014. The management plan should include a safe and compliant method of installing the underground fuel tanks.
- 5. Any development on the site is required to comply with the relevant Sub-surface Management Plan as found in the Mandatory Auditors Report by the Australian Environmental Auditors released on 26 June 2014.



- In regards the modification of the median strip on Fairford Street, the applicant is advised that:
 - a. The length (L) of the splitter strip at the intersection of Fairford Street and Collier Road shall be minimum 10m in length as determined from Austroads - Guide to Road Design Part 4A (Oct, 2009) Section 6.2.2. Table 6.2.
 - All associated linemarking shall be approved by MRWA and cost shall be borne by the developer.
 - All construction works within the road reserve (central median strip) shall be at developers cost and to the Town of Bassendean specifications and satisfaction.
 - d. Asphalt shall be installed where the strip was, additional hatch linemarking (where the strip was) shall be installed.
- 7. The applicant is advised that they must submit an Application for Approval to Establish or Alter a Food Business, together with the required plans and prescribed fee to the Health Department at the Town of Bassendean. The plans must include details such as:
 - a. Finishes of all walls, floors and ceilings;
 - b. Position and type of fixtures and fittings; and
 - Location of sanitary conveniences, ventilating systems, grease trap and bin storage.
- 8. The applicant is advised to obtain approval from the Department of Mines and Petroleum for the storage of Chemicals/dangerous goods in accordance with the Dangerous Goods Safety Regulations 2007 and Dangerous Goods Safety Act 2004.
- 9. All fuels, oils and other liquids shall be appropriately stored within a bunded and covered area capable of trapping any discharges. The application is to comply with the requirements of the Environmental Protection (Unauthorised Discharges) Regulations 2004. The applicant shall give consideration to the proximity/location of on-site storm water drains and soak wells to areas where spillage of fuel may occur.
- Any existing on-site effluent disposal system (septic tanks and leach drains/soak wells
 on the site shall be decommissioned in accordance with the Health (Treatment of
 Sewage and Disposal of Effluent and Liquid Waste) Regulations 1974.

The applicant is advised that noise generated by activities on site shall not exceed the levels as set under the Environmental Protection (Noise) Regulations 1997. All development works are to be carried out in accordance with control of noise practices set out in Section 6 of AS 2436-1981 or the equivalent current Australian Standard. No works shall commence prior to 7am.

Where an approval has so lapsed, no development shall be carried out without further approval having first been sought and obtained, unless the applicant has applied and obtained Development Assessment Panel approval to extend the approval term under regulation 17(1)(a) of the *Planning and Development (Development Assessment Panels) Regulations* 2011.

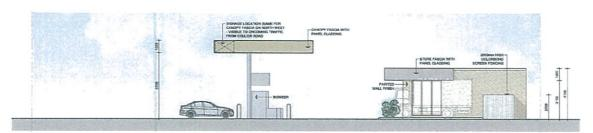


PROPOSED SOUTH EASTERN ELEVATION (COLLIER ROAD)

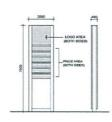
DEVELOPMENT ASSESSMENT PANEL

APPROVED

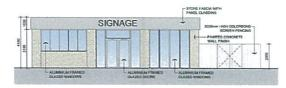
21-Aug-2017



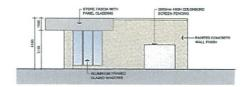
PROPOSED NORTH EASTERN ELEVATION (FAIRFORD ROAD) SCALE 1:100



PROPOSED ILLUMINATED PYLON SIGNAGE SCALE 1:100



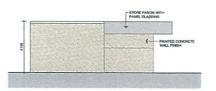
SOUTH EASTERN BUILDING ELEVATION (FRONT) SCALE 1:100



NORTH EASTERN BUILDING ELEVATION (SIDE) SCALE 1:100



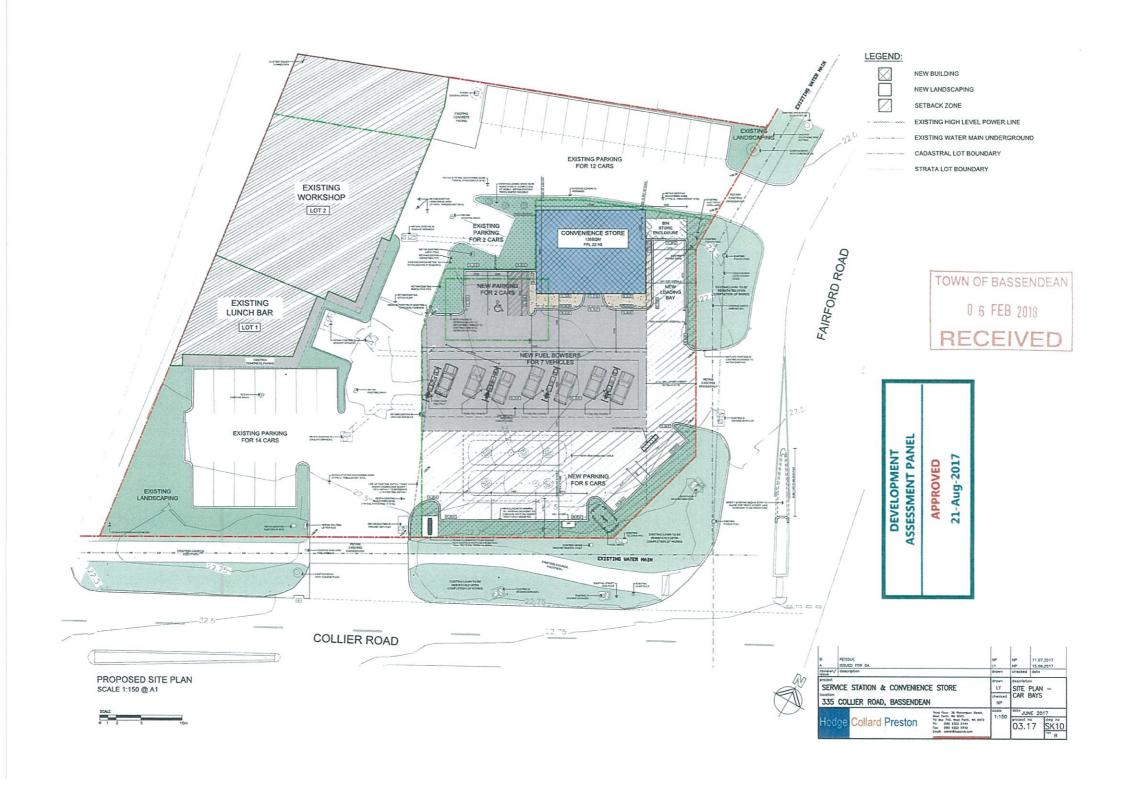
NORTH WESTERN BUILDING ELEVATION (REAR) SCALE 1:100



SOUTH WESTERN BUILDING ELEVATION (SIDE)



C B	ROSSLED POR DA DA DA Datrimonon		LY 127 80	MP MP NP	11.07.2017 17.05.2017 12.04.2017
revision/	description		drown	checked	dete
SERVICE STATION & CONVENIENCE STORE			LY	description ELEVATIONS	
335 COLLIER ROAD, BASSENDEAN		shecked NP			
	COLLIER ROAD, BASSENDE	W	NP		
	COLLIER ROAD, BASSENDE	Third Place, 26 Reference Street,	NP scole 1:100	dale 12.	04.2017



APPROVED

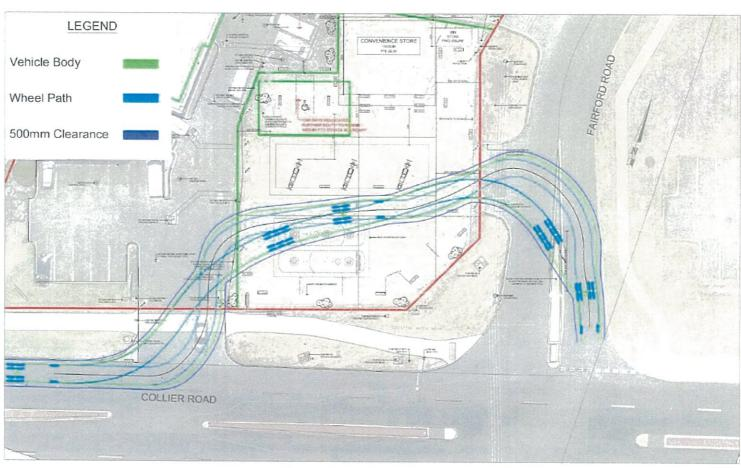
21-Aug-2017

TOWN OF BASSENDEAN

0 6 FEB 2018

RECEIVED

Figure 4: Fuel tanker turn path analysis



335 Collier Rd, Bassendean

Austroads 2013 - 19.0m Semitrailer

Left turn into the site from Collier Road, accessing the fill point and right turn out onto Fairford Street

t17.041.sk01b 17/05/2017



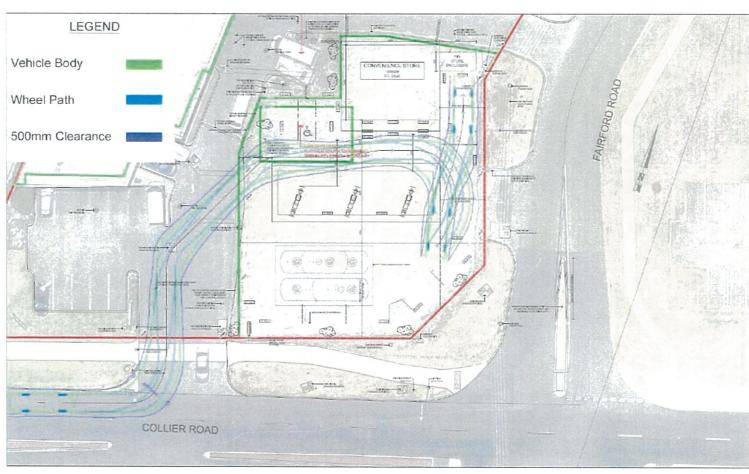
DEVELOPMENT
ASSESSMENT PANEL

APPROVED

21-Aug-2017



Figure 5: 8.8m service vehicle accessing the site from Collier Road



335 Collier Rd, Bassendean

Austroads 2013 - 8.8m Service vehicle

Left turn into the site from Collier Road and accessing the loading bay in reverse gear

t17.041.sk02b 17/05/2017



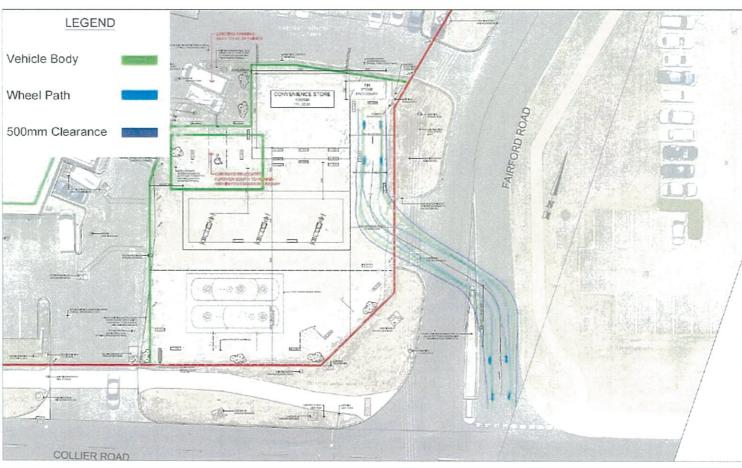
DEVELOPMENT
ASSESSMENT PANEL

APPROVED

21-Aug-2017

Figure 6: 8.8m service vehicle exiting the site onto Fairford Street





335 Collier Rd, Bassendean

Austroads 2013 - 8.8m Service vehicle

Exit the loading bay in forward gear and right turn out onto Fairford Street

t17.041.sk03b 17/05/2017





APPROVED

21-Aug-2017

TOWN OF BASSENDEAN

0 6 FEB 2018

RECEIVED

Figure 7: Turn path analysis for a B99 Car bowser from Fairford Street Accessing the easternmost

LEGEND Vehicle Body Wheel Path CONVENENCE STORE FAIRFORD ROAD 500mm Clearance t join 1000 ... COLLIER ROAD

335 Collier Rd, Bassendean

Austroads 2013 - B99 Car

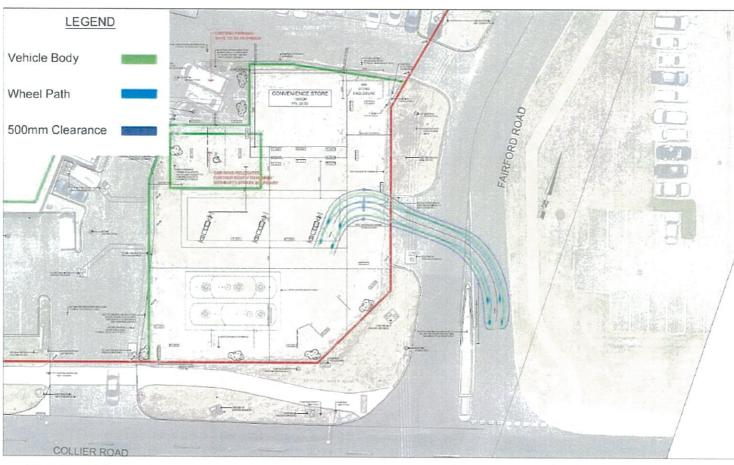
Entry from Fairford Road

t17.041.sk04 17/05/2017





Figure 8: Turn path analysis for a B99 Car Street Exiting the site onto Fairford



335 Collier Rd, Bassendean

Austroads 2013 - B99 Car

Exit to Fairford Road

t17.041.sk05 17/05/2017 Scale: 1:250 @ A3

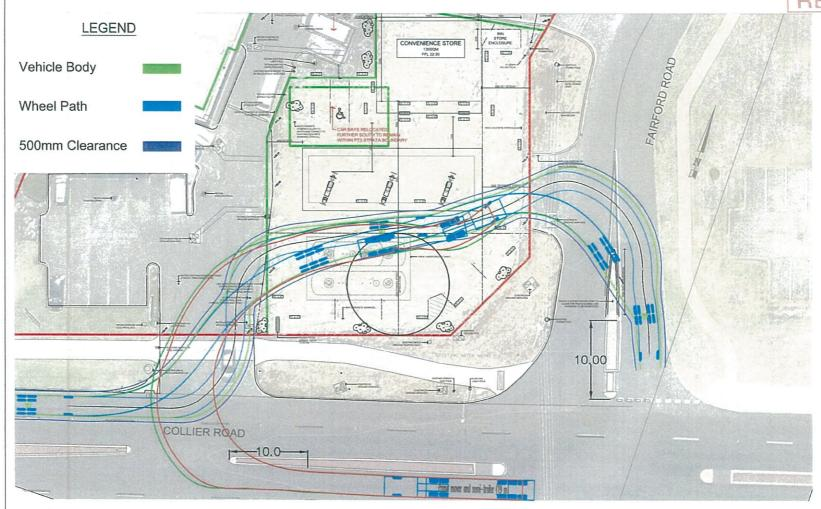


DEVELOPMENT
ASSESSMENT PANEL
APPROVED
21-Aug-2017

TOWN OF BASSENDEAN

0 6 FEB 2018

RECEIVED



335 Collier Rd, Bassendean

Vehicle Maneuvering Plan - 19m Semitrailer - Right hand turn (red) into the site from Collier Road

17/05/2017



Form 1 - Responsible Authority Report (Regulation 12)

Dronorty Longton	Lat 105 (No. 2/235) Calliar Book Bassandoon			
Property Location: Development Description:	Lot 125 (No. 3/335) Collier Road, Bassendean Proposed Convenience Store			
DAP Name:	Metropolitan Central JDAP			
Applicant:	Planning Solutions			
Owner:	Amtank PTY LTD			
Value of Development:	\$2.1 million			
LG Reference:	DABC/BDVAPPS/2017-087			
Responsible Authority:	Town of Bassendean			
Authorising Officer:	Dylan Stokes, Planning Officer			
Department of Planning File No:	DAP/17/01224			
Report Due Date:	8 August 2017			
Application Receipt Date:	25 May 2017			
Application Process Days:	75 days			
Attachment(s):	Applicant's Development Application Report prepared by Planning Solutions submitted on 24 May 2017.			
	Final set of plans dated 12 July 201 (Amendments made to plans that differ from plans incorporated as part of Planning Solutions initial report)			
	Correspondence on behalf of the Department of Planning dated 3 July 2017.			
	Correspondence on behalf of the Department of Environment Regulation dated 28 June 2017.			
	5. Town of Bassendean Local Planning policies:			
	 i. No. 6 — Industrial Zones Development Guidelines; ii. No. 8 — Parking Specifications; iii. No. 15 — Percent for Art Policy; iv. No. 16 — Control of Advertisements under the Local Planning Scheme No. 10; and v. No. 18 — Landscaping with Local Plants. 			
	Turning template showing a right hand turn for 19m fuel vehicles from Collier Road prepared by the Town.			

Officer Recommendation:

That the Metropolitan Central JDAP resolves to:

Approve DAP Application reference DAP/17/01224 and accompanying plans:

Dwg No.	Drawing Name	Rev No.	Dwg Date
SK10	Site Plan - Car Bays	В	11 July 2017
SK08	Elevations	С	11 July 2017
T17.041.sk01b	Austroads 2013 – 19.0m Semitrailer	N/A	19 June 2017
T17.041.sk02b	Austroads 2013 – 8.8m Service Vehicle (Left turn into the site from Collier Road, accessing the fill point and right turn out onto Fairford Street)	N/A	19 June 2017
T17.041.sk03b	Austroads 2013 – 8.8m Service Vehicle (Exit the loading bay in forward gear and right turn out onto Fairford Street)	N/A	19 June 2017
T17.041.sk04b	Austroads 2013 – B99 Car (Entry from Fairford Street)	N/A	19 June 2017
T17.041.sk05b	Austroads 2013 – B99 Car (Exit to Fairford Street)	N/A	19 June 2017
Town of Bassendean Right Turn from Collier Road		N/A	19 June 2017

In accordance with Clause 68 of the Planning and Development (Local Planning Schemes) Regulations 2015 subject to the following conditions as follows:

- This approval is for the use of the building as a Convenience Store only. Any alternative
 use of the premises will require the submission of an application to the Town for a change
 of use.
- 2. Revised drawings shall be submitted in conjunction with the application for a building permit and such drawings shall demonstrate:
 - a. A reduced height to Price Board sign from 7m to a maximum height of 6m.
 - b. The bin area is to be masonry in construction and equipped with a hose cock. The floor must be graded to a floor waste and connected to sewer.
 - A replacement crossover to Fairford Street incorporating a 5m turning radius for both the crossover wings.
 - d. The median strip on Collier Road is to be modified to be flush for a length of 10m as shown on the approved turning template to allow fuel vehicles to turn right from Collier Road and adequately enter the site.
 - e. Details of a sign to be added inside the lot adjoining the Fairford Street crossover preventing fuel vehicles from entering the site from Fairford Street.
 - f. Increase the length of car bay 2 to 5.9m whilst maintaining a car bay length of 6.2m for bay 1 and 3.
- 3. The applicant is responsible for all costs and works associated with modifying the kerbed median strip within Fairford Street and to the modification of the median strip within Collier Road. The works are to be completed to the satisfaction of the Western Australian Planning Commission and the Town of Bassendean prior to the occupation of the Convenience Store.

- 4. A detailed and professionally prepared landscaping plan being submitted prior to or with the application for a Building Permit for the Town's approval which provides full detail of the scope of works to be undertaken in both the private and public realms adjoining the development site, including:
 - a. All the requirements listed under Local Planning Policy 18 including but not limited to: street frontages, contours, reticulation details, details of ground treatment and a plant legend showing:
 - i. quantity of plants,
 - ii. species name
 - iii. pot size of plants at the time of planting;
 - iv. height at full growth
 - b. Details of the location and type of proposed trees, shrubs, ground cover and lawn areas to be planted;
 - c. All plants to be of low water use;
 - d. Landscaping of the verge area adjacent to the development site, including the provision of 4 substantial street trees (2 x Corymbia Ficifolia to Collier Road and 2 x Eucalyptus Todtiana to Fairford Street) of a minimum 90L pot size in accordance with the Town's adopted Street Tree Master Plan;
 - e. Two additional shade trees located on site or in the verge with a minimum 90L pot size;
 - f. The total number of plants to be planted at a minimum rate of 4 per 1m²; and
 - g. Details of the proposed watering system to ensure the establishment of species and their survival during the hot, dry summer months.
- 5. Landscaping shall be installed and subsequently maintained in accordance with the approved landscaping plan.
- 6. No vehicle used for the delivery of fuel is permitted on site between 7:00am to 9:00am and 3:00pm to 7:00pm on weekdays.
- 7. No products, goods or materials are to be stored outside of the building, unless in a designated area approved by the Town for this purpose.
- 8. Fuel pumps are not permitted to the west side of the westernmost fuel bowser in accordance with the details shown on the approved drawings.
- 9. Separate approval being sought from the Town for any proposed fencing in Strata Lot 3.
- 10. All storm water being contained on site. Details of the method of storm water being submitted for approval in conjunction with the application for a Building Permit.
- 11. The car parking spaces and access ways to be designed and constructed in accordance with Local Planning Policy No. 8 and AS 2890.1 and being maintained thereafter to the Town's satisfaction.
- 12. All building works carried out under this planning approval are required to be contained within the boundaries of the subject lot.
- 13. Any proposed signage not clearly shown on the plans as signage is subject to a separate development application.
- 14. Prior to the issue of a building permit, a development bond for the sum of \$42,000 being lodged with the Town to ensure the satisfactory completion of all works associated with landscaping, car parking, access ways, screen walls, and other associated works.

- 15. The incorporation of public art into the proposed development or a cash-in-lieu payment of \$21,000 (one per cent of development cost) in accordance with the Town's adopted Local Planning Policy No. 15 'Percent for Art Policy'. Detailed arrangements and agreement with respect to art to be provided on-site with a bond being provided to the Town for the full cost of the art or alternatively payment of the required fee shall be made prior to or in conjunction with the application for a Building Permit.
- 16. The building hereby approved shall not be occupied until all of the conditions of development approval have been complied with to the satisfaction of the Town, unless the applicant has entered into an agreement with the Town to comply with those conditions within a specified period.

Advice Notes

- 1. The issue of a Building Permit is required prior to the commencement of any on-site works.
- Modifications or works done to the existing crossovers in the verge will require approval
 from the Town's Asset Services. The applicant is to notify the Town's Asset Services
 department and gain all necessary approvals prior to commencing construction in the
 verge.
- 3. Regarding the proposed modifications to the median strip to Collier Road, the applicant is to ensure that all necessary approvals as required have been provided by the Western Australian Planning Commission.
- Any development on the site is required to comply with the relevant Sub-surface Management Plan as found in the Mandatory Auditors Report by the Australian Environmental Auditors released on 26 June 2014.
- 5. In regards the modification of the median strip on Fairford Street, the applicant is advised that:
 - a. The length (L) of the splitter strip at the intersection of Fairford Street and Collier Road shall be minimum 10m in length as determined from Austroads - Guide to Road Design Part 4A (Oct, 2009) Section 6.2.2. Table 6.2.
 - All associated line marking shall be approved by MRWA and cost shall be borne by the developer.
 - All construction works within the road reserve (central median strip) shall be at developers cost and to the Town of Bassendean specifications and satisfaction.
 - d. Asphalt shall be installed where the strip was, additional hatch linemarking (where the strip was) shall be installed.
- 6. The applicant is advised that they must submit an Application for Approval to Establish or Alter a Food Business, together with the required plans and prescribed fee to the Health Department at the Town of Bassendean. The plans must include details such as:
 - a. Finishes of all walls, floors and ceilings;
 - b. Position and type of fixtures and fittings; and
 - Location of sanitary conveniences, ventilating systems, grease trap and bin storage.
- 7. The applicant is advised to obtain approval from the Department of Mines and Petroleum for the storage of Chemicals/dangerous goods in accordance with the Dangerous Goods Safety Regulations 2007 and Dangerous Goods Safety Act 2004.

- 8. All fuels, oils and other liquids shall be appropriately stored within a bunded and covered area capable of trapping any discharges. The application is to comply with the requirements of the Environmental Protection (Unauthorised Discharges) Regulations 2004. The applicant shall give consideration to the proximity/location of on-site storm water drains and soak wells to areas where spillage of fuel may occur.
- Any existing on-site effluent disposal system (septic tanks and leach drains/soak wells on the site shall be decommissioned in accordance with the Health (Treatment of Sewage and Disposal of Effluent and Liquid Waste) Regulations 1974.
- 10. The applicant is advised that noise generated by activities on site shall not exceed the levels as set under the Environmental Protection (Noise) Regulations 1997. All development works are to be carried out in accordance with control of noise practices set out in Section 6 of AS 2436-1981 or the equivalent current Australian Standard. No works shall commence prior to 7am.

Details: outline of development application

Insert Zoning MRS:	Industrial
TPS:	General Industry
Insert Use Class:	Convenience Store
Insert Strategy Policy:	Not applicable
Insert Development Scheme:	Town of Bassendean Local Planning Scheme No. 10 (District Zoning Scheme)
Insert Lot Size:	3383m² for entire site, 1177m² for the strata lot
Insert Existing Land Use:	Lunch Bar and Motor Vehicle Repair

The application proposes the development of a 'Convenience Store' in a general industrial area and includes:

- A 135m² retail building;
- 4 petrol bowsers (7 bowser bays) under a fuel canopy;
- Seven (7) dedicated parking bays for staff and customers including a disabled bay and an air and water bay:
- Signage associated with the Convenience Store;
- A proposed bin store with 2m high fencing;
- Modifications of the intersection at Collier Road and Fairford Street:

The Convenience Store will operate 24 hours a day, 7 days a week, will employ 2 staff members on-site at any given time and offer the retail sale of fuel and convenience goods.

Background:

Lot 125 (No. 335) Collier Road encompasses three strata lots. The total lot size is 3383m² split between the three strata lots with an area of 2617m² used as a common property for access, parking and landscaping. The Strata configuration is as follows:

Strata Lot 1 - Existing lunch bar of 147m2

Strata Lot 2 – Existing Factory and Workshop Addition with a combined area of 502m²

Strata Lot 3 – Previously used as a Service station until 2011 upon which the existing service station was demolished and the lot has since remained vacant. The existing strata lot is 1083m²

The proposed Convenience Store falls wholly within Strata Lot 3. There is no reference on the plans or in the report provided by Planning Solutions that the existing parking within the common property area forms part of the assessment. Besides a portion of the common property used for vehicle access to Collier Road, the application has been designed wholly within Strata Lot 3.

No. 335 Collier Road is zoned general industry under the Local Planning Scheme No. 10. The subject lot is adjoined by lots zoned general industry, with fringe light industry uses located to the north and east approximately 250m away and the closest residential lot located to the northeast approximately 350m away.

The subject site is a corner lot that fronts Collier Road to the south and Fairford Street to the east. Collier Road is a dual carriageway that is a Category 2 Other Regional Road (Blue Road) under the Metropolitan Region Scheme and a District Distributor A Road under the Main Roads Functional Road Hierarchy for Western Australia. Collier Road currently carries a weekday traffic flow of approximately 17,200 vehicles. Fairford Street is a single carriageway that terminates at a junction with Collier Road.

Plans for the Tonkin Highway Northlink project were finalised in April 2015. This project proposes large scale upgrades to interchanges along Tonkin Highway and includes upgrades to the interchange at Collier Road. The project will include an upgrade to the Grey Street/Jackson Street intersection with Collier Road approximately 500m to the west of the subject site. However no upgrades will occur at the junction of Fairford Street and Collier Road.

Legislation & policy:

Legislation

- a) Planning & Development Act 2005
- b) Planning and Development (Local Planning Scheme) Regulations 2015
- c) Metropolitan Region Scheme

State Government Policies

- a) State Planning Policy 4.1 State Industrial Buffer Policy
- b) Development Control Policy 5.1 Regional Roads (Vehicular Access)

Local Policies

- a) Town of Bassendean Local Planning Scheme No. 10 including:
 - Clause 1.6: The Aims of the Scheme;
 - Clause 4.2.4: Objectives of the General Industry Zone;
 - Clause 5.7.2: Car parking
 - Clause 9.4: Advertising of Applications
 - Clause 10.1: Consultation with Other Authorities
 - Clause 10.2: Matters to be Considered by Local Government.

Local Planning Scheme No. 10 can be accessed via the following link: http://www.bassendean.wa.gov.au/Profiles/bassendean/Assets/ClientData/Document-Centre/Local Planning Scheme 10 - Gazetted/10-Lps-No10-gazetted.pdf

- b) Local Planning Policies:
 - Local Planning Policy No. 6 Industrial Zones Development Guidelines
 - Local Planning Policy No. 8 Parking Specifications
 - Local Planning Policy No. 15 Percent for Art Policy
 - Local Planning Policy No. 16 Control of Advertisements under the Local Planning Scheme No. 10
 - Local Planning Policy No. 18 Landscaping with Local Plants
- c) Specification for the Construction of Crossovers

Consultation:

Public Consultation

Under the Zoning Table (Table 1) of the Town's Local Planning Scheme, a Convenience Store is a 'D' or discretionary use in the General Industry Zone, which does not generate a need for public advertising of the application.

Consultation with other Agencies or Consultants

The application was referred to the following agencies for comment:

Department of Planning (DoP) – Other Regional Road Reservation

The proposal for a Convenience Store utilises an existing crossover to Collier Road, where the 19m delivery vehicles, 8.8m service vehicles and regular vehicles will enter the site. The Planning and Development Act 2005 – Instrument of Delegation that dictates when a referral is required to the Western Australian Planning Commission relating to development affecting Collier Road. Collier Road is a Category 2 Road and Table 2 of the Instrument of Delegation states that a referral is required when the development application meets certain 'characteristics'. The application met the following characteristics:

- b) Development with potential for a significant increase in traffic on the regional road using any access, either directly or indirectly, onto the road reservation;
- Development which involves the retention of more than one existing access, or additional, relocated or new access between the subject land and the road reservation;
- d) Development, which proposes retention of an existing access between the subject land and the road reservation, where alternative access is or could be made available from side or rear streets or from rights of way;
- f) Development on a lot affected by the regional road reservation where-
 - None of the proposed development is within the regional road reservation; and
 - Has a construction value greater than \$150,000.

A referral response was received by the Department of Planning stating that the Department has no objection to the proposed development, but recommends conditions addressing the following:

- Restrict fuel tanker access to times outside peak hours:
- Reduce the size of the median on Fairford Street to allow for the movement of fuel tankers exiting the site;
- Upgrade the median strips along Collier Road if required, to provide them with mountable edges;
- Take measures to ensure fuel tankers do not attempt to access the site via Fairford Street;
- Consideration should be given to any measures which might be taken to improve safe access for pedestrians and cyclists (particularly crossing Fairford Street to and from the site).

Department of Environmental Regulation (DER) - Contaminated Sites

The subject lot is associated with a Memorial for Lot 3 on Strata Plan 22003 in addition to the common property on the site. Under the Contaminated Sites Act 2003, the site is classified as 'remediated for restricted use.' The requirements under section 58(6)(b) of the Contaminated Sites Act 2003 states the following:

A responsible authority is not to grant approval under a scheme for any proposed development of that land, without seeking, and taking into account, the advice of the CEO as to the suitability of the land for the subdivision, amalgamation or development.

A referral response was received by the DER and detailed the following:

 The subject lot was classified under section 13 of the CS Act as remediated for restricted use on 4 October 2016 and a memorial was placed on the certificate of title.

- In 2012 there were remedial works that included excavation to 5.5m below ground level.
 Further investigations in 2013 identified that hydrocarbon, impacted soil and groundwater still remain beneath the site at approximately 5.5m below ground level.
- The site is considered suitable for commercial and industrial uses provided that the groundwater is not abstracted and the site is subject to the Sub-surface Management Plan for the area as found in the Auditors Report on 26 June 2014.
- It was acknowledged by the DER that the details relating to the depth of the fuel storage tanks have not been finalised, but notes that the report prepared by Planning Solutions states that the works will be undertaken in accordance with the relevant legislation and approved management plans.
- The DER recommends that the approval should not include a contamination related condition.

Planning assessment:

Local Planning Scheme

- Zoning, Classification of Use and Permissibility of Use

The subject land is zoned 'Industrial' under the Metropolitan Region Scheme and 'General Industry' under the Town of Bassendean Local Planning Scheme No. 10 (LPS 10). In accordance with Table 1 under Clause 4.3 of LPS 10, the proposed Convenience Store is a 'D' use. Clause 4.3.2 of LPS 10 states that a 'D' use is 'not permitted unless the local government has exercised its discretion by granting planning approval'.

Under the LPS 10, there is a separate use class for Service Station that is an 'A' use and would require advertising. A Convenience Store is defined below:

"convenience store means premises --

- (a) used for the retail sale of convenience goods commonly sold in supermarkets, delicatessens or newsagents, or the retail sale of petrol and those convenience goods:
- (b) operated during hours which include, but may extend beyond, normal trading hours;
- (c) which provide associated parking; and
- (d) the floor area of which does not exceed 300 square metres net lettable area"

The application is deemed to meet the definition in regards to the following:

- Goods to be sold of a 'retail/convenience nature' in addition to the sale of petrol as detailed in the applicants report;
- The Convenience Store will operate in addition to normal trading hours, being a 24/7 operation, 7 days a week;
- Parking is provided on site within the strata lot boundaries; and
- The total net lettable area of the Convenience Store is 135m².

On this basis, the application is considered to meet all aspects of the Convenience Store definition.

- Car parking

Clause 5.7.2.1 of LPS 10 requires that for any use indicated in Table 1 of LPS 10 that sufficient parking bays are provided under Table 2. Despite a Convenience Store being listed as a use under Table 1, there is no corresponding car parking requirement under Table 2. In the event that no parking requirement is specified, LPS 10 goes on to state that "the local government shall determine the number of car parking spaces to be provided on the land having regard to the nature of the proposed development, the number of employees likely to be on the site, the prevention of the obstruction of roads and street, and the orderly and proper planning of the locality and the preservation of its amenities."

The proposal incorporates the following in regards to parking

 7 bays (including 1 disabled bay and 1 air and water bay) with 2 of the bays adjoining the front of the Convenience Store and the remainder abutting the southern lot boundary; and

7 bays for fuelling purposes.

The report provided by Planning Solutions referenced a Roads and Traffic Authority (NSW) report titled "Guide to Traffic Generating Developments" which references 5 bays being required per 100m². With a net lettable area of 135m², a total of 6.75 (rounded to 7) bays would be required, with 7 bays being provided. On this basis sufficient car parking bays has been provided for the proposed development. Additional surplus car parking bays (10) also exist within the area of common property.

Local Planning Policies

Local Planning Policy 6 (LPP6) - Industrial Zones Development Design Guidelines

ltem	Requirement	Proposal	Compliance
Building Setbacks	Minimum setback requirements for	Front:	All setbacks comply when
	buildings shall be in accordance	13m to roof of fuel	measuring to the
	with the following:	canopy.	boundaries of the parent lot.
	Front: 13.0m	Rear:	
	Rear: Nil	Nil at the closest point	
	Side: 4.5m	to strata lot boundary,	
	Secondary Street: 6.0m	12m to lot boundary.	
		Side:	
		Nil at the closest point	
		to strata lot boundary,	
		34m to lot boundary.	
		Secondary Street:	
		6.0m to canopy roof	
		and Convenience Store (bin enclosure	
		not considered a	
		building).	
Plot Ratio	Maximum of 0.75	Strata Lot:	Complies.
		135m ² /1177m ² = 0.11	·
		Parent Lot:	
<u> </u>		784m ² /3383m ² = 0.23	
Site Cover	Maximum of 50%	Strata Lot: $621 \text{m}^2 / 1177 \text{m}^2 = 52\%$	Complies when incorporating the parent
		Parent Lot:	lot.
		1270m²/3383m² =	100.
		37.5%	
Vehicle Parking	Car parking spaces shall be	Bay 1 and 3 (Parallel)	Bay 2 does not comply
	provided, constructed and	Width of Bay: 2.6m	with the Australian
	maintained in accordance with the	Aisle Width:	Standards or the Town's
	provisions of Part 5 of the Scheme, Local Planning Policy No. 8	Approximately 11.8m Length of Bay: 6.2m	policy (5.4m proposed in lieu of prescribed 5.9m
	(Parking Specifications) and the	Lengin of Day, 0.2iii	length).
	approved plan relating thereto.	Bay 2 (Parallel)	iongary.
	approved prant coloning account	Width of Bay: 2.6m	The remainder of the bays
	Local Planning Policy 8	Aisle Width:	comply with both the
	Requirements:	Approximately 11.8m	Australian Standards and
	Derellal have	Length of Bay: 5.4m	the Town's Policy.
	Parallel bays: Width of Bays: 2.5m	Bay 4 and 5 (Parallel)	
	Aisle Width: 3.6m	Width of Bay: 2.6m	
	Length of Bay: 5.9m (Note:	Aisle Width:	
	Australian Standards 2890.1 calls	Approximately 13.0m	
	for 6.2m Length of Bay for User	Length of Bay: 6.2m	

		,	
	Class 3A when the end of the bay is obstructed) 90 degree bays: Bays Width: 2.5m (Note: Australian Standards 2890.1 calls for 2.7m width bays for User Class 3A) Depth of Bay: 5.4m Aisle Width: 6.2m (Note: Australian Standards 2890.1 calls for 6.2m aisle width for bays with 2.7m width for User Class 3A)	Bay 6 (90 Degree) Width of Bay: 2.7m Depth of Bay: 5.5m Aisle Width: 6.2m Bay 7 (90 Degree) Width of Bay: 2.4m Depth of Bay: 5.5m Aisle Width: 6.2m Single Disabled Bay provided in accordance with specifications under the Australian Standards 2890.6:2009.	
		No detail provided of materials for paving. Condition recommended to ensure paving is consistent with policy material type.	
Landscaping	All development within these zones shall be landscaped in accordance with the following requirements: a) Minimum width of landscaping to front setback of 2m. b) Minimum width of landscaping to secondary street of 1m. c) Landscaping to be provided in accordance with Local Planning Policy 18 d) Shade trees provided in parking areas at a ratio of one per six car parking bays.	a) Front landscaping: 2.0m b) Secondary street landscaping: 1.0m c) Insufficient details provided on landscaping plan. d) No shade trees provided.	Landscaping in front and secondary street complies. Details on landscaping plan and shade trees do not comply. Landscaping plan requested by way of condition to meet this policy.
Security Fencing	Where a security fence is proposed on a street lot boundary, it shall be of an open style either mesh fencing or palisade style fencing and setback 2-metres behind the street alignment. Solid screen fences on industrial sites are only acceptable where located at or behind the 13-metre building line to the front setback area. In the case of corner lots solid screen fencing must be setback 6-metres from the secondary street.	No security fencing proposed.	Complies. A condition is recommended that the applicant shall submit a planning application for any proposed fencing.

Provision shall be made for service access in the following manner: a) a paved accessway shall be provided for vehicles from the street to the rear of and	a) b)	Vehicle access and loading bay provided on the eastern side of the lot. Delivery vehicle	Complies subject to modification of median strips as detailed elsewhere within this report.
to any other part of the building where provision is made in the external walls of the building for the entry of or the loading or unloading of vehicles;	-	can enter from Collier Road and exit to Fairford Street. There is sufficient	
b) the access way shall be so constructed that all vehicles using it can enter from and return to a street in forward	-1	manoeuvring for a 19m fuel vehicle if the median strip is modified.	
part of the vehicle onto a street;	C)	paths for delivery vehicles and 19m fuel trucks achieves 4.5m	
mentioned, the access way shall not be less than 4.5 metres in width, unless the size of the lot makes the	4)	has a width of 4.0m	
provision of such an access way impracticable or unreasonable the Council may permit an access way of a narrower width but in no case less than 3.0 metres in width;	Ψ,	movements exclusive of car parking bays.	
d) the provision of on-site delivery manoeuvring areas where large single axle commercial vehicles can enter and leave the site in forward gear. The manoeuvring area shall be exclusive of car parking bays and the interior of the building			
	manner: a) a paved accessway shall be provided for vehicles from the street to the rear of and to any other part of the building where provision is made in the external walls of the building for the entry of or the loading or unloading of vehicles; b) the access way shall be so constructed that all vehicles using it can enter from and return to a street in forward gear without reversing any part of the vehicle onto a street; c) except as hereinafter mentioned, the access way shall not be less than 4.5 metres in width, unless the size of the lot makes the provision of such an access way impracticable or unreasonable the Council may permit an access way of a narrower width but in no case less than 3.0 metres in width; d) the provision of on-site delivery manoeuvring areas where large single axle commercial vehicles can enter and leave the site in forward gear. The manoeuvring area shall be exclusive of car parking	service access in the following manner: a) a paved accessway shall be provided for vehicles from the street to the rear of and to any other part of the building where provision is made in the external walls of the building for the entry of or the loading or unloading of vehicles; b) the access way shall be so constructed that all vehicles using it can enter from and return to a street in forward gear without reversing any part of the vehicle onto a street; c) except as hereinafter mentioned, the access way shall not be less than 4.5 metres in width, unless the size of the lot makes the provision of such an access way impracticable or unreasonable the Council may permit an access way of a narrower width but in no case less than 3.0 metres in width; d) the provision of on-site delivery manoeuvring areas where large single axie commercial vehicles can enter and leave the site in forward gear. The manoeuvring area shall be exclusive of car parking bays and the interior of the	service access in the following manner: a) a paved accessway shall be provided for vehicles from the street to the rear of and to any other part of the building where provision is made in the external walls of the building for the entry of or the loading or unloading of vehicles; b) the access way shall be so constructed that all vehicles using it can enter from and return to a street in forward gear without reversing any part of the vehicle onto a street; c) except as hereinafter mentioned, the access way shall not be less than 4.5 metres in width, unless the size of the lot makes the provision of such an access way impracticable or unreasonable the Council may permit an access way of a narrower width but in no case less than 3.0 metres in width; d) the provision of on-site delivery manoeuvring areas where large single axle commercial vehicles can enter and leave the site in forward gear. The manoeuvring area shall be exclusive of car parking bays and the interior of the

Storage and Refuse Areas	The Council may require the provision of one or more areas for the storage of refuse in a development. This area shall be: a) screened from view from any public street, and enclosed by a wall of masonry or other approved building material, and being of not less than 1.8 metres in height; and b) accessible to service vehicles. Irrespective of whether a storage area is required for a development, no land shall be used for open storage purposes unless it is screened from view of any public street by a fence or wall built to the specifications and satisfaction of the Council.	a) Not of masonry construction but does exceed 1.8m height. Bin area is of size 2.5m x 5m and is exclusive of the loading bay. b) Adequate access provided for service vehicles.	Does not comply with the required materials. Condition recommended requiring different materials. Condition imposed relating to open storage.
Building Materials	The facades of all buildings facing public streets shall be constructed of brick, glass, stone, masonry or concrete in respect of the ground floor level. The second floor level, or its equivalent, may be constructed of other material in accordance with the Building Code of Australia. The use of zincalume sheeting for construction of Industrial buildings is prohibited, unless such buildings or parts of buildings are not visible from any public street, or Council approval is granted to vary this requirement.	The report states that concrete panels will be used as part of construction and the plans show glass to the front of the Convenience Store building façade.	Complies

- Local Planning Policy 16 (LPP16) - Control of Advertisements under the Local Planning Scheme No. 10

ltem	Requirement	Proposal	Compliance
Pylon Sign	Max height of device: 6m Max width of device: 2m Max area: 4m² Minimum headroom: 2.4m Max height above ground: 6m Projection maximum: 900mm Setbacks front: 1m Setbacks side: 2m Other setbacks: 6m Location: Minimum 6m clearance of another sign.	Pylon Sign (Price Board) Max height of device: 7m Max width of device: 2m Max area: 14m² Minimum headroom: N/A Max height above ground: 7m Projection maximum: 480mm Setbacks front: Approximately 200mm Setbacks side: Approximately 750mm (to strata lot boundary) Other setbacks: >6m Location: >6m separation distance	Variations to Pylon Sign - Max height - Max area - Max height above ground - Front setback - Side setback Condition recommended calling for height of pylon sign to be amended from 7m to 6m.
Roof Sign	Height of main building above ground level: - 3.7m to 4.5m requires a maximum height of 0.9m for the sign. - 4.5m to 6.0m requires a maximum height of 1.2m for the sign. - 6.0m to 12.0m requires a maximum height of 2.0m for the sign.	Roof Sign (Convenience Store) Height of Roof: 3.7m to 4.5m Height of Sign: 1.0m 3 x Roof Sign (Fuel Canopy) Height of Roof: 6.35m Height of Sign: 1.0m	Variations to Roof Sign (Convenience Store) - Max height

- Local Planning Policy 15 (LPP15) - Percent for Art Policy

LPP 15 details requirements relating to contribution towards the Town for public art either on the subject site or on crown land. The policy applies throughout the entirety of Bassendean for "all development proposals for multiple dwellings, mixed use, commercial, civic, institutional, educational projects or public works with a value greater than \$1,000,000 shall be regarded as eligible proposals under this Policy."

The value of the contribution must be provided at 1% the value of the eligible proposal. For the proposed \$2,100,000 Convenience Store this would equate to a contribution of \$21,000. The applicant can elect to either pay the contribution directly to the Town or instead provide the public art on site at the applicant's expense.

- Specification for the Construction of Crossovers

The Town of Bassendean's Specification for the Construction of Crossovers details requirements to ensure the adequate construction of Crossovers and access throughout the Town of Bassendean. The document incorporates a table that specifies maximum crossover sizes for industrial properties. The table specifies a maximum width of the crossover at the property boundary as being 10.7m and maximum width of the crossover at the kerb line of 21.7m with a 5m turning radius.

The existing crossover to Collier Road is non-symmetrical with a 12m width at the property boundary and 20.2m width at the kerb line. The turning radius is approximately 4m on the western side and 2.5m on the eastern side.

The existing eastern crossover to Fairford Street is 9.3m in width at the property boundary and 15.5m in width at the kerb line. The turning radius for both wings are inconsistent with approximately 2.8m on the northern side and 2m on the southern side.

State Planning Legislation

- State Planning Policy 4.1 - State Industrial Buffer Policy

State Planning Policy 4.1 – State Industrial Buffer Policy (SPP 4.1) identifies the need for land uses commonly associated with off-site amenity impacts (noise, dust, odour, risk and particulate emissions) to be separated from sensitive land uses to ensure acceptable environmental criteria can be achieved at nearby sensitive receivers.

The Environmental Protection Authority's - Guidance for the Assessment of Environment Factors - Separation Distances between Industrial and Sensitive Land Uses compliments, and provides guidance on, the implementation of SPP 4.1. As outlined in this framework, there is no direct guidance specifically regarding Convenience Stores and required separation distances. Regarding 24-hour service stations it is recommended that a minimum separation distance of 200m be provided from sensitive land uses in order to mitigate impacts of gas emissions, noise, odour and risk. The subject site is surrounded by general industrial and light industrial land uses, with the nearest residential lot approximately 350m from the subject site. On this basis, the application is considered a sufficient distance from adjoining sensitive land uses.

- Development Control Policy 5.1 - Regional Roads (Vehicular Access)

Development Control Policy 5.1 – Regional Roads (Vehicular Access) (DCP 5.1) addresses matters relating to the control of development adjacent to regional roads. Clause 3.3.1 of DCP 5.1 requires states that the Commission will seek to minimise the creation of new driveways on regional roads. Clause 3.3.1 states that "In considering applications for access on regional roads, the effects of the proposals on traffic flow and road safety will be the primary consideration. The more important the regional road, the greater the importance attached to these factors. In general, the Commission will seek to minimise the creation of new driveways on regional roads and rationalise existing access arrangements."

Due to the confined nature of the site, access is required from Collier Road to allow the 19.0m fuel trunks to adequately access the site and exit in forward gear. The Department of Planning have indicated in their correspondence that they support the retention of the existing access arrangement to Collier Road, subject to recommended conditions.

- Contaminated Sites Act 2003

The site is recognised as being a contaminated site under the Contaminated Sites Act 2003. Under Section 58(6)(b) of the Contaminated Sites Act 2003, the Department of Environment Regulation must provide comment before a decision can be made in regards to the suitability of land for development. The referral provided by the DER stated that the site is considered to be suitable for the proposed convenience store land use, provided that the relevant Site Management Plan is followed. The Town recommends following the DER's recommendation that no contamination condition shall be added to the approval, but a footnote has been recommended advising the applicant to comply with the Site Management Plan.

Officer Comments

Assessment Under Local Planning Scheme:

Car Parking (Number of Bays)

The Scheme permits discretion in regards to applying an acceptable amount of bays on site. The fuelling bays will likely be the most utilised bays on the site, with cars waiting in the manoeuvring areas to access the fuelling bays during peak times. In this regard, enforcing more dedicated parking bays on site than is proposed would be considered unnecessary, as the primary demand on site would be for the fuel bays.

On this basis, the 7 dedicated customer bays (including the air and water bay included as part of the amended plans) would be considered sufficient to provide for the retail needs of the Convenience Store in addition to the two staff members on site at any given time. Furthermore, in the unusual circumstance that all 7 of the customer bays are occupied, the fuel bays can cater for overflow parking if they are not otherwise occupied.

- Local Planning Policy 6 - Industrial Zones Development Design Guidelines (LPP 6) Variations and Recommended Conditions

Vehicle Parking (Dimensions and Access):

Regarding vehicle dimensions and parking requirements relating to aisle width, there are two forms of assessment. LPP6 refers to compliance Local Planning Policy 8 (LPP 8), a separate policy which specifies general requirements for parking. The Australian Standards 2890.1 (AS2890.1) has requirements that caters to user classes, which defines dimensions based upon how regularly the bays are being utilised and the turnover of cars on the site. Generally the AS2890.1 is a more specific tool of assessment and is more relevant given the high turnover of cars on the site. Due to the high turnover of vehicles, the site was assessed against the User Class 3A requirements.

The initial submission incorporated numerous variations to both the LPP8 and AS2890.1. The Town corresponded with the applicant who sought to modify the plans in to achieve compliance with AS2890.1. However as a result of the modifications, a reduction in bay length occurred to Bay 2 which does not meet either AS2890.1 or the Town's LPP 8. As such a condition is recommended that calls for this bay to be increased to a length of 5.9m, whilst retaining the 6.2m bay length for Bays 1 and 3.

Landscaping:

As part of the provided plans, a landscaping plan was provided with limited details. LPP 6 requires that landscaping is provided in accordance with the Town's Local Planning Policy No 18 – Landscaping with Local Plants (LPP 18). In order to achieve sufficient landscaping on site and address all points within both policies (LPP 6 and LPP 18) in addition to the Town's Street Tree Master Plan, a condition should be applied to the approval that suitably addresses all policy requirements.

Storage and Refuse:

The policy requires that the storage and refuse area be constructed from masonry or other approved building material. The bin store is located in a prominent location that will be apparent from both Collier Road and Fairford Street. Furthermore, masonry construction is much more suited to a bin store area (superior impact resistance compared to metal sheeting) and will not deteriorate over the lifespan of the development as the proposed metal walled bin storage area would.

The Town therefore recommends a condition to ensure that the bin area will be constructed from masonry. The Town also recommends through this condition that the bin store be fitted with a hose cock and that the floor shall be graded to a floor waste and connected to sewer.

- Local Planning Policy 16 - Control of Advertisements under the Local Planning Scheme No. 10 (LPP 16) Variations and Recommended Conditions

There are multiple variations to Local Planning Policy 16 in regards to the proposed signage incorporated as part of application for the Convenience Store. The Town recognises the minimal impact of many of these signs considering the surrounding general industrial land uses.

However, the proposed Price Board signage is considered excessive in regards to its height within a close proximity to the front boundary. There are no precedents along the length of Collier Road where pylon signage exceeds a 6m height. Allowing a variation in this instance would set a precedence for the area and undermine the Town's policy. A similar DAP application for a 7-Eleven Convenience Store at 300 Collier Road was approved (May 2017) 100m to the west where the DAP previously made a decision to reduce signage from 8m to 6m in accordance with the policy. To ensure consistency the Town recommends a similar condition to reduce the height from 7m to 6m.

The specific details of the signage was not made clear as part of the provided plans. The Town therefore requests that the specific details of the signage be provided at the building permit stage. Furthermore the Town recommends imposing a condition requiring any signage that is not clearly marked as signage on the proposed plans to be part of a separate application to the Town.

- Access Arrangements onto Collier Road, Vehicle Manoeuvring and Service Access

The application incorporates two existing crossovers for access throughout the site. The turning templates provided in the Transcore document demonstrate manoeuvring of the 19m vehicle entering from Collier Road and exiting through Fairford Street. The transport report was silent on the fuel vehicles gaining access from Fairford Street. The delivery vehicle and regular cars were demonstrated to adequately manoeuvre through the site from either crossover.

An existing crossover is located to the south of the subject lot (Collier Road frontage) and is used for vehicle access by all the tenancies on the overall site. The existing crossover to Fairford Street was utilised as part of the former service station and is not used for access by other tenancies. This crossover will have to be reconstructed as it is damaged and not constructed to the Town's specifications. Therefore a condition of approval has been recommended seeking a replacement crossover with a 5m wing radius for the easternmost crossover to facilitate access.

In order to permit the fuel vehicle to exit from the Fairford Street crossover, modifications will be required to the existing median strip in Fairford Street. The Town supports the modifications of the median strip on Fairford Street as shown on the plans at the full expense of the applicant. A condition of approval has been recommended to this effect.

The proposed turning movements associated with fuel tankers entering and exiting the site do raise some concerns especially in relation to the 19m fuel vehicles, which were not adequately addressed as part of the Transcore report. These issues are summarised as follows:

- The fuel vehicle turning left into the site from Collier Road will only be possible if there are no cars waiting in the crossover trying to exit.
- If the truck attempts to stop on Collier Road to allow cars to exit, there is the potential for a collision, particularly where a vehicle is exiting the site in a westbound direction, due to the blocked sightlines resulting from the length, height and width of the fuel vehicle.
- No turning template has been provided of the 19m fuel vehicle turning left into the site from Fairford Street as an alternative entry point and it is assumed that from the angles of the crossover, median strip and fuel bowsers that this turn would not be possible as a second point of entrance.
- No turning template was provided of a 19m fuel vehicle turning right from Collier Road to enter the site. The existing median strip does not lend itself to this movement. The Town's Asset Services have prepared a turning template diagram that shows the required modifications to the median to achieve a satisfactory right hand turn into the site.

It is recognised by the Town that the turning arrangements on the site are not ideal and there are no alternative design options available to achieve ideal turning arrangements for the 19m fuel vehicle given the size and orientation of the strata lot. Therefore in accordance with the recommendations made by the Western Australian Planning Commission, the Town recommends the following conditions regarding vehicle safety:

- Restricted hours that the fuel vehicles may attend the site. A similar condition to that implemented as part of the approval at 300 Collier Road restricting vehicles during the peak periods.
- A condition to modify the median strip on Collier Road to be flush for a length of 10m to allow fuel vehicles to enter the site if turning right from Collier Road.
- Condition that a sign be installed adjacent to the Fairford Street crossover preventing fuel vehicles from entering to the east of the site.

- Percentage for Art Policy

The policy states that all development proposals that are commercial in nature with a value that exceeds \$1,000,000 requires a contribution. Whilst the application falls within the industrial zone, the use is considered commercial in nature. On this basis, the Town recommends implementing a condition for the public art contribution prior to submission of a building permit. The previous DAP application for the 7-Eleven Convenience Store at 300 Collier Road, was approved with this condition.

Council Recommendation:

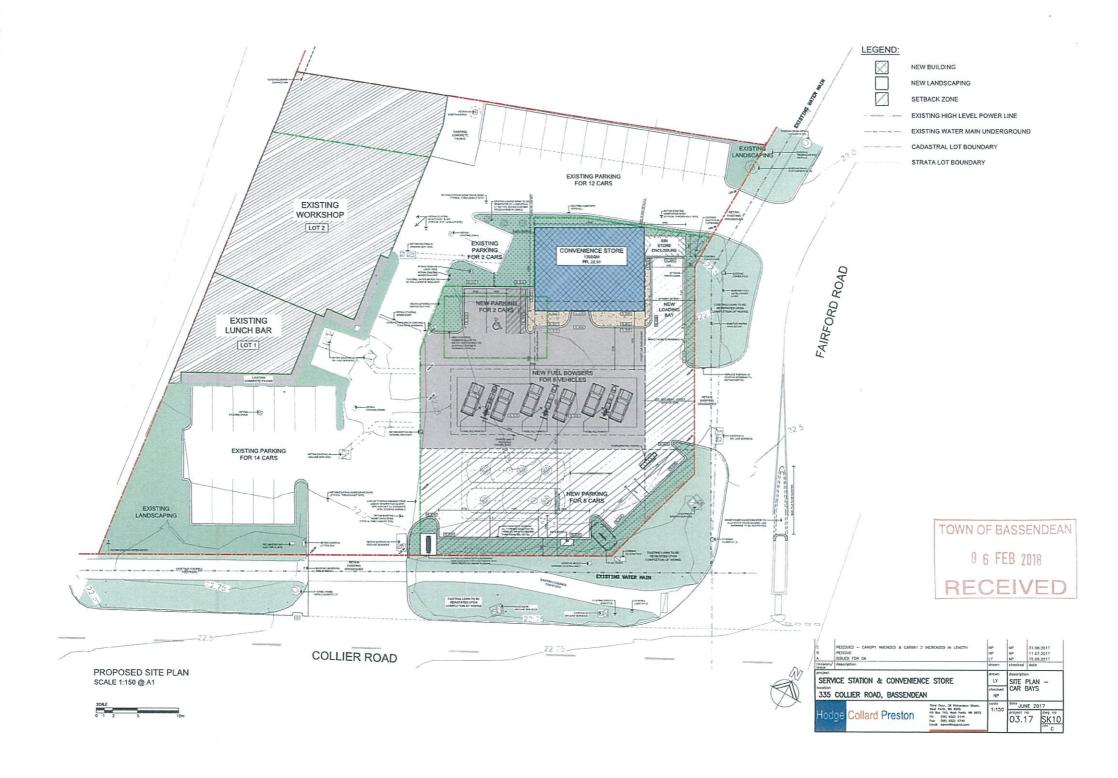
To be provided following Council's consideration of the application for development approval.

Alternate Recommendation:

Not applicable.

Conclusion:

The application proposes a Convenience Store at Lot 125 (No. 3/335) Collier Road, Bassendean. As identified within this report, the proposed development satisfactorily addresses requirements contained within the Town's policies and LPS10 with the exception of the variations identified. Where Council Officers are of the view that a variation should not be accepted or have concerns regarding the proposal, conditions have been recommended to address the identified issues. The Town recommends that the application be approved subject to the conditions identified within the report.






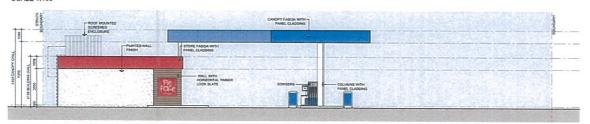
SOUTH EASTERN ELEVATION (COLLIER ROAD) SCALE 1:100




SOUTH EASTERN BUILDING ELEVATION (FRONT) SCALE 1:100



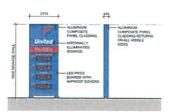
NORTH EASTERN ELEVATION (FAIRFORD ROAD) SCALE 1:100



SOUTH WESTERN BUILDING ELEVATION (SIDE) SCALE 1:100




NORTH WESTERN BUILDING ELEVATION (REAR) SCALE 1:100



PROPOSED ILLUMINATED PYLON SIGNAGE (TO BOTH SIDES OF PYLON) SCALE 1:100



men.					
335 COLLIER ROAD, BASSENDEAN			checked NP	oute 12.04.2017	
SERVICE STATION & CONVENIENCE STORE			arawn LY	description ELEVATIONS	
revision/	/ description			checked	date
B A	RESSUED - BULDING, SICHAGE, COLDURS & CANOPY UPDATED RESSUED FOR EA DA Submission			NP 31.01.2018 NP 11.07.2017 NP 17.05.2017 NP 12.04.2017	



Our Ref:DABC/BDVAPPS/2015-246:TR

ROWE GROUP (PLANNING DESIGN DELIVERY) LEVEL 3, 369 NEWCASTLE STREET NORTHBRIDGE WA 6003

Dear Sir or Madam:

PROPOSED CONCRETE BATCHING PLANT - (LOT 105) NO. 2-8 CLUNE STREET BASSENDEAN 6054.

I advise that your application has been approved by the State Administrative Tribunal (SAT), in accordance with the conditions specified on the attached Notice of Approval, with the Final Orders being:

- 1. The application is allowed;
- 2. The decision of the respondent made on 28 June 2016 to refuse the amended application as contained in the letter from Rowe Group to the respondent dated 22 August 2016 and the attachments is set aside and instead the application for development approval is granted subject to the conditions attached in Annexure A.

This approval applies to development approval only, and approval of detailed building plans and issue of a building permit must precede any development.

Should you wish to discuss any aspect of this matter further, please contact Council's Planning Officer Timothy Roberts directly on 9377 8024.

Yours faithfully

DDIAN DEED

Bran Reed

BRIAN REED
MANAGER DEVELOPMENT SERVICES

20 January 2017

KEPPEL HOLDINGS P/L ATF MANGIONE INVEST TRUST PO BOX 419 MORLEY BC WA 6943

Encl: Determination on Application for Planning Approval Copy of Approved Plan

NOTICE OF DETERMINATION ON

APPLICATION FOR DEVELOPMENT APPROVAL

PLANNING AND DEVELOPMENT ACT 2005

TOWN OF BASSENDEAN LOCAL PLANNING SCHEME NO. 10

NAME OF OWNER:

KEPPEL HOLDINGS P/L ATF MANGIONE

INVEST TRUST

ADDRESS:

2-8 CLUNE STREET BASSENDEAN 6054

APPLICATION NUMBER: 2015-246

RECEIVED ON:

18/12/2015

DESCRIPTION OF PROPOSED DEVELOPMENT: CONCRETE BATCHING PLANT.

The application for development approval is granted subject to the following conditions:

- 1. Prior to the issue of a building permit, a development bond for the sum of \$10,000 being lodged with the Town of Bassendean to ensure the satisfactory completion of all works associated with landscaping, car parking, access ways, screen walls, and other associated works. In the event the works are not completed to a satisfactory standard, the Town may call on the bond for the purposes of completing the works.
- 1. A detailed landscaping plan being submitted for approval prior to or in conjunction with the application for a Building Permit which demonstrates compliance with the following requirements:
 - (a) Provision of a minimum 6 shade trees for car parking on site;
 - (b) Shade trees being a minimum height of 2m at the time of planting;
 - (c) Eucalyptus Leucoxylon Rosea to be planted with a minimum pot size at the time of planting of 100L;
 - (d) All landscaped areas being reticulated;

- (e) A focus on the use of local species as specified within the Town's adopted Local Planning Policy Landscaping with Local Plants.
- 2. All landscaped areas shall be reticulated and maintained for the life of the development in accordance with the approved landscaping plants.
- 3. Any fencing to be setback a minimum of two (2) metres from the Clune Street frontage, behind the landscaping strip as marked in red on the approved drawings. Fencing is not permitted to be constructed along the alignment of the Clune Street property boundary. Fencing along the Wicks Street road reserve post resumption of the unzoned portion of the lot is to be subject of a separate planning application. Details of fencing to be submitted for the approval of the Town in conjunction with or prior to the issue of the Building Permit.
- 4. The proposed development is, at all times, to operate in accordance with the Waste and Dust Management Plan and the Environmental Protection (Concrete Batching and Cement Product Manufacturing) Regulations 1998.
- 5. Operating house are to be restricted to 6:00am to 6:00pm Monday to Saturday (public holidays excluded), however no front end loader may operate prior to 7:00am.
- 6. The annual output (1 January to 31 December) of the facility is limited to 105,300m³ of concrete.
- 7. There is to be no access to the site by trucks and semi-trailers on Sundays or public holidays.
- 8. Average daily production of the plant not exceeding 350m³ per working day with a maximum productions capacity of 375m³ on any given day without the further approval of the Town first having been obtained.
- 9. The amount of concrete batched on-site is to be provided quarterly to the Town by no more than 30 days after the end of each quarter ending 31 March, 30 June, 30 September and 31 December on any given year. The quarterly summary must identify and highlight for each working day the date and time that the maximum output was reached being:
 - (a) 350m³ as a daily average; and
 - (b) 375m³ as a daily maximum.

- 10. Prior to the building permit for the development being issued, detailed design drawings for the wastewater management system must be submitted to the Town for approval. The wastewater management system must thereafter be constructed in accordance with the approved plans.
- 11. Standing water shall not remain on site for a period greater than 120 consecutive hours, so as to minimise the possibility of mosquito breeding.
- 12.All uncontaminated stormwater and drainage runoff produced on site is to be disposed of onsite via the use of soakwells, approved by the Town. The soakwells must deal with the entire land area and be designed to contain a 24 hour storm duration and 100-year ARI.
- 13.A copy of an approval issued by the Department of Environment Regulation Licensing Section for the operation of the facility shall be submitted to the Town prior to operations commencing.
- 14. Any stored aggregate or sand outside the building is to be either wetted at all times or covered to prevent wind driven dust erosion.
- 15. Any material spills outside the material bins or waste storage bins are to be immediately wetted prior to removal of the materials.
- 16. Trucks must be washed down at the slump stand before leaving the site.
- 17. No products, goods materials or waste shall be stored outside of the material bins or waste storage bins unless in a designated area that has been approved by the Town for this purpose.

18. A bine area is:

- (a) To be provided of not less than 10m2,
- (b) To be screened by a gate and brick walls or other suitable material to a height of not less than 1.8m;
- (c) To be provided with 75mm minimum thickness concrete floors grading to a 100mm industrial floor waste, with a hose cock to enable both the bins and bin storage area to be washed out; and
- (d) To be provided with internal walls that are cement rendered (solid and impervious) to enable easy cleaning.

- 19. Bins are to be washed only in approved wash down facility within the bin area; drained to a silt trap and disposal of via the Water Corporation sewer system or if this is not available, a leach drain soakwell system which is separate to the stormwater disposal system, or approved system, to the satisfaction of the Town of Bassendean.
- 20. The 19 car parking space and 18 trucks parking spaces and associated access ways shown on the approved drawings being constructed, kerbed, marked and maintained thereafter to the Town's satisfaction.
- 21. Car parking bays being setback two (2) metre minimum from the existing corner truncation as marked in red on the approved plans.
- 22. Concrete mixer trucks are to be parked within an approved truck parking bay only.
- 23. Truck parking bays are to conform to the relevant Australian Standards. Future truck parking as marked on the approved plans are not approved as part of the planning application and subject to a future application for development upon resumption of the unzoned portion of the lot.
- 24. The required crossover post resumption of the unzoned portion of land shall be constructed to Council's specifications. (Note: Separate application and approval required).
- 25.On completion of construction, all excess articles, equipment, rubbish and materials being removed from the site and the site left in an orderly and tody condition.
- 26. No retail sales to be carried out from the premises.
- 27. Signage being subject to a separate application.
- 28. The street number being prominently displayed at the front of the development.
- 29. The issue of a Building Permit prior to the commencement of any on site works.

Footnotes:

i) The Town of Bassendean encourages the retention of stormwater onsite through various best management practices, as laid out in its Planning Policy. Details of the stormwater containment and disposal method are to be provided with the building licence application.

Dial Before You Dig

Underground assets may exist in the area that is subject to your application. In the interests of health and safety and in order to protect damage to third party assets please telephone 1100 before excavating or erecting structures. If alterations are required to the configuration, size, form or design of the development upon contacting the Dial Before You Dig service, an amendment to the development consent (or a new development application) may be necessary. Individuals owe asset owners a duty of care that must be observed when working in the vicinity of plant or assets. It is the individual's responsibility to anticipate and request the nominal location of plant or assets on the relevant property via Dial Before You Dig "1100" number in advance of any construction activities.


Telecommunications Act 1997 (Commonwealth)

Telstra (and its authorised contractors) are the only companies that are permitted to conduct works on Telstra's network and assets. Any person interfering with a facility or installation owned by Telstra is committing an offence under the Criminal Code Act 1995 (Cth) and is liable for prosecution. Furthermore, damage to Telstra's infrastructure may result in interruption to the provision of essential services and significant costs. If you are aware of any works or proposed works which may affect or impact on Telstra's assets in any way, please contact Telstra's Network Integrity Team on 1800 810 443.

If the development the subject of this approval is not substantially commenced within a period of 2 years, or such other period as specified in the approval after the date of the determination, the approval shall lapse and be of no further effect.

Where an approval has so lapsed, no development shall be carried out without the further approval of the local government having first been sought and obtained.

BRIAN REED
MANAGER DEVELOPMENT SERVICES
for and on behalf of the Town of Bassendean





Bassendean Activity Centre Parking Audit Report

PREPARED FOR: Landcorp

June 2016

Document history and status

Author	Revision	Approved by	Date approved	Revision type
M Rasouli	r01	B Bordbar	10/06/2016	Draft
M Rasouli	r01a	B Bordbar	17/06/2016	Final
	_			
	_			

File name: t15.285.mr.r01a.docx

Author: Mohammad Rasouli

Project manager: Mohammad Rasouli

Client: Landcorp

Project: Parking Audit Report

Document revision: r01a

Project number: t15.285

Copyright in all drawings, reports, specifications, calculations and other documents provided by the Consultant in connection with the Project shall remain the property of the Consultant.

The Client alone shall have a license to use the documents referred to above for the purpose of completing the Project, but the Client shall not use, or make copies of, such documents in connection with any work not included in the Project, unless written approval is obtained from the Consultant or otherwise agreed through a separate contract.

TABLE OF CONTENTS

1.0	INT	RODUCTION	. 1
2.0	PA	RKING SURVEYS	. 3
		CAR PARKING INVENTORY PARKING UTILISATION AND DURATION SURVEY	
3.0	AC	TIVITY CENTRE PRECINCT	. 6
4.0	RA	ILWAY PARADE 'PARK AND RIDE' PRECINCT	12
5.0	BA	SSENDEAN OVAL PRECINCT	14
6.0	СО	NCLUSIONS	16

APPENDIX A: PARKING INVENTORY

APPENDIX B: PARKING ANALYSIS

REPORT FIGURES

Figure 1: Parking study area	1
Figure 2: Summary of the public parking inventory for the Activity Centre Precinct	
Figure 3: Summary of parking utilisation survey for the Activity Centre Precinct	
Figure 4: Bassendean Shopping Centre Parking Utilisation	8
Figure 5: James Street Shopping Centre Parking Utilisation	9
Figure 6: Bassendean Library parking utilisation	10
Figure 7: Summary of parking duration survey for the Activity Centre Precinct	11
Figure 8: Railway Parade 'Park and Ride' and Wilson Street parking survey results	13
Figure 9: Summary of the parking utilisation survey and observations during a major	
event for the Oval Precinct	15

1.0 Introduction

Transcore has been commissioned by Wood & Grieve Engineers on behalf of Landcorp to undertake a Parking Audit for the Bassendean Activity Centre. The Audit focuses on public parking facilities only.

The Parking Audit study area is shown in **Figure 1**. The study area includes three precincts:

- 1. Activity Centre Precinct;
- 2. Railway Parade 'Park and Ride' Precinct; and,
- 3. Bassendean Oval Precinct.



Figure 1: Parking study area

The objective of the Parking Audit is to:

- Establish the existing on-street and off-street public parking supply;
- Investigate the existing parking utilisation and parking duration to establish adequacy of public parking supply;
- Investigate the parking utilisation for the Railway Parade 'Park and Ride' and Wilson Street car park to determine if Wilson Street car park can be redeveloped; and,
- Observe and investigate the parking issues/ utilisation at Oval Precinct during a major event.

During the Parking Audit process, liaison was undertaken with Landcorp, Public Transport Authority (PTA), Swan Districts Football Club and Hawaiian Facilities Manager at Bassendean Shopping Centre. The following reports were also reviewed and acknowledged at the time of preparation of the Parking Audit Report:

- Town of Bassendean Parking Strategy, Opus, July 2012; and
- Bassendean Steel Blue Oval, Concept Planning Report, Hames Sharley WA Pty Ltd, October 2010.

2.0 Parking Surveys

For the purpose of Parking Audit three different parking surveys were organised and undertaken by Transcore:

- Inventory of Parking Facilities: the parking inventory survey provides information on the current condition of public parking facilities such as the location, number of parking spaces, time limits and ownership.
- Parking Utilisation Survey demonstrates the number of vehicles parked in a parking lot during a specific period of time.
- **Parking Duration** is established by a number plate survey and indicates the duration of the stay for each vehicle in a parking bay.

2.1.1 Car parking Inventory

The parking inventory survey was undertaken over two days in May 2016. **Figure 2** provides a summary of car park inventory for key public parking areas within Activity Centre Precinct. Details of the parking inventory for all three Precincts are provided in **Appendix A** of this report.

The car parking inventory survey undertaken for the Activity Center Precinct indicates that there are about 1,100 public bays/ spaces (on-street and off-street) within the Activity Centre Precinct of which about 30% (330 bays) are on-street and about 70% (770 bays) are off-street.

5.0 Bassendean Oval Precinct

Figure 9 illustrates the summary of the parking utilisation surveys and observations undertaken during a major event at the Oval on Saturday 21 May 2016 from 12:00 Noon to 5:00 PM. Site observations indicate informal parking on:

- · Street verges on streets adjacent to the Oval;
- Vacant lots;
- On-street parking on some streets surrounding the Oval; and
- Oval mound.

Site observations and utilisation survey analysis indicate that currently there are about 430 bays/ spaces available for visitors during an event on different areas surrounding the Bassendean Oval as shown in Figure 9. These areas include the verge parking spaces along Old Perth Road and West Road. Out of 430 available bays/ spaces about 372 bays/ spaces were utilised during the major event with 11 illegal on-street parking observed along Prowse Street. Therefore, parking surplus of about 47 bays was recorded at these locations during the major event.

Site observation also indicate that during the major event visitors parked on the areas shown in Figure 9 and no visitor are anticipated to park in car parks further away from the Oval such as the PTA car park, the Library car park or the River Reserve car park. These parking areas offer ample available parking during the weekends.

In order to improve the existing parking facilities around the Oval or free up areas for potential development opportunities around the Oval it is recommended to:

- Formalise the existing parking areas on vacant lots around the Oval;
- Prohibit 90 degree informal parking along West Road on safety grounds;
- Investigate the opportunity of providing additional parking along Old Perth Road in the vicinity of the Oval; and,
- Investigate the opportunity of utilising the available car park areas further away from the Oval (such as PTA car park) during the major events.

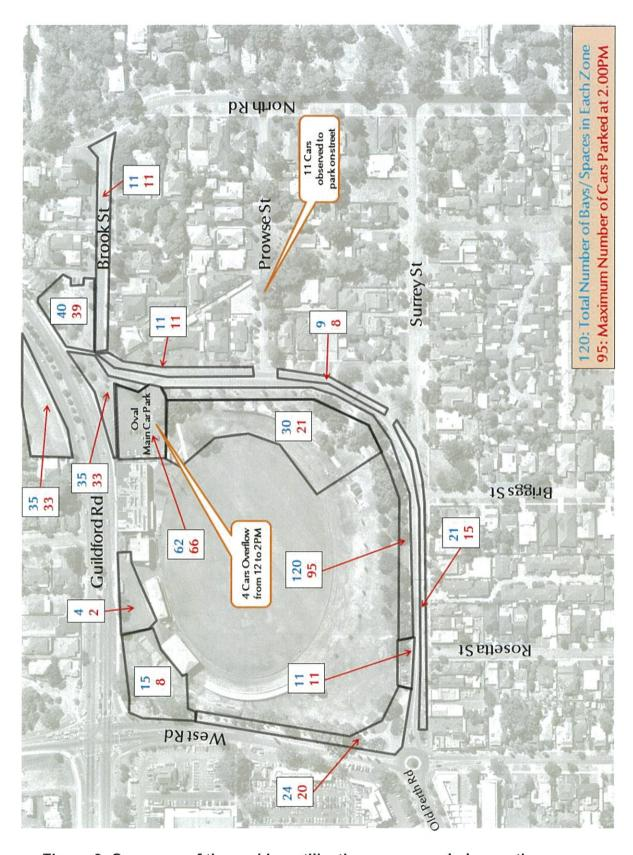


Figure 9: Summary of the parking utilisation survey and observations during a major event for the Oval Precinct

6.0 Conclusions

In order to establish the existing on-street and off-street public parking supply and adequacy of these parking facilities within the Bassendean Activity Centre, a comprehensive Parking Audit was undertaken by Transcore over a number of different days. As part of the Parking Audit, the public parking inventory was established and parking utilisation and duration surveys undertaken.

The car parking inventory for the Activity Centre Precinct indicates that there are about 1,100 public bays/ spaces (on-street and off-street) available within the Activity Centre Precinct of which about 30% (330 bays) is on-street and about 70% (770 bays) is off-street.

Reviewing the results of the parking surveys for the Activity Centre Precinct indicate that:

- Generally there were spare parking capacity at Bassendean Activity Centre;
- More than 80% of parking bays within the Bassendean Activity Centre are used for short stay (0-2P);
- There was high demand for 0-2P parking along Old Perth Road; and
- Overstay was observed for all streets with time restrictions.

Based on survey results, it is recommended that the parking time restriction along Old Perth Road should be reviewed and increased to about 1 or 2 hours in response to the existing demand of 0-2P duration of stay.

Considering the existing overall spare parking capacity, generally, any redevelopment within the Activity Centre Precinct should not adversely impact the parking demand within the Activity Centre Precinct provided that sufficient on-site parking are provided for the developments in accordance with the Town of Bassendean requirements.

Reviewing the parking survey results for the Railway Parade 'Park and Ride' Precinct and Wilson Street car park indicate that:

- Out of the 76 public car bays available at Wilson Street car park, about 69 bays (about 90%) were used by drivers who went to Bassendean train station;
- There were about 51 car bays available all the time within the PTA car park which can accommodate the majority of the Wilson Street parking demand if Wilson Street Car Park is redeveloped;
- Removing or redeveloping Wilson Street car park would not impact the short stay parking demand within the Activity Centre. The direct impact would be on the long stay parking demand (mostly associated with

- Bassendean Train Station) which can be accommodated by the existing spare capacity at the PTA car park; and,
- The standard of Wilson Street allows for provision of some additional onstreet parking bays if required.

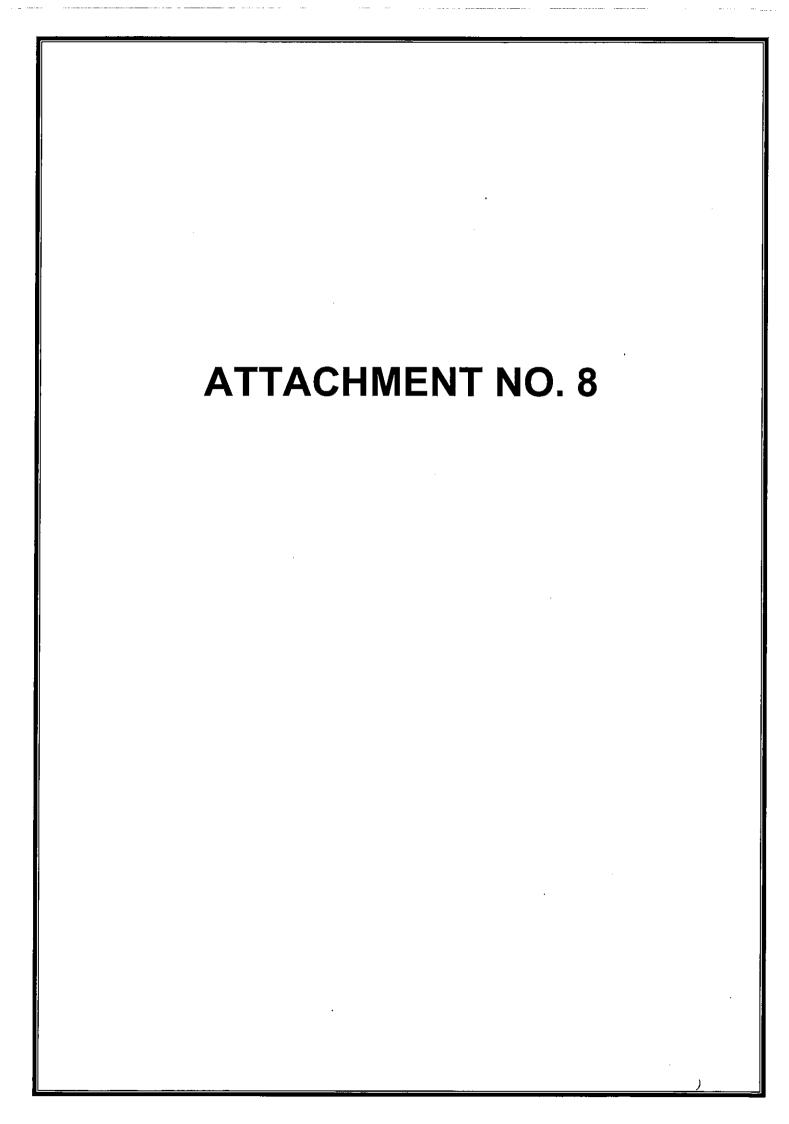
The Bassendean Oval Precinct parking surveys and observations during a major event indicate that:

- Currently, there are about 430 bays/ spaces available for visitors during a major event on different areas surrounding the Bassendean Oval including the street verges and on-street, vacant lots and the Oval mound;
- Out of the total 430 available bays/ spaces about 372 bays/ spaces were utilised with 11 illegal on-street parking along Prowse Street; and
- A surplus of about 47 bays was available at these locations during the major event.

In order to improve the existing parking facilities around the Oval or free up areas for potential development opportunities around the Oval it is recommended to:

- Formalise the existing parking areas on vacant lots around the Oval;
- Investigate the opportunity of providing additional parking along Old Perth Road in the vicinity of the Oval; and
- Investigate the opportunity of utilising the available car park areas further away from the Oval (such as PTA car park) during major events.







13 March 2018

Mr Ken Cardy Manager Asset Services Town of Bassendean 35 Old Perth Road BASSENDEAN WA 6054

Dear Mr Cardy

Cycling & Pedestrian Upgrade – Broadway Bassendean

The Public Transport Authority (PTA) is seeking Council's in principle support of the improvement of cycling and pedestrian infrastructure along Broadway from Iolanthe Street to Railway Parade terminating at the Bassendean Train Station.

Bassendean has been chosen as one of four stations access projects across the metropolitan suburban rail line network. The completed project is intended to showcase the community, social, health and environmental benefits of providing safer and more coherent access to train stations. PTA's intention is to continue to deliver improved bicycle and pedestrian infrastructure to its other stations. Bassendean was identified as a potential pilot project due to the good relationship PTA has with the Town, its commitment to enhancing cycling facilities and because the station already has one of the highest rates of cycling usage on the Midland line, with additional bicycle shelters installed recently.

PTA intend to work collaboratively with the Town of Bassendean to seek options for the improvement of Broadway for pedestrians and cyclists. To assist this process, PTA have engaged GTA Consultants to work in close consultation with the Towns' officers. The feasibility design is being undertaken by PTA at no cost to the Town and is expected to be in the form of on-road improvements between Iolanthe and Ivanhoe Streets to avoid removal of trees and interference with driveway crossovers. It is also expected to enhance the area in the vicinity of Broadway and Railway Parade and add to the overall aesthetic feel to the area, with the safety of the Railway Parade crossing one of the key objectives.

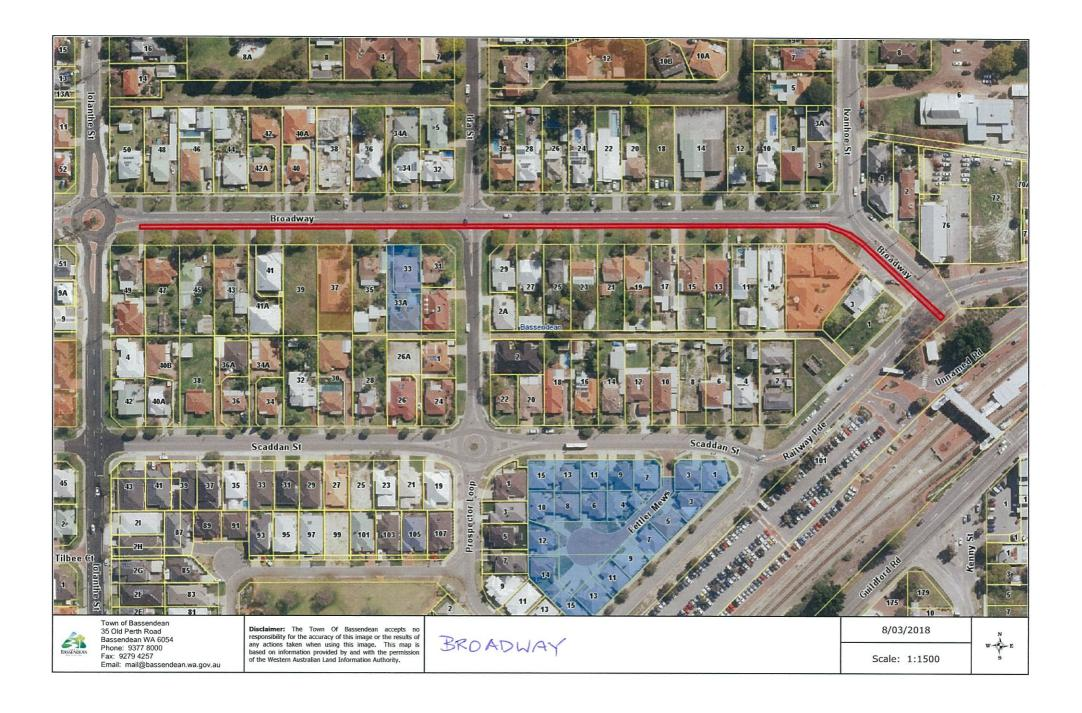
The project is currently in the concept design phase. PTA proposes to submit in April 2018 a concept design to the Town of Bassendean for in-principle support with a view to complete the detailed design before the end of financial year. Following this approval the PTA in conjunction with the Town of Bassendean proposes to undertake a community consultation period using this concept design stage to inform the detailed design.

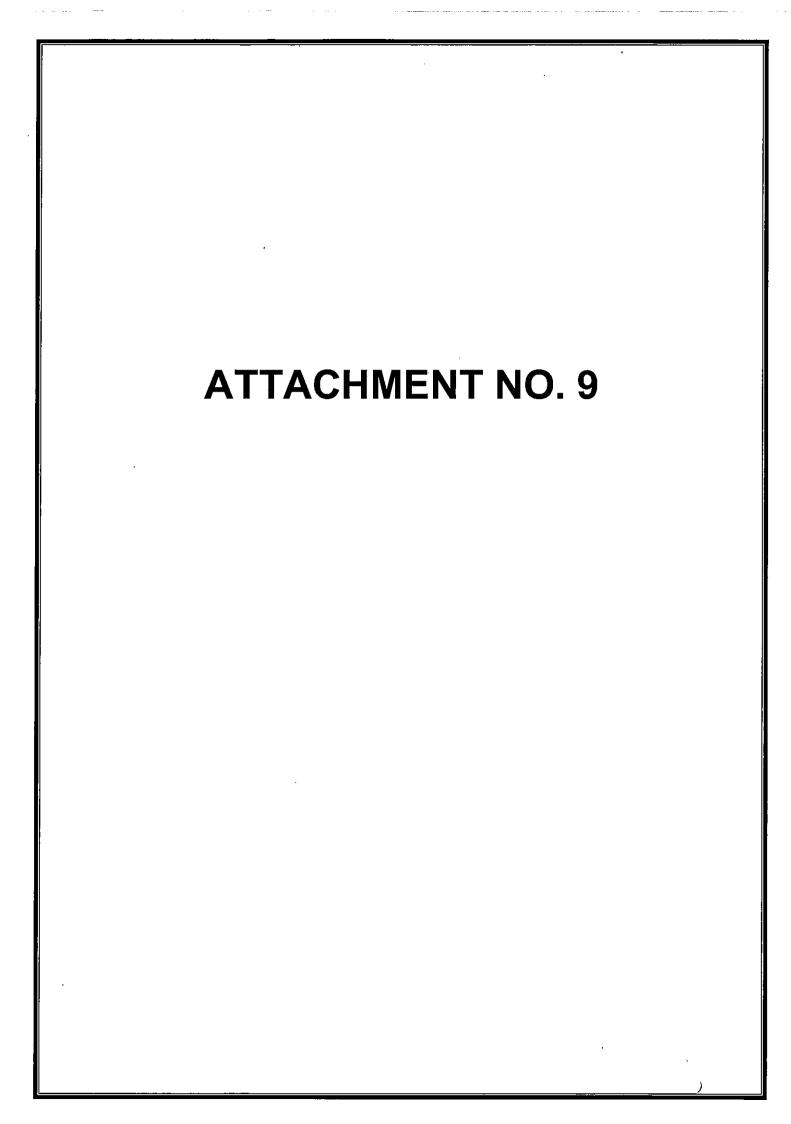
Thank you again for your time and assistance.

Yours sincerely

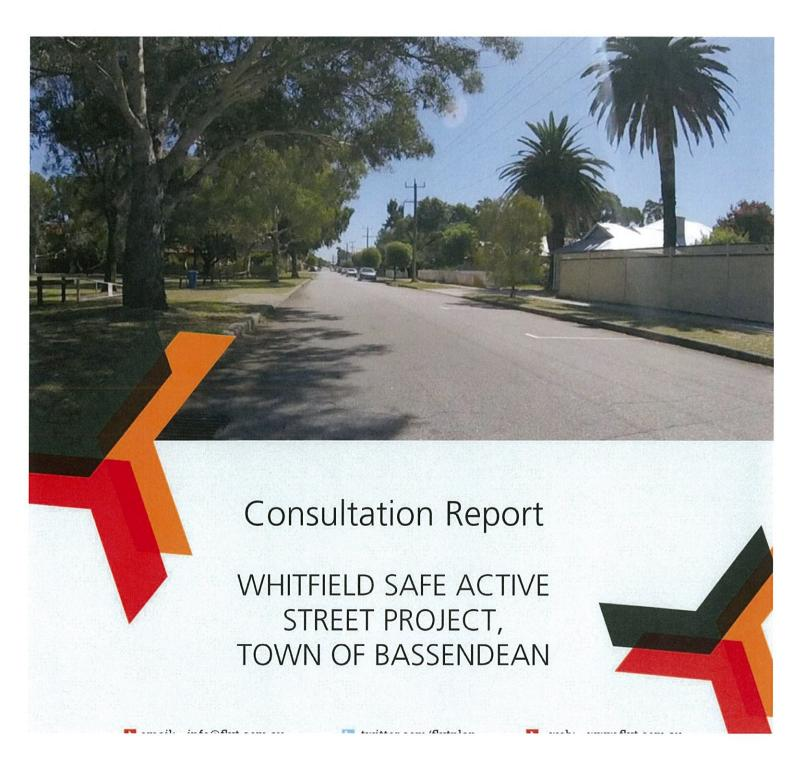
Mike Somerville-Brown

PROGRAM MANAGER BUS PRIORITY & CYCLING INFRASTRUCTURE











PROJECT	81113-347-FLYT-REP	-0003		
Revision	Description	Originator	Review	Date
А	First Draft	MDR	CAS	08/03/2018
0	Issued	MDR	CAS	09/03/2018





Contents

1.		EXECUTIVE SUMMARY	3
	1.1	Whitfield Safe Active Street Proposal	3
	1.2	Consultation Overview	3
	1.3	Recommendations	Z
2.		INTRODUCTION	
10	2.1	Background to Safe Active Streets Program	
88	2.2	Safe Active Streets Pilot Projects	5
3.		PROJECT BACKGROUND	7
8	3.1	Context of the Whitfield Safe Active Street Project	7
	3.1.1	Town of Bassendean Strategic Community Plan 2017-2027	7
	3.1.2	Town of Bassendean Local Bike Plan 2012	8
9	3.2	Overview of the Proposed Whitfield Safe Active Street Project	9
4.		PURPOSE OF CONSULTATION	. 11
	4.1	Consultation Messages	. 11
,	4.2	Targets Audiences and Stakeholders	. 11
,	4.3	Community Consultation Program and Methodology	. 12
	4.3.1	Letter Drop	. 13
	4.3.2	Town of Bassendean's Your Say Interactive Web Platform	. 14
	4.3.3	Town of Bassendean's Social Media Channels	. 15
	4.3.4	Community Information Session	.16
2	4.4	Communication and Consultation Plan	. 17
5.		CONSULTATION OUTCOMES	. 18
	5.1	Assessment Methodology	. 18
	5.2	Overview of Submissions and Response Numbers	. 18
	5.2.1	General Support or Otherwise for the Project	. 19
	5.2.2	Key Positives, Concerns and Issues Raised	. 20
į	5.3	Overall Issues Raised and Mitigation	. 21
6.		RECOMMENDATIONS	. 28





EXECUTIVE SUMMARY

The proposed Whitfield Safe Active Street project is part of a larger Safe Active Street program being rolled out across Perth, led by the Department of Transport (DoT).

The Safe Active Streets Program aims to provide more options for people and help achieve transport goals for Perth. Safe Active Streets aim to create safe and comfortable riding environments for bike riders with all levels of experience.

The Town of Bassendean recognise that the aims of the Safe Active Street program are aligned with many of the strategic priorities within the Town's Strategic Community Plan 2017-2027. The Town's Local Bike Plan 2012 identified Whitfield Street as a local connection suitable for a 'neighbourhood greenway' treatment, this style of treatment is now referred to as a Safe Active Street.

In 2017 the Town of Bassendean was successful in its application for funding by DoT for the delivery of the Project Scope and Concept Design of the Whitfield Safe Active Street (SAS) between Guildford Road and Sandy Beach Reserve.

The Whitfield SAS forms part of a second phase of proposed Safe Active Street projects considered by DoT, following on from the three pilot projects planned, designed and at various stages of delivery/construction.

1.1 Whitfield Safe Active Street Proposal

The proposed route of the Whitfield SAS was developed by the Town of Bassendean and supported by DoT through funding by the Department for the delivery of the Project Scope and Concept Design of the project.

The route and initial Town of Bassendean design intent for the safe active street can be summarised as follows (as shown in Figure 2):

- Primary on-street safe active street route:
 - o Whitfield Street corridor between Old Perth Road and Ashfield Flats
- Off-street shared path route alongside Bassendean Shopping Centre (Hawaiian's Bassendean);
 - o Whitfield Street corridor between Guildford Road and Old Perth Road
- Off-street shared path connection to Success Hill Station/Midland Line Principal Shared Path (PSP):
 - Link between Success Hill Station and Whitfield Street via Midland Line PSP, West Road shared path (western side of corridor) and Guildford Road shared path (southern side of corridor)
- Off-street shared path connection to Ashfield Flats/Sandy Beach Reserve:
 - Link between southern terminus of Whitfield Street and Sandy Beach Reserve car park via Whitfield Street-West Road shared path connection and West Road shared path (eastern side of the corridor) to Ashfield Flats/Sandy Beach Reserve/Swan River foreshore shared path network

1.2 Consultation Overview

The Town of Bassendean and DoT have worked together to develop the consultation process for the Whitfield SAS project. The objectives of this consultation period were to:

- Raise awareness of the Safe Active Street program and the constructed pilot projects
- Gather feedback to determine the level of acceptance in the broader community for the Whitfield SAS project
- Directly engage with residents, business owners and landowners along the route to gauge their sentiment towards the Whitfield SAS project
- Consult the community and stakeholders to seek input on the concept design for the Whitfield SAS project.





The Town of Bassendean and the DoT worked together to develop a consultation program that met the Town's requirements for consulting with stakeholders.

The methodology involved engaging directly impacted stakeholders (Whitfield Street residents, schools and local businesses) and other Town of Bassendean residents using various consultation methods. Methods included:

- Letter drop to 850 residents, landowners and local businesses on the street sections outlined in Section 4.2, informing them of the project
- Engagement through feedback gathering and information giving via the Town of Bassendean's Your Say interactive web platform
- Promotion of engagement opportunities via the Town's social media channels
- A Thursday evening community information session
- Correspondence with key stakeholders and residents, including Bassendean Primary School and Bassendean Shopping Centre (Hawaiian's Bassendean).

1.3 Recommendations

The Town of Bassendean will make a final decision on the outcome and design of the project. However, the following recommendations are suggested for consideration:

- Further detailed design should be undertaken considering inputs from residents and stakeholders who have
 raised issues to achieve a suitable outcome that meets project objectives and addresses community needs.
 In particular, some sections of the planned route attracted the most comments and will require further
 consideration by the Town. These were:
 - o The location of the proposed cul-de-sac treatment on Whitfield Street between Old Perth Road and Palmerston Street impact on service/delivery vehicle movements
 - Continuation of red asphalt treatment through raised intersections where the safe active street has priority (Palmerston Street, Deakin Place, Reid Street)
 - The introduction of slow points or raised plateaus on other streets that intersect the safe active street route (Bridson Street and Watson Street)
 - o Review of the location and form of crossing of Old Perth Road
 - o Review of the safe active street route between Guildford Road and Old Perth Road
 - o Consideration of slow point design treatments either side of Bassendean Primary School
- The above issue areas should also form a key component of the peer review process which will be led by DoT and will enable input from design professionals external to the Town of Bassendean and DoT.
- Wayfinding options should be looked at to highlight the destinations linked by the safe active street.
- Additional and improved linkages and end of trip infrastructure should be incorporated into the further planning of the project to ensure people have a secure place to lock their bike at key destinations along the safe active street route.
- An ongoing community engagement program developed by DoT and the Town of Bassendean should be implemented to maximise the communities understanding and usage of the safe active street.





2. INTRODUCTION

2.1 Background to Safe Active Streets Program

The Department of Transport (DoT) is the lead agency in the planning, development, implementation and promotion of cycling in Western Australia.

The Western Australian Bike Network Plan (WABNP) 2014 -31 provides a blueprint for the development of metropolitan and regional cycle facilities to support bicycle trips. The aim is to increase cycle trips for transport purposes (i.e. to work, shops and school) and the plan focuses on a network of routes to facilitate this.

In March 2015, DoT together with the RAC, hosted a Cycling Imagineering Workshop and Ministerial Roundtable Dinner with stakeholders and two visiting Dutch transport planners. The aim was to explore innovative options to provide a safe and connected cycling network for people of all ages in Perth and regional towns.

A key outcome of the workshop and roundtable dinner was the State Government commitment to a demonstration Safe Active Streets program that would aim to create safe and comfortable riding environments for bike riders with all levels of experience.

Since 2015 the Safe Active Street program has evolved from its initial focus on safer routes for bike riders, to a program that seeks to create local family oriented routes, which through design interventions and enhanced landscaping seek to improve safety and increase amenity to encourage people to walk, cycle and activity use the street space.

The key objectives of a Safe Active Street are:

- To create a quiet, low traffic, low speed local street
- Designed to allow people in cars and on bikes to share the street safely
- Safe and comfortable for people walking and riding bikes "from 8-80 years old"
- An active travel connection to schools, shops, places, and where people live
- A family oriented route that offers more options for local trips and daily commutes
- Landscaped to increase amenity for people walking, riding and living on the street.

The key design features of Safe Active Street to achieve these objectives are:

- Speed limits are set to 30km/h down from the standard 50km/h on local residential streets.
- Speed reduction treatments are installed at regular intervals along the route typically treatments include single lane slow points, raised intersections, filtered permeability (cul-de-sacs) and change of priority.
- Travel way widths are reduced to approximately 4.5m to allow two-way movement of vehicular traffic and slow speeds.
- Travel way widths through single lane slow points are reduced to approximately 3.0m to allow one-way movement of vehicular traffic through the slow points to slow vehicle speeds.
- On-street parking is typically provided on one side of the street only the location of on-street parking is typically alternated from one side of the street to the other either side of a single lane angled slow point.
- Where possible additional landscaping is provided to increase amenity for people walking, riding and living
 on the street the additional landscaping can be provided through widened verges, planted islands at slow
 point treatments and planted islands at buildout treatments at the end of on street parking areas.

2.2 Safe Active Streets Pilot Projects

The pilot program has been developed to facilitate learning around what works and what doesn't within the Perth context by trialing design approaches based on best practice alongside elements tailored to local settings.





In 2015 four local authorities agreed to take part in pilot projects, selected on the basis of:

- achieving the desired outcomes of the program
- constructability in the short term
- the option to extend to a longer route/area
- high level support from executive staff and elected members within local government.

The projects progressed as pilots were:

- Leake and May Streets, Bayswater (Bike Boulevard / Safe Active Street project)
- Shakespeare Street, Mount Hawthorn (Bike Boulevard / Safe Active Street project)
- Surrey Road, Belmont (Bike Boulevard / Safe Active Street project)
- Robertson Road Cycleway, Joondalup (connecting stations and schools project).

A further seven projects are now in development by DoT and local government authorities. Ongoing monitoring and evaluation of these projects is underway and will result in the development of design guidelines over time to inform the delivery of Safe Active Streets going forward.

Images of the three pilot Bike Boulevard/Safe Active Street projects are shown in Figure 1.

Figure 1 Images of the three pilot Bike Boulevard/Safe Active Street projects (source: Flyt, 2017)











PROJECT BACKGROUND

The Town of Bassendean were successful in its application for funding by DoT for the delivery of the Project Scope and Concept Design of the Whitfield Safe Active Street (SAS) project. Following this successful application for funding, the Town commissioned Flyt in March 2017 to develop a concept design for the Whitfield SAS project.

The project included the development of a high-level schematic design of the preferred route highlighting opportunities and constraints and possible Safe Active Street treatments and cross-sections, as well as the development of a concept design for consultation with Elected Members and community engagement.

In addition, a high-level cost estimate was developed, and Flyt worked alongside a consultant hydrologist to identify water sensitive urban design concepts that could be incorporated into the detailed design of the proposed Safe Active Street speed reduction treatments.

In October 2017, Flyt presented to the Town of Bassendean's Liveable Town Advisory Committee, outlining the project and the concept design. In January 2018, Flyt were commissioned by the Town to undertake community engagement for the Whitfield SAS project.

This report outlines the community consultation undertaken in February and March 2018.

3.1 Context of the Whitfield Safe Active Street Project

The proposed Whitfield SAS project is part of a larger Safe Active Street program being rolled out across Perth, led by the Department of Transport (DoT). The Safe Active Street program aims to provide more options for people and help to achieve the transport goals for Perth, and the program aims to create safe and comfortable walking, riding and street activity environments for the local community.

The Town of Bassendean recognise that the aims of the Safe Active Street program are aligned with many of the strategic priorities within the Town's *Strategic Community Plan 2017-2027*. In addition, the *Town's Local Bike Plan 2012* identified Whitfield Street as a local connection suitable for a 'neighbourhood greenway' treatment, this style of treatment is now referred to as a Safe Active Street.

3.1.1 Town of Bassendean Strategic Community Plan 2017-2027

The Town's Strategic Community Plan was adopted in May 2017 following extensive community consultation from July to September 2016, which resulted in 1,200 responses. A further 80 community members attended workshops in November 2016. The Strategic Community Plan is premised on the sustainability principles within five key themes:

- Social
- Natural environment
- Built environment
- Economic
- Good governance.

In accordance with the Department for Local Governments and Communities legislated Integrated Planning and Reporting Framework, the Town will use the Strategic Community Plan to guide and structure its daily business. Feedback from the community via a survey and community engagement workshops consistently communicated eighteen aspects that the community value the most, of these three are clearly aligned with the aims of the Safe Active Street program:

- Flow and connection i.e. bike paths, footpaths, train stations, communication
- <u>Improving streetscapes</u> i.e. tree canopy retention, footpaths, verges, street lighting, and pedestrian movements and safety





• <u>Community activation of spaces across all neighbourhoods within the Town</u> – i.e. community gardens, open space improvement.

The Town took the eighteen aspects that the community value the most and developed these into a series of objectives and strategies around the sustainability principles within the five key themes. Those objectives and strategies that clearly align with the aims of the Safe Active Street program are:

Strategic Priority 1: Social

- Objective 1.2 Ensure all community members have the opportunity to be active, socialise and be connected
 - Strategy 1.2.1 Provide accessible facilities that support leisure, learning and recreation for people of all ages
- Objective 1.3 Plan for a healthy and safe community
 - o <u>Strategy 1.3.1</u> Facilitate safer neighbourhood environments
 - o Strategy 1.3.2 Promote and advocate community health and well-being

Strategic Priority 3: Built Environment

- Objective 3.2 Enhance connectivity between places and people
 - o Strategy 3.2.1 Connect the Town through a safe and inviting walking and cycling network
 - o Strategy 3.3.2 Advocate for improved and innovative transport access and solutions
 - o Strategy 3.2.3 Enhance the liveability of local neighbourhoods
 - o Strategy 3.3.2 Enhance road safety through design
- Objective 3.3 Enhance the Town's appearance
 - o Strategy 3.3.1 Improve amenity and public realm

Strategic Priority 5: Good Governance

- Objective 5.2 Proactivity partner with the community and our stakeholders
 - o Strategy 5.2.5 Engage and communicate with the community

3.1.2 Town of Bassendean Local Bike Plan 2012

The Town's Local Bike Plan was prepared in September 2012 and identified the Whitfield Street corridor as being suitable for a 'neighbourhood greenway' treatment, this style of treatment is now referred to as a Safe Active Street. The Local Bike Plan outlines the key features of a neighbourhood greenway:

- Road closures and traffic calming devices to reduce traffic volumes and speeds
- High quality shared paths between road sections to create seamless linkages along a route
- Pavement markings, such as bicycle symbols, which guide cyclists on their positioning and remind motorists of the presence of cyclists
- Reversal of priorities at minor intersections to give the greenway priority
- Improved crossings at busy roads where the greenway cannot be given priority e.g. large refuge islands, wombat crossings.

These key features are now also the corner stones of the design interventions to deliver Safe Active Streets.

The Local Bike Plan recommended that Whitfield Street is the first greenway to be trialled in Bassendean. The street corridor is recommended for such a treatment because of the connection it provides to a range of land uses and the grades along the street are relatively flat compared to neighbouring streets.

The Local Bike Plan outlined an example of how a greenway along the Whitfield Street corridor might look. The design features suggested included:

 Shared path or protected, two-way cycle (Copenhagen) lane along the western verge, north of Old Perth Road





- A wombat (raised zebra) crossing at Old Perth Road to give cyclists priority over vehicles at this location.
 Whitfield Street north leg would potentially need to be restricted to left-out-only to maximise safety at this location
- A cul-de-sac with shared pedestrian/cycle connection on Whitfield Street (south) at Old Perth Road. This is considered necessary to reduce traffic volumes on Whitfield Street and maximise safety at the crossing location
- A reversal of priorities at Palmerston Street to give the greenway priority
- A raised platform immediately south of Harcourt Street to slow traffic down in the vicinity of the school and break up an otherwise long, straight section of the street
- Reversal of priorities at Bridson Street
- Construction of a shared path connection between Bridson Street and Watson Street
- Reversal of priorities at Watson Street.

Many of these design features are the corner stone of the Whitfield SAS concept design, which has been subject to community consultation.

3.2 Overview of the Proposed Whitfield Safe Active Street Project

The route of the Whitfield SAS been developed by the Town of Bassendean and supported by DoT through funding by the Department for the delivery of the Project Scope and Concept Design of the project.

The route and initial Town of Bassendean design intent for the safe active street can be summarised as follows:

Primary Safe Active Street Route

- Whitfield Street corridor between Old Perth Road and Ashfield Flats
- On-street safe active street treatment

Route alongside Bassendean Shopping Centre (Hawaiian's Bassendean)

- Whitfield Street corridor between Guildford Road and Old Perth Road
- Off-street shared path treatment

Connection to Success Hill Station/Midland Line Principal Shared Path (PSP)

- Link between Success Hill Station and Whitfield Street via Midland Line PSP, West Road shared path (western side of corridor) and Guildford Road shared path (southern side of corridor)
- Use of existing PSP and existing shared path network

Connection to Ashfield Flats/Sandy Beach Reserve

- Link between southern terminus of Whitfield Street and Sandy Beach Reserve car park via Whitfield Street-West Road shared path connection and West Road shared path (eastern side of the corridor) to Ashfield Flats/Sandy Beach Reserve/Swan River foreshore shared path network
- Use of existing shared path network

Figure 2 shows the proposed Whitfield SAS route.





Figure 2 Whitfield Safe Active Street proposed route (source: Flyt, February 2018)







4. PURPOSE OF CONSULTATION

The Town of Bassendean and DoT have worked together to develop the consultation process for the Whitfield SAS project. The objectives of this consultation period were to:

- Raise awareness of the Safe Active Street program and the constructed pilot projects
- Gather feedback to determine the level of acceptance in the broader community for the Whitfield SAS project
- Directly engage with residents, business owners and landowners along the route to gauge their sentiment towards the Whitfield SAS project
- Consult the community and stakeholders to seek input on the concept design for the Whitfield SAS project.

4.1 Consultation Messages

To meet the objectives set out above, key messages were developed for all communication material.

The primary messages were:

- The Town of Bassendean and DoT have developed a concept design for a Safe Active Street along Whitfield Street
- Community feedback is sought on the concept design and Safe Active Street proposal
- Community feedback will be deliberated alongside other safety, technical and feedback considerations and could influence aspects of the concept design.

Secondary messages relating to Safe Active Streets more generally were:

- Safe Active Streets connect people to local destinations schools, shops, places and where people live
- Safe Active Streets prioritise people walking and cycling along local residential streets
- Safe Active Streets connect people to their neighbours and local community
- Safe Active Streets make bike riding for everyday trips easy and safe
- Safe Active Streets reduce traffic speeds and traffic volumes.

4.2 Targets Audiences and Stakeholders

The Town of Bassendean considered residents, business owners and landowners along the following streets to be major stakeholders in the consultation program, with additional comment sought from other community members:

- Whitfield Street (Guildford Road to Ashfield Flats)
- West Road (Guildford Road to Sandy Beach Reserve)
- Hamilton Street (Guildford Road to Ashfield Flats)
- Old Perth Road (Guildford Road to Brook Street)
- Palmerston Street (Kenny Street to West Road)
- Harcourt Street (Wilson Street to Whitfield Street)
- Bridson Street (Kenny Street to West Road)
- Watson Street (Elder Parade to Bassendean Parade)
- Deakin Street (Hamilton Street to Bassendean Parade)
- Reid Street (Kenny Street to West Road)
- Iveson Place (Reid Street to Ashfield Flats).

The key stakeholders for this project were identified as:

- residents and landowners on impacted streets / in impacted areas
- local schools along or near to the route
- local businesses on the route.





4.3 Community Consultation Program and Methodology

The Town of Bassendean and the DoT worked together to develop a consultation program that met the Town's requirements for consulting with stakeholders.

The methodology involved engaging directly impacted stakeholders (Whitfield Street residents, schools and local businesses) and other Town of Bassendean residents using various consultation methods. Methods included:

- Letter drop to 850 residents, landowners and local businesses on the street sections outlined in Section 4.2, informing them of the project
- Engagement through feedback gathering and information giving via the Town of Bassendean's Your Say interactive web platform
- Promotion of engagement opportunities via the Town's social media channels
- A Thursday evening community information session
- Correspondence with key stakeholders and residents, including Bassendean Primary School and Bassendean Shopping Centre (Hawaiian's Bassendean).

Table 1 outlines the consultation program that was agreed and implemented by the Town and DoT: Table 1 Whitfield SAS consultation program and methodology (source: Town of Bassendean and DoT, January 2018)

Milestone / Opportunity	Action
Community consultation period (4 weeks): Monday 5 February to Monday 5 March 2018	 Letter drop to 850 residents, landowners and businesses along the route regarding opportunity to participate in providing comments and feedback on concept design. Relevant content regarding the project and consultation provided on Town of Bassendean webpages (Your Say interactive web platform). Relevant content regarding the project and consultation promoted on Town of Bassendean social media channels. FAQs and relevant information provided to Town of Bassendean service centre staff and library staff. Feedback forms made available digitally and in print.
Community information session: Thursday 1 March 2018	Community information session held to increase Town of Bassendean and DoTs understanding of stakeholders' positions, reasons and issues. The session helped to increase stakeholder understanding of the project and relevant technical aspects. Session was held at a local community facility near the route. Both the Town of Bassendean and DoT officers were present to answer questions and explain the project.
Council briefing: Mid/late March 2018	Submit engagement findings to Council agenda (consider amended concept design) – if required. Update communications materials based on community feedback (FAQS, map etc.) – if required. Update Town of Bassendean webpages with updated communications material and design – if required. Letter to residents regarding consultation outcomes and Council decision: - Memo to councillors and offer of site walk through - Advice sent to local cycling advocacy groups for promotion





4.3.1 Letter Drop

A letter drop to 850 residents, landowners and local businesses on the street sections outlined in Section 4.2, was completed by Flyt on Friday 2^{nd} February 2018. The letter drop material included the following information:

- Whitfield SAS project information sheet (2 pages)
 - Outlined the community consultation process and provided details of the community session
 - o Provided an overview of the Whitfield SAS project route
- Whitfield SAS project frequently asked questions sheet (6 pages)
 - Outlined what a safe active street is
 - Outlined the project background
 - o Outlined details of the safe active street program
 - o Outlined the context of the safe active street program and Whitfield SAS project
- Whitfield SAS project feedback form (2 pages)
 - o Outlined the community consultation process and provided details of how feedback can be provided
 - Provided an opportunity for respondents to confirm:
 - Do you generally support this project?
 - Do you have any comments, concerns or questions about the project?
 - What street do you live on?
 - Contact details (optional) name, email

Copies of the letter drop material are provided in Appendix 1 and Figure 3 shows the street sections where the letter drop material was delivered.

Figure 3 Street sections where letter drop completed (source: Flyt, February 2017)







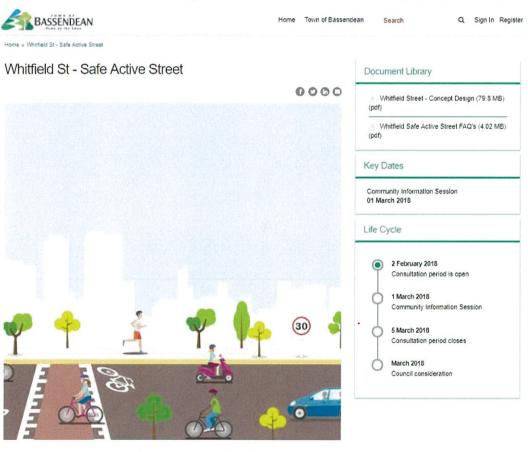
4.3.2 Town of Bassendean's Your Say Interactive Web Platform

The Town of Bassendean's interactive web platform Your Say was utilised to inform the community of the Whitfield SAS project and outline details of the community consultation period. The following information was provided through the Your Say platform:

- Introduction and overview of the Whitfield SAS project
- Option to download a copy of the typical cross sections and concept design (sheets 1-15) by Flyt dated 9 June 2017 copies of the typical cross sections and concept design sheets are provided in Appendix 2
- Option to download the frequently asked questions (6 pages), which formed part of the letter drop information pack
- Details regarding the community information session
- Ability to sign-up to attend the community information session
- Ability to provide on-line feedback in relation to the project and concept design in the same format as the hard copy feedback sheet, which formed part of the letter drop information pack.

Figure 4 shows the Town of Bassendean's Your Say interactive web platform for the project.

Figure 4 Town of Bassendean 's Your Say interactive web platform for Whitfield SAS project (source: ToB, February 2017)



The quiet and leafy streets of Bassendean are great places to walk and ride, with shops, cafes and community facilities close at hand. To improve safety and increase the uptake of walking and cycling in the area, the Whitfield Safe Active Street Project focuses on:

- · Improving access to key community facilities:
- Connecting existing high quality paths to key destinations:
- · Improving crossings at main east-west roads; and
- · Improving signage and wayfinding.

Feedback period will be open until 5pm on Monday 5th March 2018





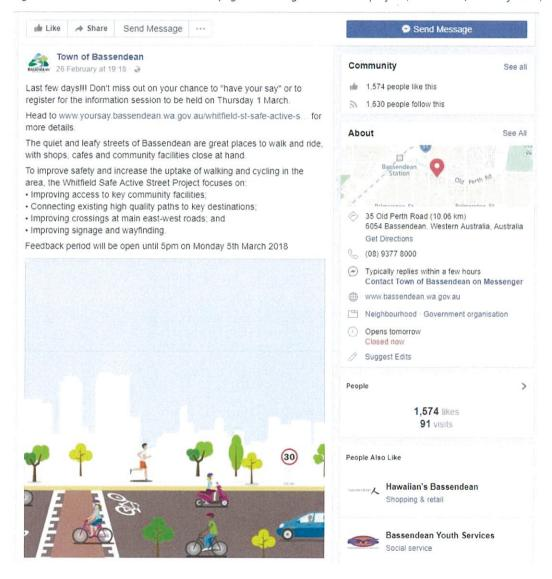
4.3.3 Town of Bassendean's Social Media Channels

The Town of Bassendean's social media channels were utilised to inform the community of the Whitfield SAS project and outline details of the community consultation period. The following information was provided through the Town's Facebook page:

- Introduction and overview of the Whitfield SAS project
- Link to the Town's Your Say interactive web platform, which provides the option to download a copy of the typical cross sections and concept design (sheets 1-15) by Flyt dated 9 June 2017 and download the frequently asked questions (6 pages), which formed part of the letter drop information pack
- Details regarding the community information session.

Figure 5 shows the Town of Bassendean's Facebook page advertising the project.

Figure 5 Town of Bassendean 's Facebook page advertising Whitfield SAS project (source: ToB, February 2017)







4.3.4 Community Information Session

A community information session was held on Thursday 1 March 2018, where Officers from the Town of Bassendean, DoT and members from consultants Flyt, were on hand to provide information, answer questions and gather feedback. Details of the community information session are outline below:

When: Thursday 1 Match 2018

Time: 7pm-9pm

<u>Venue</u>: The Seniors Community Hall, 50 Old Perth Road, Bassendean

The community information session was attendees by the following staff from the Town, DoT and Flyt:

- Town of Bassendean attendees:
 - Ken Cardy, Manager Asset Services
 - o Andreea Balica, Engineering
 - o Nicole Baxter, Engineering
 - Jeremy Walker, Streetscape Environment
- Department of Transport attendees:
 - o Fiona Goodbody, Cycling Team
 - Andrew McClurg, Cycling Team
- Flyt (transport planning consultancy) attendees:
 - o Matt Root, Transport Planner
 - o Chris Swiderski, Transport Planner

The community information session was attended by 31 members of the local community, as well as The Town of Bassendean Mayor and 1 Councillor.

The community information session was structured as follows:

- Session 1 an introductory presentation to all local community attendees (7pm-7.30pm)
- <u>Session 2</u> key topics round table forum to enable all local community attendees to discuss the project and the concept design in more detail with members of the team from the Town, DoT and Flyt (7.30pm-9pm).

<u>Session 1 – Introductory Presentation</u>

An introductory presentation was jointly delivered by Cr Renée McLennan (Town of Bassendean Mayor), Fiona Goodbody (DoT Cycling Team) and Matt Root (Flyt Transport Planner).

The presentation covered the following areas (note: details in brackets indicates the presenter of the information):

- Welcome to attendees and outline the purpose of the community information session (Town)
- Overview of the Whitfield SAS projects value to the Town (Town)
- Overview as to why Whitfield Street is suitable for a safe active street treatment (Town)
- Overview of the land use context along the route (Town)
- Details of what is a safe active street and what treatments can be used to deliver them (DoT)
- Overview of the safe active street program (DoT)
- Outline of the next steps for the project (DoT)
- Outline of the proposed safe active street route (Flyt)
- Outline of the proposed safe active street treatments (Flyt)
- Outline of the proposed typical safe active street cross sections (Flyt)
- Overview of the three safe active street pilot projects delivered in Perth to date (Flyt)
- Overview as to why community feedback is important, and the role it will play moving forward (Flyt).

A copy of the presentation slides is provided in Appendix 3.





Session 2 - Key Topics Round Table Forum

A round table forum was held following the presentation, to enable the local community attendees to discuss the project and concept design in more detail with members of the team from the Town, DoT and Flyt.

At the end of the third week of the four week community consultation period, Flyt reviewed the 48 feedback responses received by that date (by 25 February 2018), and it was noted that the following five key topics were consistently raised in the community feedback:

- Walking, bike riding and accessibility
- Streetscape and amenity
- Parking
- Intersections and filtered permeability (cul-de-sacs)
- Speed reduction treatments.

Based on the feedback responses received by the 25 February 2018 and the five key topics raised in the feedback, it was agreed between the Town and DoT that the round table forum would consists of a facilitated table for each of the five key topics.

The Flyt team produced a series of presentation/talking point materials for each of the tables, in order to assist with the dialogue between the local community attendees and the table facilitators, in order to draw out the important aspects of community feedback around each key topic.

In addition to the five facilitated tables, the Flyt team produced the concept design on a large single sheet, which was setup in a side room within the venue to enable attendees to view the proposed route as a singular continuous route (rather than having to read across 15 concept design sheets).

Table 2 provides details of the facilitators from the Town, DoT and Flyt allocated to the key topic tables, as well as providing details of the expert team members that has a roving roll to meet with local community attendees and discuss the project and concept design in more detail.

Table 2 Key topic tables / table facilitators and experts with roving rol	Table 2 Key t	topic tables /	table	facilitators and	experts with	rovina roll
---	---------------	----------------	-------	------------------	--------------	-------------

Key Topic Tables	Table Facilitator
Walking, bike riding and accessibility	Andrew McClurg – DoT Cycling Team
Streetscape and amenity	Jeremy Walker – Town of Bassendean Streetscape/Environment Team
Parking	Ken Cardy – Town of Bassendean Manager Asset Services
Intersections and filtered permeability (cul-de-sacs)	Nicole Baxter – Town of Bassendean Engineering Team
Speed reduction treatments	Chris Swiderski – Flyt Transport Planner
Expert Roving Roll	Expert
Roving roll to discuss the project and	Fiona Goodbody – DoT Cycling Team
concept design in more detail with the	Andreea Balica – Town of Bassendean Engineering Team
local community attendees	Matt Root – Flyt Transport Planner

4.4 Communication and Consultation Plan

A Communications and Consultation Plan has been developed by DoT and the Town of Bassendean, which outlines further details of stakeholders, communication channels, timings, issues and proposed responses. The two organisations continue to meet regularly to coordinate the implementation of the plan.





CONSULTATION OUTCOMES

An overview of the responses/attendance following the various forms of engagement is outlines in Table 3. Table 3 Whitfield SAS consultation activity and number of responses/attendance

Activity	Response or Attendance
Letter drop to local residents, landowners and	850 envelopes delivered – letter drop pack included:
businesses	 Whitfield SAS project information sheet Whitfield SAS project frequently asked questions sheet Whitfield SAS project feedback form
	32 hard copy survey/feedback form responses
Engagement through the Town of Bassendean's Your Say interactive web platform	61 online survey/feedback form responses
Community information session on Thursday 1	31 community member attendees
March 2018 (7pm-9pm)	8 project team member attendees
	Attendance by the Town of Bassendean Mayor and 1 Councillor
Correspondence with key stakeholders and residents, including Bassendean Primary School and Bassendean Shopping Centre (Hawaiian's Bassendean)	The Town of Bassendean led direct engagement with Bassendean Primary School and Bassendean Shopping Centre (Hawaiian's Bassendean).
	At both locations display boards were used to advertise the community information session on Thursday 1 March 2018.

5.1 Assessment Methodology

Printed feedback forms included space to allow respondents to indicate whether they generally supported the project or not, and to indicate what street they live on.

The Town of Bassendean's interactive web platform Your Say survey/feedback form required respondents to indicate whether they generally supported the project or not, and to indicate what street they live on.

Both printed and on-line feedback forms allowed respondents to provide detailed comments on the project (including the concept design).

The community consultation period was open for four weeks between 5 February and 5 March 2018. Any correspondence received after the 5 March 2018 will still be considered as the design develops, however is not included in this consultation report.

5.2 Overview of Submissions and Response Numbers

The community response statistics and issues raised during the consultation on the concept design are presented in the following sections. There were:

- 32 hard copy survey/feedback form responses
- 61 online survey/feedback form responses
- 93 Total Individual Responses





5.2.1 General Support or Otherwise for the Project

Both the hard copy survey/feedback form and the online survey/feedback form asked respondents to indicate if they generally supported or not the project. Statistics relating to responses to this question are provided below, and the level of support is assumed from the context of the comments under the categories of "generally supportive", "generally not supportive" or "not clear".

- Table 4 show the statistics for online responses
- Table 5 shows the statistics from hardcopy responses
- Table 6 shows the combined statistics for online and hardcopy responses
- Table 7 shows the statistics for responses from residents along Whitfield Street
- Table 8 shows the statistics for responses from residents from all other streets (non-Whitfield Street)

Table 4 Online survey / feedback form responses

Level of Support for Project	No. of Responses	% of Responses
Generally support the project (incl. with some changes)	48	79%
Generally don't support the project	13	21%
Not clear / not stated	0	0%
TOTAL	61	100%

Table 5 Hardcopy survey / feedback form responses

Level of Support for Project	No. of Responses	% of Responses
Generally support the project (incl. with some changes)	18	56%
Generally don't support the project	10	31%
Not clear / not stated	4	13%
TOTAL	32	100%

Table 6 Total online and hardcopy survey / feedback form responses

Level of Support for Project	No. of Responses	% of Responses
Generally support the project (incl. with some changes)	66	71%
Generally don't support the project	23	25%
Not clear / not stated	4	4%
TOTAL	93	100%

Table 7 Whitfield Street residents – total online and hardcopy survey / feedback form responses

Level of Support for Project	No. of Responses	% of Responses
Generally support the project (incl. with some changes)	25	64%
Generally don't support the project	12	31%
Not clear / not stated	2	5%
TOTAL	39	100%

Table 8 Non-Whitfield Street residents - total online and hardcopy survey / feedback form responses

Level of Support for Project	No. of Responses	% of Responses
Generally support the project (incl. with some changes)	41	76%
Generally don't support the project	11	20%
Not clear / not stated	2	4%
TOTAL	54	100%





5.2.2 Key Positives, Concerns and Issues Raised

Those who supported the proposed Whitfield SAS project generally noted the following positives:

- Slowing vehicles down along the street excessive vehicle speeds is considered to be an issue along many of the local residential streets in the Town.
- The cul-de-sac removes the through movement of delivery vehicles along Whitfield Street between Palmerston Street and Old Perth Road.
- Safe active street treatments will make the street more pleasant for walking and recreation.
- It should be the typical design approach to residential street design across the entire Town.
- It will make the street a pleasant and safe environment to bike with children to Sandy Beach Reserve.
- Improvements to amenity along the corridor through enhanced verge treatments and new street trees the use of native vegetation and street trees is important.
- The project helps the Town promote walking and cycling for a range of trip purposes.
- Provides opportunities for active use of the street space.

Those who supported the proposed Whitfield SAS project also raised some concerns including:

- Potential to extend the on-street safe active street treatment to the section of Whitfield Street between Old Perth Road and Guildford Road.
- Potential to make the safe active street one-way, or sections of the safe active street one-way to reduce through movement traffic along the route.
- Issues regarding on-street and verge parking around the intersection of Old Perth Road and Whitfield Street (south of Old Perth Road), impacting on sightlines at the crossover into the 85 OPR Apartments complex car park on Whitfield Street.
- Important to slow vehicles on streets which cross the safe active street route.
- Potential impact of increasing traffic volumes on surrounding streets.
- The Police using the 30km/h speed limit to infringe speeding motorists simply in order to collect revenues.
- Verge parking around Bassendean Primary School at school drop-off and pick-up times, leading to dangerous driving behaviors.
- Water sensitive urban design should feature in all additional planted areas created by the project.

Those who objected to the proposed Whitfield SAS project generally raised the following issues:

- The project would encourage more cyclists to use the street, which will cause a disturbance.
- The negative impact the project would have on parking around Bassendean Primary School and the impact it would have on the school drop-off/pick-up.
- Budgets should be spent on separate bike paths and not on shared biking environments such as safe active streets.
- Potential impact on surrounding streets as a result of traffic and delivery trucks re-routing from the section of Whitfield Street between Palmerston Street and Old Perth Road (as a result of the proposed cul-de-sac treatment).
- Noise pollution impacts on local residents when vehicles go over raised plateau intersections.
- Impact on delivery/service vehicles to the 85 OPR Apartments complex (vehicular access off Whitfield Street) –
 large trucks require access to the rear laneway behind the complex and there is insufficient kerbside space for
 collection of bins).
- Limited cyclists currently use the corridor and other streets provide better routes to connect to the existing bike network.
- On-street parking is heavily used along the corridor and any further loss of on-street parking would cause parking issues along the corridor and along surrounding streets.





5.3 Overall Issues Raised and Mitigation

The most common issues identified throughout community consultation are recorded in the Table 9 below, and a response to each issue has been developed which reflects an approach that the Town of Bassendean and DoT could adopt to mitigate the issues raised.

A full list of online survey/feedback form responses received during the community consultation period (5 February to 5 March 2018) is included in Appendix 4.

A full list of hardcopy survey/feedback form responses received during the community consultation period (5 February to 5 March 2018) is included in Appendix 5.

Table 9 Whitfield SAS consultation overall issues raised and mitigation

Issue Raised

Issues associated with the proposed cul-de-sac treatment along Whitfield Street between Palmerston Street and Old Perth Road:

- Restricts access for delivery vehicles to commercial premises
- Potential access issues for delivery/service vehicle access to the 85 OPR Apartments complex
- Potential access issues for weekly collection of waste bins – limited kerbside space for bin collection

Response / Mitigation

Based on the online/hardcopy feedback and discussions with community information session attendees; broadly it appears that local residents who live within the vicinity of the proposed cul-de-sac treatment are supportive of the proposal, whilst local business owners do not support the proposal.

The location of the proposed cul-de-sac was carefully considered in order to split the section of Whitfield Street between Palmerston Street and Old Perth Road into two parts with different functions:

- Northern section would be accessed via Old Perth Road and provide vehicular access to the buildings with frontages on Old Perth Road (three single residential properties would still be access off this street section)
- Southern section would be accessed via Palmerston Street and provide vehicular access to five single residential properties

The cul-de-sac treatment would remove through traffic movements from this street section and provide the following benefits:

- Remove large delivery vehicles from what is a residential street – large Toll trucks use the street to access Bassendean Shopping Centre (Hawaiian's Bassendean)
- Reduce the volume of traffic past the 85 OPR
 Apartment complex car park crossover which will improve safety for exiting vehicles

In order to accommodate kerbside bin collection for the 85 OPR Apartment complex, the Town may need to consider the removal of the southern most embayed car parking bay of the four bays adjacent to the apartment complex on Whitfield Street. The removal of one car parking bay should provide sufficient hardstand area for kerbside bin collection.





Continuation of red asphalt treatment through raised intersections where the safe active street has priority (Palmerston Street, Deakin Place, Reid Street).

Response / Mitigation

The Town should consider the continuation of the red asphalt through the raised intersections where the Whitfield SAS has priority, these are:

- Palmerston Street and Whitfield Street intersection
- Deakin Place and Whitfield Street intersection.
- Reid Street and Whitfield Street intersection.

The continuation of the red asphalt treatment may help to reinforce the priority of the safe active street route and provide an edge line that reinforces the stopline on the minor approaches to these intersections.

The Town should consider this issue in combination with any response relating to this matter from the DoT peer review process.

Introduction of slow points or raised plateaus on other streets that intersect the safe active street route. Raised plateaus have been proposed on the approach to the safe active street route from all intersecting streets where there is proposed to be a change in priority, these are:

- Palmerston Street approach to Whitfield Street
- Reid Street approach to Whitfield Street

The Town could consider the introduction of raised plateaus on the approach to Whitfield Street from Bridson Street and Watson Street, if the Town do not consider the proposed raised intersections in these locations as sufficient to slow vehicle speeds.

When considering this issue the Town should review the different levels of priority along the Bridson Street and Watson Street corridors:

- Bridson Street has priority from Kenny Street through to West Road and could benefit from additional raised plateaus either side of the proposed raised intersection at Whitfield Street – particularly to the west of Whitfield Street
- Watson Street only has priority between Hamilton Street and West Road – there may be limited benefit in additional raised plateaus either side of the proposed raised intersection at Whitfield Street

The Town should consider this issue in combination with any response relating to this matter from the DoT peer review process.





Issues relating to Old Perth Road and Whitfield Street intersection:

- Sightlines for turning traffic (issues with trees in the median islands)
- Impacts of large delivery vehicles turning at the intersection

Response / Mitigation

A number of respondents noted the poor visibility for all road users at the intersection and the restricted sightlines cause by the trees in the median islands. A number of respondents proposed the realignment of Old Perth Road to improve visibility – this is outside of the scope of this project and would not seem feasible given the built form surrounding the intersection.

The Town is aware of the use of the intersection by large delivery vehicles and designed the left turn from Whitfield Street into Old Perth Road towards West Road with a traversable median to accommodate that particular movement for delivery vehicles.

The concept design has sought to work within the built form constraints imposed by the issues raised above and proposes a raised crossing to the east of the Whitfield Street and Old Perth Road intersection that should achieve clear sightlines for those using the crossing and vehicles approaching the crossing.

The Town should consider the issues around this intersection in combination with any response relating to this matter from the DoT peer review process.

Widen the proposed shared path route between Old Perth Road and the Midland Line Principal Shared Path (PSP) – particularly adjacent to Bassendean Shopping Centre (Hawaiian's Bassendean).

The Town should consider during the 85% design process, where possible trying to achieve a shared path width of 3.0m (the concept design is based upon a 2.5m shared path width).

Consideration should be given to the impact on existing verge widths, street tress and utilities (most notably above ground power and street lighting).

The Town should consider this issue in combination with any response relating to this matter from the DoT peer review process.

Widen the proposed shared path route between the southern end of Whitfield Street and Sandy Beach Reserve. The Town should consider during the 85% design process, where possible trying to achieve a shared path width of 3.0m (the concept design is based upon a 2.5m shared path width).

Consideration should be given to the impact on existing verge widths, street tress and utilities (most notably above ground power and street lighting).

The Town should consider this issue in combination with any response relating to this matter from the DoT peer review process.





Proposed re-routing of the shared path connection between Old Perth Road and Guildford Road via West Road and a shared path along the front of Bassendean Shopping Centre (Hawaiian's Bassendean)

Response / Mitigation

The Town's original design intent for this project (provided to Flyt at the beginning of the concept design development process), was for a route that included the connection between Old Perth Road and Guildford Road via the Whitfield Street corridor. This route is consistent with the alignment of the Whitfield Street neighbourhood greenway treatment identified within the Town's Local Bike Plan 2012.

The Town should review the alternative alignment via West Road and determine which route option (either via Whitfield Street or via West Road between Old Perth Road and Guildford Road) meets the majority of the objectives of the proposed safe active street route. It is likely that this review was completed in 2012 during the development of the Town's Local Bike Plan.

Whilst the proposed route alignment via a shared path along the eastern side of Whitfield Street crosses three crossovers into Bassendean Shopping Centre (Hawaiian's Bassendean), which provide access to smaller car parking areas and delivery vehicle loading docks, the alternative route via a shared path along the western side of West Road would cross two crossovers into Bassendean Shopping Centre (Hawaiian's Bassendean), which are the two primary access points to the shopping centres car parking.

Proposed re-routing of the on-street Whitfield SAS route between Reid Street and Ashfield Flats via an off-street shared path treatment along Reid Street and down West Road. Issues raised:

- Residents on the section of Whitfield Street between Reid Street and Ashfield Flats do not want a footpath installed along the eastern side of the street – residents do not want an increased number of pedestrians along this section of street.
- Residents on the section of Whitfield Street between Reid Street and Ashfield Flats do not want a safe active street treatment along this section of street – residents do not want an increased number of cyclists along this section of street because it is considered dangerous with movements of trailers and boats into and out of residential crossovers.

Feedback responses were received from residents in the section of Whitfield Street between Reid Street and Ashfield Flats that they do not support the safe active street proposal because they do not want additional pedestrian and cyclist activity along that street section, which they feel would be the outcome of the safe active street proposals.

Responses received during the community information session were that the presence of additional pedestrians and cyclists could increase anti-social behaviour, criminal activity and create a dangerous road environment.

International research suggests that increase pedestrian and cyclist activity in an area reduces anti-social behavior and criminal activity due to the passive surveillance by those walking and cycling along the street provide.

The presence of pedestrians or cyclists within a residential street environment should not make the movement of trailer or boats into and out of residential crossover more dangerous. Pedestrians and cyclists are using the street now and as such due care and attention for all road users should be taken at all times when entering and exiting residential crossovers.





Response / Mitigation

The proposed re-routing of the on-street Whitfield SAS route between Reid Street and Ashfield Flats via an off-street shared path connection along Reid Street and down West Road is considered to be less desirable for pedestrians and cyclists for the following reasons:

- This route would require combined pedestrian and bike crossings of Reid Street and West Road, which are not required as part of the original proposed route.
- The location of the combined pedestrian and bike crossings would be close to the Reid Street and West Road intersection. The restricted sightlines within the vicinity of this intersection would make it difficult to install crossings in locations that have clear sightlines.
- The proposed route provides priority for the safe active street corridor across Reid Street, which has average weekday traffic volumes of 1,950 vehicles. The suggested alternative route would not provide priority to pedestrians or cyclists across Reid Street which has a significant traffic flow.

Based on the rationale set out above, the alternative route is considered to be less desirable for users of the safe active street corridor and less safe for users of the safe active street corridor.

As such the proposed route is considered to provide a corridor this offers priority to users of the safe active street, and is a safe and intuitive route for users of the safe active street.

Impact on the concept design of regular localised flooding at the corner of Bridson Street and Whitfield Street

The Town should consider during the 85% design process, the impacts of regular localised flooding along the proposed safe active street route and the opportunities that this project may offer in order to address the impacts of the flooding through water sensitive urban design outcomes, such as raingardens.

Consideration in relation to the design of slow point treatments along Whitfield Street either side of Bassendean Primary School, to ensure bike movements are not restricted during school drop-off and pick-up times A number of respondents noted that the proposed single lane parallel slow points on Whitfield Street either side of Bassendean Primary School could lead to cyclists being delayed for an extended time during peak school drop-off/pick-up times, when traffic movements are at their peak and cyclists do not feel comfortable attempting to take priority through the slow point treatment.

The Town should consider during the 85% design process, the use of kerbside bike bypass lanes in these locations to provide bike priority (as per the Surrey Road slow point treatments).





Issue Raised Response / Mitigation Proposed use of 'Local Traffic Only' signs along As part of the wider Safe Active Street Program the DoT have the safe active street route sought to reduce road signs wherever possible to ensure the street environment does not become 'cluttered' as a result of safe active street designs. It is unlikely that the use of 'Local Traffic Only' signs would significantly reduce through traffic along a safe active street corridor which is proposed to include significant speed reduction treatments such as raised plateau intersections and single lane slow point treatments. Limited local community desire for additional Based on the feedback from attendees at the community street furniture along the corridor information session, there is limited support for additional street furniture along the route, as such additional seating/benches. Based on this community feedback, then the Town should not consider designing spaces along the safe active street route to accommodate additional seating/benches. The Town should

Location of slow point treatments along Whitfield Street and their impact on residents towing larger items such as trailers, boats and caravans The Town should consider during the 85% design process, the exact location of slow point treatments along the route.

continue to locate these facilities in existing recreational spaces.

At such time that the Town have a clear understanding of the proposed location of slow point treatments, then the Town should seek to meet on-site with residents where a slow point is proposed to be outside of their property. This is to ensure access is maintained and residents clearly understand why a particular location has been selected for a slow point treatment.

Additional issues raised during the community consultation period, which are not directly related to the Whitfield SAS project, but should be noted by the Town include:

- A number of respondents raised as an issue the restricted left in only access from Guildford Road into the Bassendean Shopping Centre (Hawaiian's Bassendean) car park/delivery vehicle loading dock, at the northern end of the shopping centre. This arrangement forces exiting delivery vehicles to use the Whitfield Street corridor to exit via Old Perth Road. It was suggested by respondents that a left in / left out access with Guildford Road should be sought to remove some of the delivery vehicle movements from Whitfield Street and Old Perth Road. This issue should be considered by the Town and discussed with Bassendean Shopping Centre (Hawaiian's Bassendean) and Main Roads WA as required.
- A number of respondents raised an issue with the lack of car parking facilities in the vicinity of Palmerston Square an option that was noted by a few respondents was to provide angled car parking along the western side of Whitfield Street, between the existing kerbline and the low wooden fence within the park.





- A number of respondents raised an issue with no formal footpath within Palmerston Square, making access to the play park difficult when the park becomes water logged or the grass is wet/long an option that was noted by a few respondents was to provide a formal footpath along the northern side of the park between Whitfield Street and Hamilton Street passing by the play park.
- A few respondents raised an issue with the lack of parking at Sandy Beach Reserve and the potential nature play facility proposed for Sandy Beach Reserve leading to additional parking pressure in the local area and people parking in the section of Whitfield Street between Reid Street and Ashfield Flats and walking to the nature plat facility. This is considered unlikely given the walk distance between these locations (minimum 550m walk) and the available unrestricted on-street parking along West Road much closer to the proposed nature play facility. In addition, the safe active street proposal does not make this section of Whitfield Street any more or less attractive for people wishing to park and walk to any future nature play facility than is the case if the street remains in its current form where unrestricted kerbside parking is available along the entire street section.





RECOMMENDATIONS

The Town of Bassendean will make a final decision on the outcome and design of the project. However, the following recommendations are suggested for consideration:

- Further detailed design should be undertaken considering inputs from residents and stakeholders who have
 raised issues to achieve a suitable outcome that meets project objectives and addresses community needs.
 In particular, some sections of the planned route attracted the most comments and will require further
 consideration by the Town. These were:
 - The location of the proposed cul-de-sac treatment on Whitfield Street between Old Perth Road and Palmerston Street impact on service/delivery vehicle movements
 - Continuation of red asphalt treatment through raised intersections where the safe active street has priority (Palmerston Street, Deakin Place, Reid Street)
 - The introduction of slow points or raised plateaus on other streets that intersect the safe active street route (Bridson Street and Watson Street)
 - Review of the location and form of crossing of Old Perth Road
 - o Review of the safe active street route between Guildford Road and Old Perth Road
 - Consideration of slow point design treatments either side of Bassendean Primary School
- The above issue areas should also form a key component of the peer review process which will be led by DoT and will enable input from design professionals external to the Town of Bassendean and DoT.
- Wayfinding options should be looked at to highlight the destinations linked by the safe active street.
- Additional and improved linkages and end of trip infrastructure should be incorporated into the further
 planning of the project to ensure people have a secure place to lock their bike at key destinations along the
 safe active street route.
- An ongoing community engagement program developed by DoT and the Town of Bassendean should be implemented to maximise the communities understanding and usage of the safe active street.





Appendix 1 – Letter Drop Material

- Whitfield SAS Project Information Sheet (2 pages)
- Whitfield SAS Project Frequently Asked Questions Sheet (6 pages)
- Whitfield SAS Project Feedback Form (2 pages)







Town of Bassendean

WHITFIELD SAFE ACTIVE STREET PROJECT

The quiet and leafy streets of Bassendean are great places to walk and ride, with shops, cafes and community facilities close at hand. To improve safety and increase the uptake of walking and cycling in the area, the Whitfield Safe Active Street Project focuses on:

- Improving access to key community facilities;
- Connecting existing high quality paths to key destinations;
- · Improving crossings at main east-west roads; and
- Improving signage and wayfinding.

For more information:



www.yoursay.bassendean.wa.gov.au



mail@bassendean.wa.gov.au



9377 9000

Community consultation

You are receiving this information pack because you are a local resident or business owner who may be interested in the Whitfield Safe Active Street Project.

As part of the project, and to support its development, a community feedback period is running until Friday 2 March 2018.

During this period local residents and business owners will receive this information pack which includes an overview of the project, information on the Safe Active Streets Program, a set of responses to frequently asked questions and a feedback form.

These materials, along with the concept design for the project, are available online on the Town of Bassendean's website. Printed copies of the concept design are available by calling the Town on 9377 9000.

Your comments, concerns and questions regarding the project can be provided via the feedback form in this pack, online and at the community information session.

Community information session

We would like to invite you to attend a community information session on 1 March 2018, where Officers from the Town of Bassendean and Department of Transport will be on hand to provide information, answer questions and gather feedback.

Please register for the session at www.yoursay.bassendean.wa.gov.au or by calling 9377 9000.

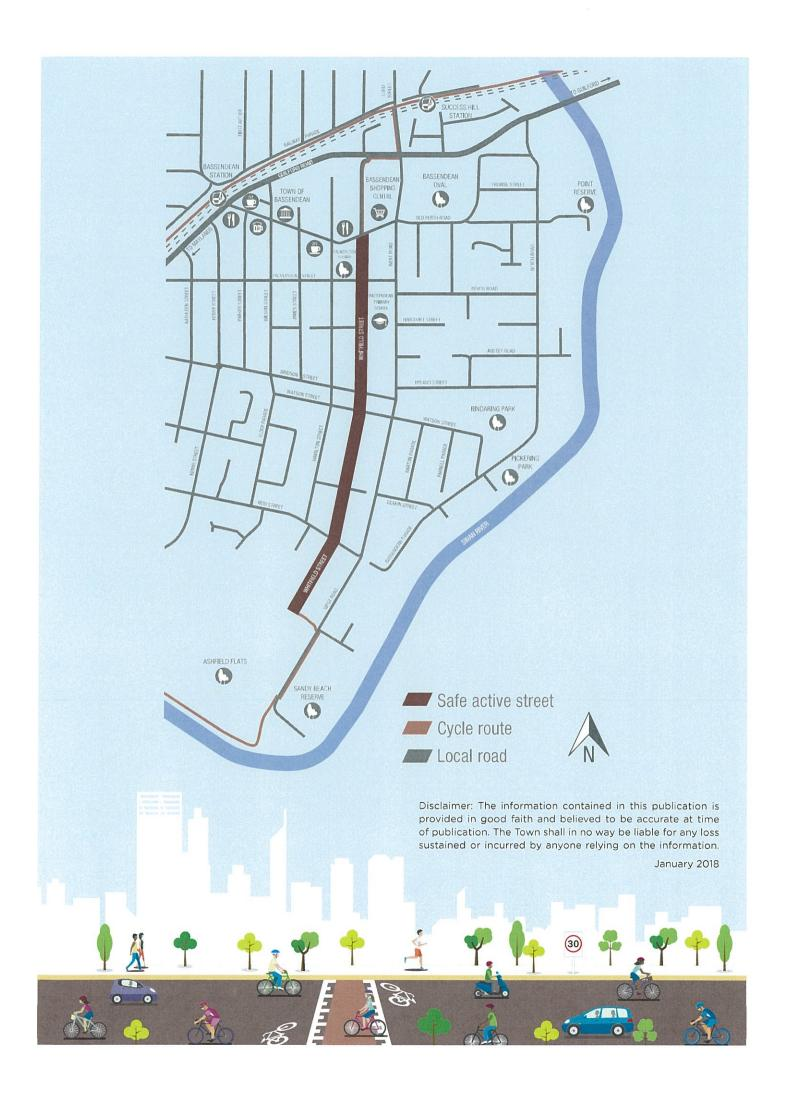
The session details are as follows:

WHEN: Thursday, 1 March 2018

TIME: 7:00 pm

VENUE: The Seniors Community Hall,

50 Old Perth Road, Bassendean







Town of Bassendean

WHITFIELD SAFE ACTIVE STREET PROJECT

Frequently asked questions

What is a safe active street?

Safe active streets create quieter local roads and a safer environment for families, pedestrians and bike riders. The streets have a distinctive look and combine bicycle and vehicle traffic with a maximum speed limit of 30km/h. These features help to identify the street as a route for local trips that are low stress, convenient and enjoyable for walking and cycling.

With the speed limit reduced and the implementation of various traffic calming measures such as raised intersections and slow points, streets become much safer for the community to enjoy.

Additional trees and greenery are also planted to provide shade for street users and improve the visual appeal of the street.

Quiet local streets with low traffic volumes make the ideal locations for safe active streets. Routes are selected based on these requirements and, to ensure they form connections between parks, schools, shops and other community facilities.

What are safe active streets?

Safe active streets are:

local streets with few cars, travelling at low speeds, that prioritise bike riding and enhance conditions for walking.

an important new part of Perth's integrated transport network offering safe and comfortable routes for people riding bikes.

an active transport connection between parks, schools, shops, workplaces and where people live.

part of the Safe Active Streets
Program, providing more
transport options for short
trips and the daily commute.



THE BACKGROUND

Why was Whitfield Street chosen to become a safe active street?

The Whitfield Street corridor was identified in the Town of Bassendean's Local Bike Plan 2012, as being a key local connection that is suitable for a 'neighbourhood greenway' treatment (now referred to as a safe active street).

Whitfield Street runs north to south through the southern half of the Town, and is relatively flat compared to surrounding streets. The corridor provides connections to a range of community facilities and key cycle network routes, including:

- Bassendean Primary School;
- Bassendean town centre and shopping centre;
- Bassendean Station and Success Hill Station (via the existing path network);
- Midland Rail Line Principal Shared Path (via the existing path network);
- Ashfield Flats, Sandy Beach Reserve and the Swan River foreshore (via the existing path network).

THE PROJECT

Why change the street for bikes? People can ride if they want to now.

International research has shown that more people will ride bikes when they feel safe, and that bike routes on streets where speeds are slowed to 30km/h are recommended to maximise safety and increase bike riding.

The Department of Transport is working with local government authorities to deliver a plan across Perth which will connect up a network of bike-friendly routes – safe active streets form part of this network.

Will there be big groups of fast cyclists riding down the street?

Not likely. Whitfield Street does not form part of a designated route for established group rides, which typically use more direct major roads.

Safe active streets are ideal for slow speed riding. The street context and design, including raised intersections and slow points will not encourage groups of fast moving recreational cyclists.

How will people know they are on a safe active street?

When entering the street, blue-and-white safe active street road patches, 30 km/h speed limit signs and raised intersections help to slow traffic and alert people that they are in a bicycle and pedestrian friendly space.

Along the route, bike symbols and red pavement are used to mark out the safe active street and suggest where bikes should ride.

How will you make traffic slow down?

The speed limit along the safe active street is set at 30km/h. Treatments, including raised intersections and slow points, are capable of changing the road environment so that motorists are only capable of driving at a maximum speed of 30km/h.

Can cars pass people riding bikes?

Yes, as per WA road rules a driver may overtake a person riding a bike if there is enough space to do so safely, they have a clear view of the road ahead and they do not exceed the 30km/h speed limit.

The State Government has recently introduced new minimum passing distance laws to protect people riding bikes, who are one of our most vulnerable road users. A driver of a motor vehicle must pass a bike travelling in the same direction at a safe distance – that safe distance being 1 metre on roads where the posted speed limit is 60km/h or less. More information relating to these recently introduced laws can be found on the Road Safety Commission's website.

Situational examples of how-to-use safe active streets are also available on the Department of Transport website.

Will there be an impact on existing on-road parking?

While the availability of unrestricted on-street parking will be affected, the Town of Bassendean have, and will continue to work actively with residents to ensure their parking requirements are met.

What will it mean to surrounding streets?

Whitfield Street is a local access road and most traffic is local in origin. As the existing traffic volume is low, it is not expected that there will be a redistribution of traffic to the surrounding streets.

Will a safe active street discourage rat running?

The safe active street treatment will discourage through or non-local traffic as it will be difficult to travel above 30km/h. While the route provides a direct link to local attractions and other bike routes, it has been selected partly because it is not major route for vehicle traffic.

Does this mean the street will be narrower? Will tradespeople renovating houses and installing swimming pools be able to access the street?

The width of the street remains the same as it was previously (except at the slow points). Access for tradespeople and everyone else is the same.

Are the slow points in the concept plan finalised, or can they be changed?

Slow point locations are proposed, and residents are asked to provide comments on these locations.

How do buses fit in?

There are no public bus services that run along Whitfield Street. Bassendean Primary School has a bus embayment on Whitfield Street for private bus operators to use for school activities – access to this embayment will not be impacted by the safe active street design.

Will emergency access change (fire, ambulance etc.)?

The Department of Transport has worked with emergency services to ensure that there is no impact to their services.

Why will the speed limit be set at 30km/h? With school zones nearby, the speeds change and it will be confusing. Does the 30km/h apply permanently?

The speed limit will be set at 30km/h for the entire route at all times, which will support the design of the safe active street.

Research of international best practice indicates that 30km/h is a safe speed for bicycles and cars to share the road space. By applying traffic calming measures to achieve a self-enforcing 30km/h speed limit, the safe active street will provide a safer, more comfortable environment for the community.

Will rubbish trucks still be able to empty our bins?

Yes – the Town of Bassendean will ensure this is not impacted, and will determine whether any changes to rubbish truck times are required (e.g. if there is a need to avoid peak commute times).

How will the Town encourage people to ride their bikes more for local trips?

The Town of Bassendean and Department of Transport hope to see more people riding their bikes, enjoying the safe active street and engaging with others and their surroundings as they make their way to school, the shops or the train station.

A range of activities, including local events, engagement with schools and workplaces and discussions with local businesses are planned. Please let us know if you would like to be involved by calling the Town of Bassendean on 9377 9000.

THE CONTEXT

How does the Safe Active Streets Project fit into the Town of Bassendean Local Bike Plan?

The Town of Bassendean's Local Bike Plan 2012 was adopted by Council in April 2013 following a range of investigations and consultation with stakeholders and residents.

The safe active street is an innovation that is aligned with the Town's Local Bike Plan 2012, as the Safe Active Streets Program objectives align with that of the Plan – namely to:

"promote, encourage and facilitate the greater use of cycling as a mode of transport in the Town of Bassendean".

How does the Safe Active Street Project fit into the State's transport network?

Perth has all the ingredients needed for a great cycling and walking city – a warm climate, flat topography and outstanding natural beauty.

As the city's population increases and more people live near centres of activity, walking and cycling can play a big part in helping to reduce congestion, improve air quality, support local business and encourage a healthy, active lifestyle.

The Transport Portfolio's Cycling Network Plan prepared as part of *Transport @ 3.5 Million - the Perth* and *Peel transport plan for 3.5 million people and beyond* ensures more emphasis is being placed on providing high quality, safe and comfortable cycling infrastructure that is integrated with public transport services.

There are a number of different types of cycling infrastructure that contribute to the make-up of the cycling network including on-road paths, off-road paths, lake and river crossings and safe active streets.

The Plan is available on the Department of Transport's website.

GETTING INVOLVED

How do I have my say on the project?

Your comments, concerns and questions regarding the project can be provided via the feedback form available on the Town of Bassendean's website or by contacting the Town on 9377 9000.

A hard copy feedback form has been sent to all residents living along the project route.

The deadline for feedback is 5pm on Friday 2 March 2018, after which time comments will be collated and shared with the Department of Transport to inform the implementation of this project.

Will my feedback matter?

Yes. We want to hear what you have to say about the safe active street concept and how you feel it will affect you.

Your comments will be considered in the development of the final plan and included in a summary which will be made publicly available on the Town of Bassendean's website in March.

If I want to know more, who should I contact?

If you have any further questions that are not covered in these FAQ's, please contact the Town of Bassendean on 9377 9000.

Disclaimer: The information contained in this publication is provided in good faith and believed to be accurate at time of publication. The Town shall in no way be liable for any loss sustained or incurred by anyone relying on the information.

January 2018





Town of Bassendean

WHITFIELD SAFE ACTIVE STREET PROJECT

Feedback Form

The Town of Bassendean and Department of Transport have partnered to develop the Whitfield Safe Active Street Project. Safe active streets create quieter local roads and a safer environment for families, pedestrians and bike riders.

The Whitfield Street corridor was identified as suitable for a safe active street treatment because it is a key local connection that runs north to south through the southern half of the Town, and is relatively flat compared to surrounding streets. The corridor provides connections to a range of community facilities and key cycle network routes.

More detailed information about the safe active street and an online version of this feedback form can be found on the Town of Bassendean's website.

All hard copy feedback forms should be returned to:

Whitfield Safe Active Street Project

PO BOX 87

Bassendean, WA, 6934

The feedback period will be open until 5pm on Friday 2 March 2018, after which time comments will be collated and shared with the Department of Transport to inform the implementation of this project.

A summary of the consultation results and responses will be made available on www.yoursay.bassendean.wa.gov.au in March 2018.



Do you generally support this project?	Yes No
Do you have any comments, concerns or quesign)?	uestions about this project (including the concept
What street do you live on?	
Contact details (optional):	
Name:	
Email:	
Thank you for your input.	
editor States source services 1 months of matter 2 months of matter	Disclaimer: The information contained in this publication is
	provided in good faith and believed to be accurate at time of publication. The Town shall in no way be liable for any loss sustained or incurred by anyone relying on the information.
	January 2018
A A A A A A A A A A A A A A A A A A A	

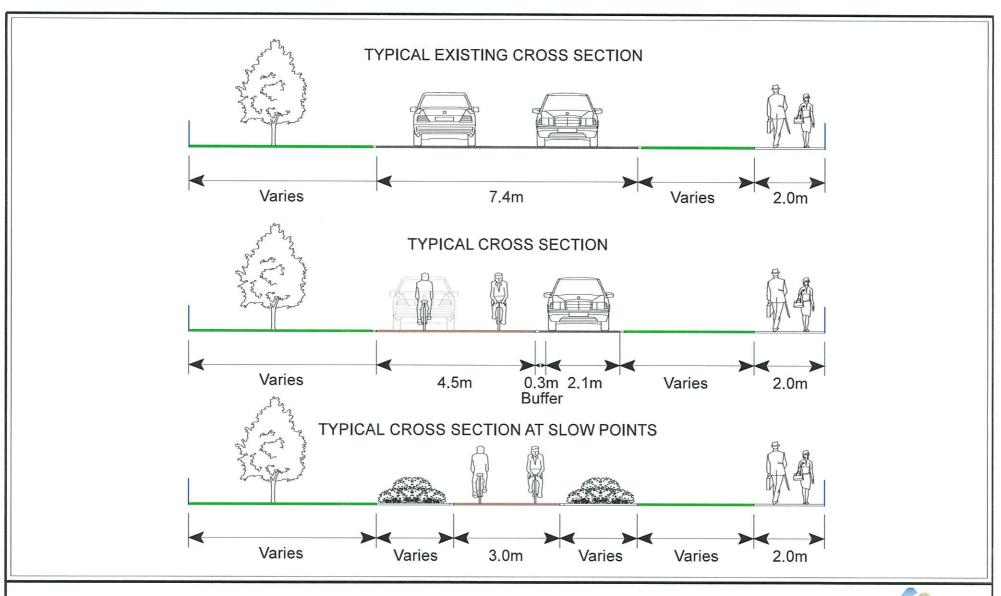


Appendix 2 – Typical Cross Sections and Concept Design Sheets

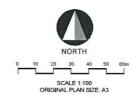
•	Typical	Whitfield	Safe A	Active S	treet	cross	sections
---	---------	-----------	--------	----------	-------	-------	----------

•	Sheet 1 of 15:	Midland Line Principal Shared Path (Success Hill Station) to West Road
•	Sheet 2 of 15:	West Road to Guildford Road / Whitfield Street
•	Sheet 3 of 15	Whitfield Street adjacent to Bassendean Shopping Centre
•	Sheet 4 of 15:	Whitfield Street either side of Old Perth Road
•	Sheet 5 of 15:	Whitfield Street either side of Palmerston Street
•	Sheet 6 of 15:	Whitfield Street either side of Harcourt Street (Bassendean PS)
•	Sheet 7 of 15:	Whitfield Street north of Bridson Street
•	Sheet 8 of 15:	Whitfield Street either side of Watson Street
•	Sheet 9 of 15:	Whitfield Street north of Deakin Place
•	Sheet 10 of 15:	Whitfield Street between Deakin Place and Reid Street
•	Sheet 11 of 15:	Whitfield Street either side of Reid Street
•	Sheet 12 of 15:	Whitfield Street to southern cul-de-sac / shared path to West Road
•	Sheet 13 of 15:	West Road south of Villiers Street
•	Sheet 14 of 15:	West Road to Sandy Beach Reserve
•	Sheet 15 of 15:	Sandy Beach Reserve to Swan River foreshore

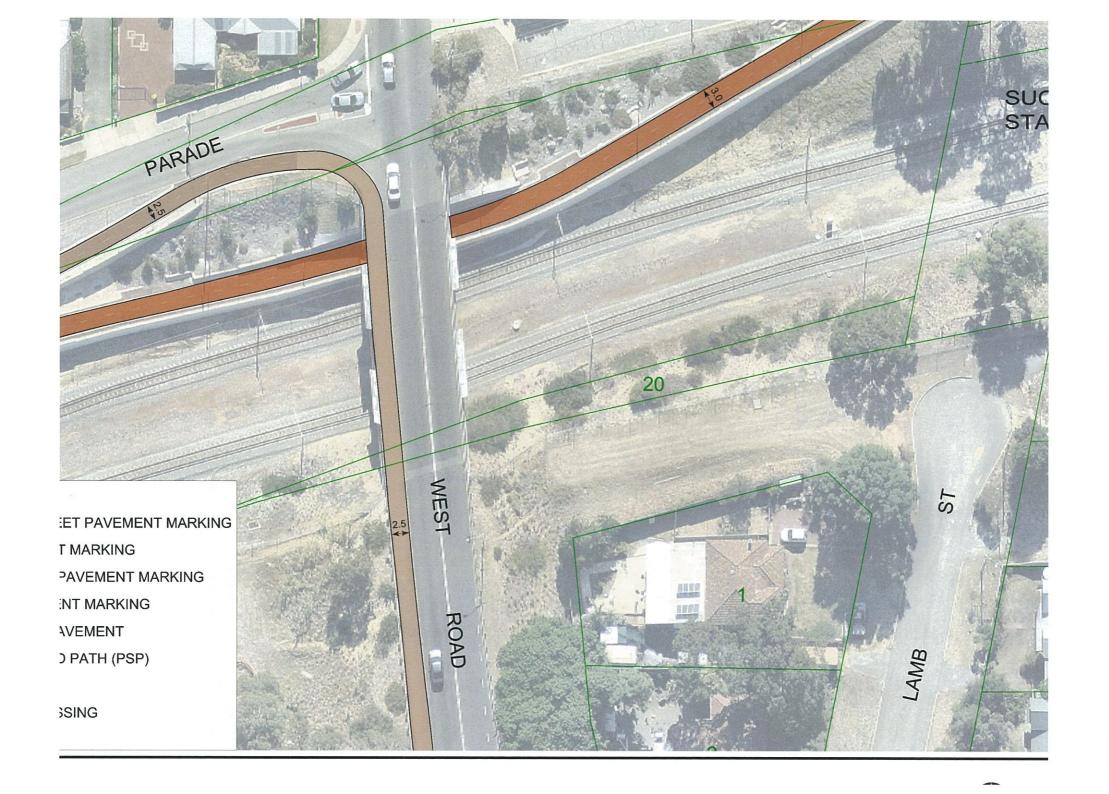




TYPICAL CROSS SECTIONS
WHITFIELD SAFE ACTIVE STREET PROJECT
GUILDFORD ROAD TO SANDY BEACH RESERVE
Town of Bassendean

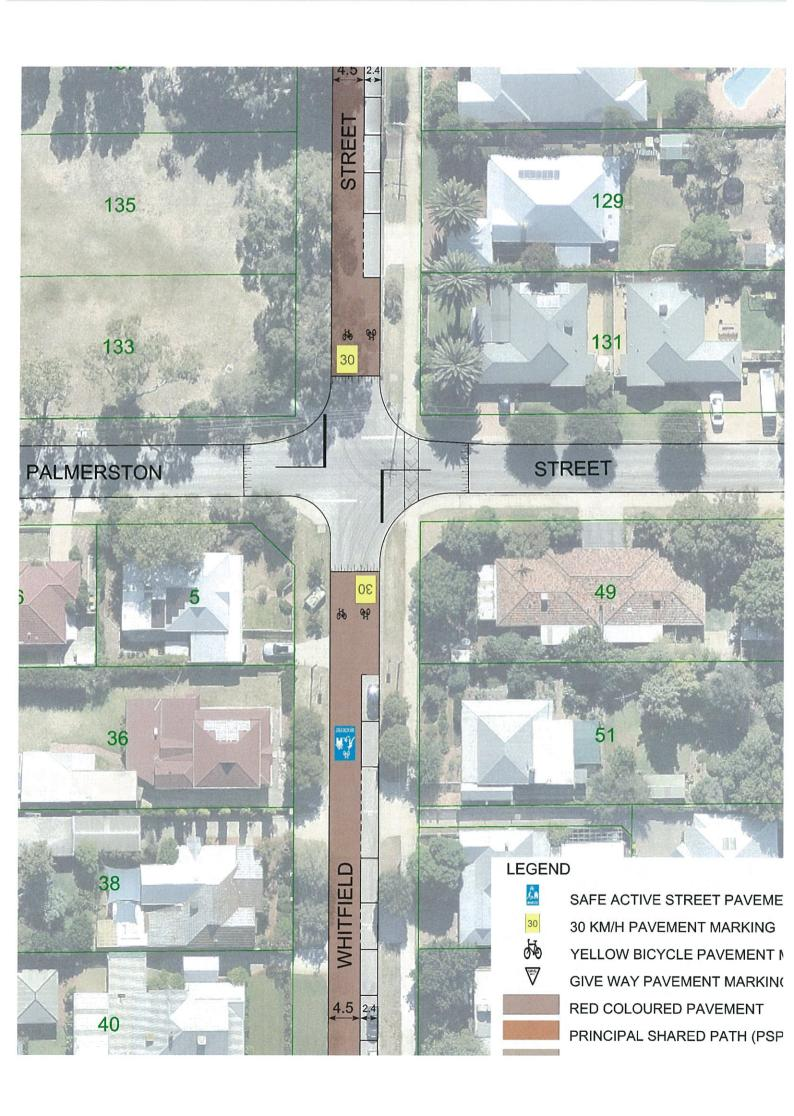




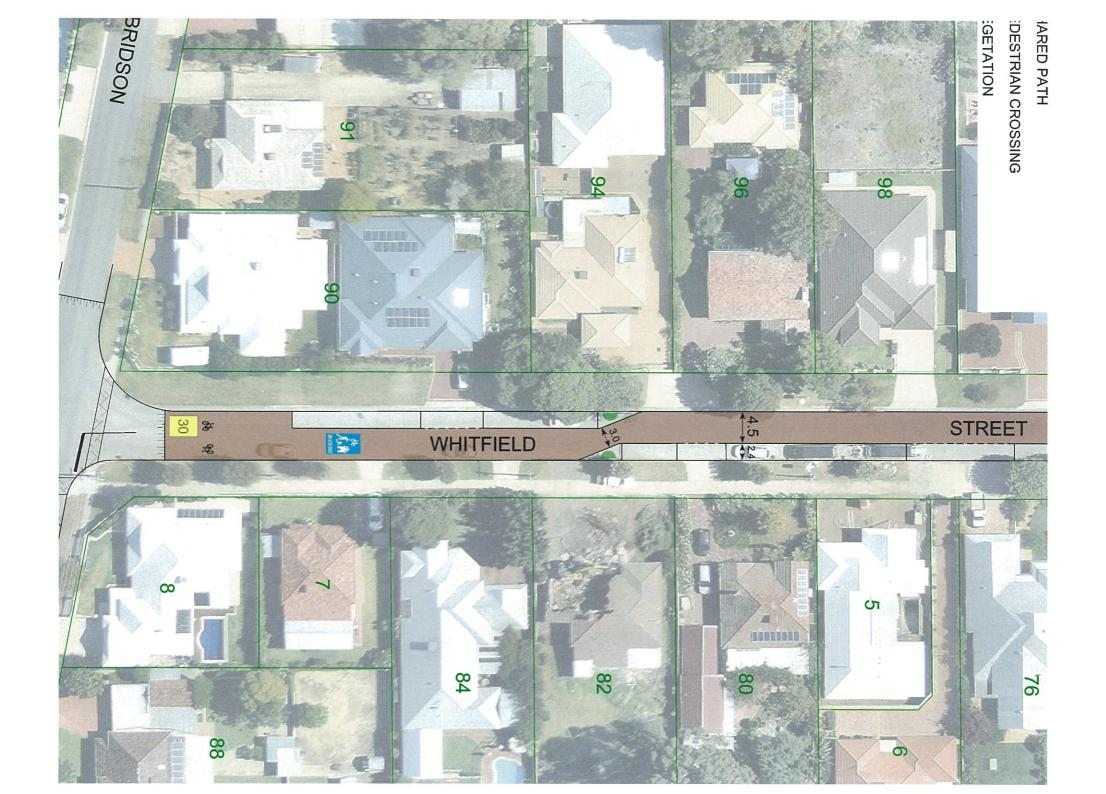






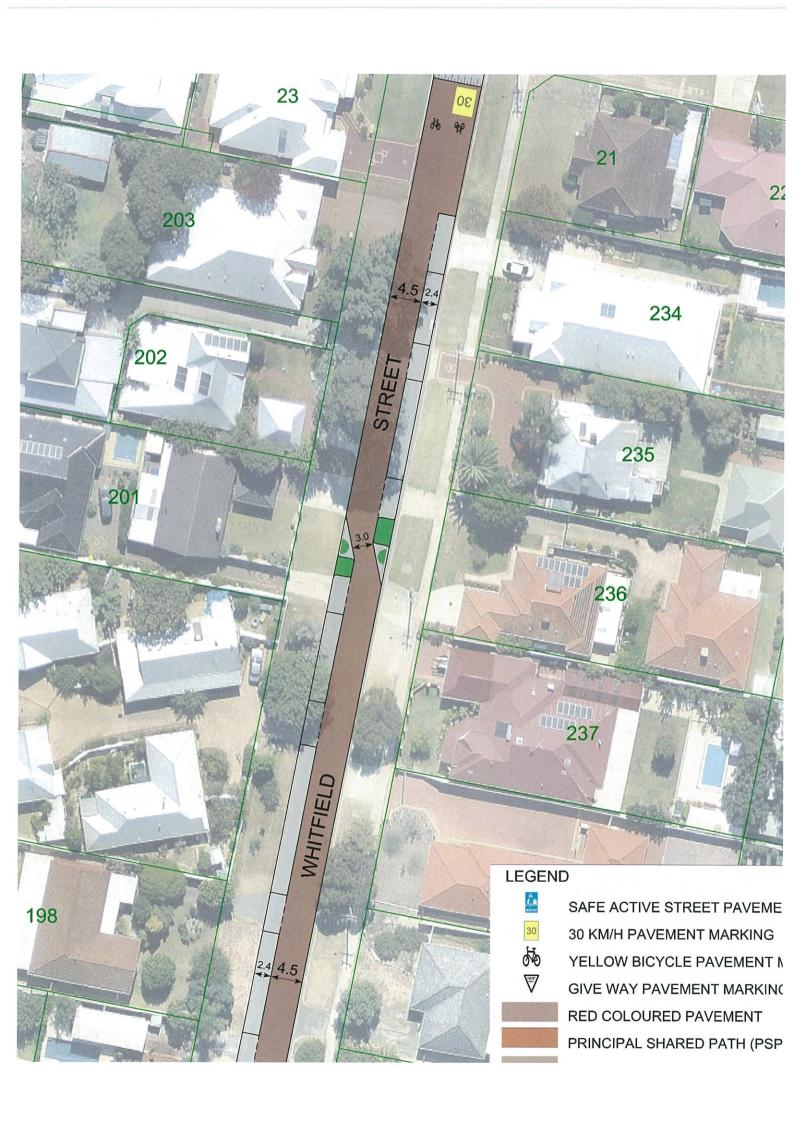


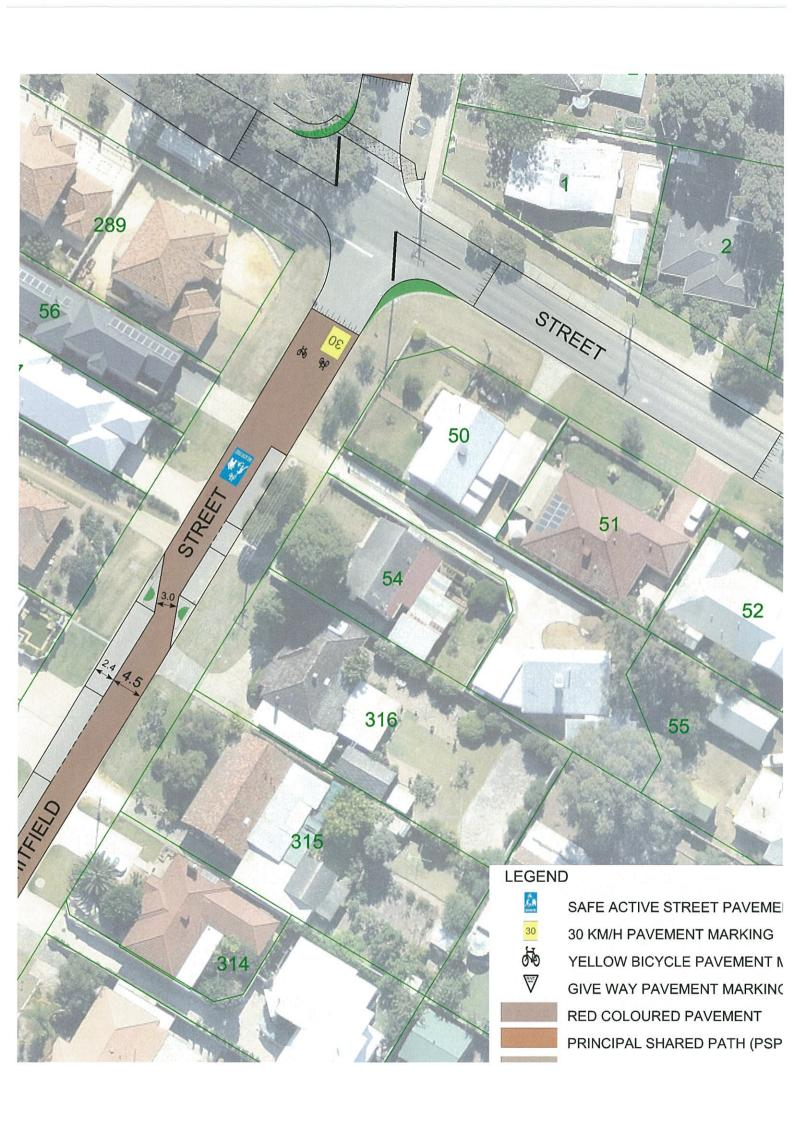























Appendix 3 – Community Information Session Presentation

• Introductory Presentation (8 pages / 15 presentation slides)





WELCOME

What is the purpose of todays session?

- To provide you with details of the project and seek your feedback
- To provide context in relation to the project and broader Council strategies
- To explain your role in the development of the project
- · To explain the Safe Active Street Program
- To show how safe active streets have been developed in other locations
- To ask for your feedback in relation to the project and concept design

By the end of todays session we hope you...

- · Have a clearer understanding of the Safe Active Street Program
- · Feel informed as to what the concept design is and what it aims to achieve
- · Provide your feedback in relation to the project and concept design
- Understand the next steps for the project

PROJECT VALUE TO THE TOWN

The concept of a safe active streets is aligned with the Town's adopted Strategic Community Plan 2017-2027.

Strategic Priority 3: Built Environment

- Objective:
 - · To enhance connectivity between places and people
- Strategies:
 - · To connect the Town through a safe and inviting walking and cycling network
 - · To advocate for innovative transport access and solutions
 - · To enhance the liveability of local neighbourhoods
 - To enhance road safety through design
- Measure of Success:
 - · Community / stakeholder satisfaction with roads, footpaths and cycle paths



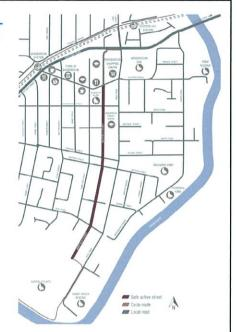
WHY WHITFIELD STREET?

- Identified in the Town's Local Bike Plan 2012, as a local connection suitable for a 'neighbourhood greenway' treatment (now called a safe active street)
- · Runs north to south through the southern half of the Town
- The corridor provides connections to a range of community facilities and key bike network routes
- Relatively flat route compared to surrounding streets



LAND USE CONTEXT

- · Commercial areas:
 - Bassendean Shopping Centre
 - Bassendean Town Centre (Council Offices, Library, St Joseph's Church, St Mark's Church)
- Train stations:
 - · Bassendean Station
 - Success Hill Station
- · Education facilities:
 - Bassendean Primary School
 - St Michael's Primary School
 - Casa Mia Montessori School Ashfield Primary School
- Recreation facilities:
 - Ashfield Flats / Sandy Beach Reserve
 - Palmerston Square
 - Bassendean Tennis Club / Bowls Club
 - Bassendean Oval
 - **BIC Reserve**



WHAT IS A SAFE ACTIVE STREET?

- Quiet, low traffic, low speed local street
- Designed to allow people in cars and on bikes to share the street safely
- Safe and comfortable for people walking and riding bikes "from 8-80 years old"
- Active travel connection to schools, shops, places, and where people live
- Family oriented route that offers more options for local trips and daily commutes
- Landscaped to increase amenity for people walking, riding and living on the street



THE SAFE ACTIVE STREETS PROGRAM

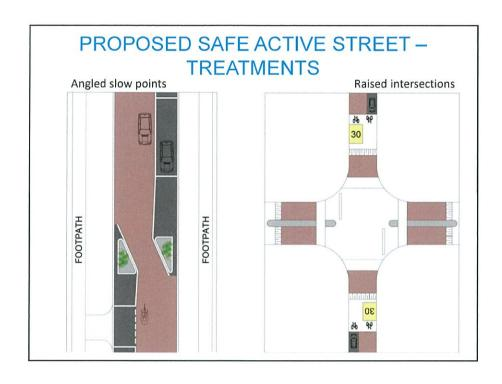
- 3 pilot projects in Vincent, Bayswater and Belmont
- 7 more projects planned or being discussed across Perth, incl. Whitfield Street
- Responsive design process with strong focus on community involvement –
 consulting to get comments, concerns, ideas, support, etc. and understand the
 community's vision for the street
- Monitoring and evaluation of existing projects to learn, iterate and improve
- Supporting activities on safe active streets e.g. Baysie Bike Week event

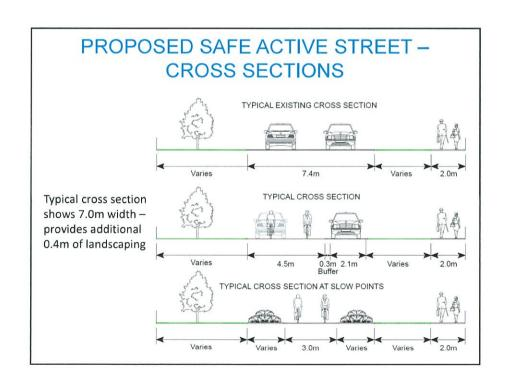

















YOUR FEEDBACK IS IMPORTANT

There are staff from the Town of Bassendean, Department of Transport and consultant team who want to hear your feedback.

We will answer any questions that you have - please just ask.

There are tables with facilitators, each table covers a key topic raised during the feedback period to date. These are:

- · Walking, bike riding and accessibility
- Streetscape and amenity
- Parking
- Intersections and filtered permeability (cul-de-sacs)
- · Speed reduction treatments

Feedback period extended to Monday 5th March 2018.

Feedback will be summarised in a consultation report and published by the Town in March/April (all feedback will be anonymous when published).



Appendix 4 – Online Survey / Feedback Form Responses

• 61 responses via the Town of Bassendean's Your Say interactive web platform



			Do you		
ľ		1875	generally		
Name:	Email:	What street do you live on?	project?	Do you have any comments, concerns or questions about this project (including the concept design)?	
Q1 Response Q2 Response Q3 Response Q4 Response Q5 Response					
		Kenny Whitfield	Yes	I think it is a great project, very keen to see it go ahead,	
Wicks street Yes I like the idea and concept and maybe if successful others could follow. But bear in mind at all times our disabled and Elderly's safety Edenhill Whitfield Yes Why does this not include my side of Whitfield street? The traffic next to Coles has increased dramatically over the past 5 years and the road is no longer safe for children to cross as people who access this road limit.					
		Minusteen this not include on side of WASSERI date (CV).			
		winy does this not include thy side of vivilities street? The trainic next to Coles has increased dramatically over the past 5 years and the road is no longer safe for children to cross as people who access this road continue to drive above the speed			
		105 hamilton st bassendean	Yes	lets make the street ONE WAY	
		6054			
		Anzac Terrace			
		Kenny	Yes -	Is the town of Bassendean looking at slowing traffic down throughout the whole area, I live in Kenny st and I am getting tired of speeds that vehicles are doing not only in my street but all the streets in the area, This is a good start but these sort of projects should be more widespread through the suburb.	
		Whitfield St	Yes	I think it is a great idea and I am looking forward to it being implemented.	
		Whitfield street	No	The street is currently quiet and this will cause issues for us residents of the street and there is not enough bikes in the area to warrent disturbing every single other person in the street to appeal to a handful of people. There is a bike path on guid/lord road they can use, Leave it alone	
		Old Perth Road/	Yes	Could you please put up road signs to stop people illegally parking on the road goposite the Whitfield apartments on the shopping centre side of the road (infrod of the stop sign). It is used depositions on the road approximate the stop side of the stop sign.	
		Whitfield street		garage coming out onto Whitfield street which is a narrow road already. The drivers coming out of the garage can not see oncoming traffic and cyclists coming down the road blocked by the parked cars as well as the cars coming out of the shopping centre car park. The roads will be a lot safer for cyclists if the cars stopped parking along the road side in front of the stop sign and apartment garage entrance.	
		Old Perth Road			
		West Rd	No	The idea of this project I like however I have major concems about the location. Bassendean Primary parking is at the best of times, dismal, Taking parking off Whitfield St (school) will further impact the parking mayhem that's already on West Rd/Devon Rd. I have my driveway blocked constantly and I have had sprinklers broken on a regular basis (concrete surrounds, flags and the like did not help). The safety aspect to parents parking everywhere and the lack of visibility is also safety issue.	
				I'm not sure the theory "lots of kids will then ride to school" is a correct assessment. A vast majority of parents work and drop and run. Primary school kids riding to school by themselves still have to get to Whitfield St before they're in a "bike safe street". Also the riding to school is weather dependant so I'm sure not many parents would allow their kids in the colder months to ride.	
	<u>.</u>	140.25 11.01		Great idea but the logistics I don't think have been considered thoroughly and will impact the surrounding areas negatively.	
		Whitfield Street	Yes	We think it would be great to have our street as an Active Safe Street and fully support the concept. The only thing we would like clarification on is what would be implemented in the cross streets when bikes and pedestrians are trying to cross these streets to stay on the bike blouward? We find that Reid Street is really busy and would benefit from traffic catrning methods specifically at the cross section of Reid and Whitfield. This could also potentially minimise the number of vehicles traveling on Reid Street.	
		Whitfield St	Yes	The customers and employees of the businesses on Whitfield SUOId Perth Rd constantly park on Whitfield St all day, many on our verge or over our driveway. We have trouble exiting our driveway all the time. Slowing down traffic and limiting the cars parking obstructing our ability to get out of our driveways would be great.	
		Iolanthe Street	Yes	cars parking our ability to yet out or our orneways would be great.	
		Whitfield Street		Fantastic ideal People speeding down the street is a real problem and this should help slow them down considerably.	
	_	Whitfield	Yes	It's also a safety concern and seen as though the footpath was never constructed on Whitfield Street for some reason this is a great afternative. I live on the corner of Whitfield and Old Perth Road in the Whitfield building. PLEASE can you change the intersection of Whitfield and Old Perth Road? Because OPR does not run perpendicular to Whitfield, the viewing angles when turning are	
				very tight. I sit on my balcony a watch near misses on a daily basis. The bushes in the median strips only adds to this problem. It really needs a round about or something. Also, a lot of people feel the need to do aggressive manoeuvres in this same spot. I'm not sure if it's to get out safety or because they're just idiots but slow points/tumps on this lower end of OLR would be appaying please. D	
		Whitfield Street	No	So the Council has decided to irate residents and ratepayers again prime example (West Road when Focile Season is on and parking of vehicles) (Whitfield Street between Old Perth Road and Palmerston Street). I have lived in Whitfield for over 30 years and you now have decided to reduce our street with the perception that bike riders and pedestrian will use Whitfield to access Sandy Beach. We already have disabled resident that go down the middle of the street in their wheelchairs with no consideration for themselves or car users with a perfectly good footpath to use.	
				Bike riders and pedestrian will use the quickest and easiest route to Sandy Beach which is West Road or North Road, Bassendean is not intercity.	
		Hamilton street	Yes	I am particularly happy to see a future cycling path around the shopping centre to join the existing one along the railway. I'm already using Whitfield street as my main way when I ride home and will wekcome the reduced speed for cars, the no through road near the intersection with Old Perth road and the dedicated opening at the cross road with Watson street. Hope that the raised bumps at the different intersections will be enough to slow down cars going east-west.	
		Cyril Street	Yes	How will the delivery trucks make their way into the Bassendean Shopping Centre (ie Coles trucks already struggle getting in). I thought that they used Whitefield Street to gain access to the Loading Bays. Will this change?	
		West Road Bassendean	Yes	Excellent project, however only concern is that more traffic may go to surrounding streets to avoid the 30km limit and thus cause unwanted increase in traffic in those streets.	
		Ivanhoe Street			
		Barton Pde	No	I think the street is quiet enough as it is and what is one street going to do? One street is designated, then where do the cyclists go? Spend the money on cycle paths instead. The streets in Bayswater with the same concept are empty of cyclists and annoying to drive down. Better money spent on other problems.	
		Thompson Rd,	No	Since around 2005 and Whitfield St was closed for vehicles exiting to Guildford Rd.	
		Success Hill		then the pantech semi's were then required to head south in whitfield St, cross Old Perth Rd and then turn right into Palmerston St it wishing to head west in Guildford Rd. By adding 2 cul-de-sacs in Whitfield St between Old Perth Rd and Palmerston St, then this heavy traffic could travel west in Old Perth Road, which was designed out as an option with the 40km speed timit and multiple humps etc.	
				The cash in lieu of Parking, (LPS 10 - section 5.7.2.5) should have substantial funds in this reserve account to come up with better parking options and hence the planned bike paths will work better. Reverse in, 45 degree parking built into the verges, plus undergrounding the power, changes to the poor street lighting designs (do not use SAGE again) and gradually replace the trees with more appropriate shade trees is just a start.	
				The Dept of Transport who apparently designed the Whitfield Safe Active Street have demonstrated their planning failure yet again, like the bike linking between the Success Hill Station and Kelly Park in Success Hill. In many instances, the Dept of <u>Transport (Main Roads WA) have excused themselves from this area of Bassendean when it comes to planning. This should happen again as a matter of some urgency.</u>	
		North Road	Yes	Yes	
1				When designing a path, it is often wise to observe where people walk and locate the path to match their habit - so why Whitfield St when many casual cyclists and walkers already use North Rd to get to the south end of West Rd? Access from the PSP to North Rd is much safer - via the underpass under Guildford Rd Bridge	
1				I understand the rational for narrowing the road width but "Might continues to be Right" in our driving culture with the result cyclists get squeezed. Lagree with the concept of creating cuts de sac along Whitfield Rd (sheet 4) with hike access	
1				between "sacs", This approach has the effect of reducing vehicle numbers and speed while maintaining plenty of "running width" for all users - walkers, cyclists and cars. Pushing cyclists on to pavements is dangerous - for cyclists & pedestrians. In the proposal there are numerous points where cyclists cross major entrances while on the pavement. In the current driving culture, few motorists look for or give way to	
1				cyclists on the pavement resulting in collisions. When cycling on the road, motorists tend to treat cyclists as another vehicle.	
1				In summary, I support creating cycle friendly streets but argue it can be done much safer, simpler and cheaper - by creating culs de sac with connecting paths for walkers & cyclists along selected routes. Lalso believe North Rd should be	
		Hamilton St	Yes	considered as a cycle bouleyard. I already use Whitfield St to walk the dog due to its relative quietness and so think this is a great idea. My only concern is the intersection of Whitfield St and Old Perth Rd. This is a horrible intersection both for motorists and pedestrians since the	
		. Administration	.00	vehicle entrance to the shopping centre (half way between Whisfield and West Rd) was removed during the car park redevelopment. The bend in the road makes it worse. Could the TOB consider putting in a roundabout at this intersection? A pedestrian crossing may also be needed. The small section of cycleway between Old Perth Rd and Guildford Rd could also be problematic. Will you be removing some of the street parking to make this safer?	
-		-		The strain decision of operating connected that I also connected the strain operating to make this safet?	

i

Septiment of the state of the s					
The state of the company of the comp					
The second of the control of the con			What street do		
Propose Pro	Name:	Email:			Do you have any commands accommand a guardian should be accommanded to the same of the sam
Front Ves Proble Proble Front Ves Front V					O5 Response
Have for PATT Tim of Promotions Could like Provided by County (August 1) Springer for providing on the County of Path of of Pat					
Service of Annies (2 to the Conf. Annies of Conf. Conf	1		Parade		
Service of Annies (2 to the Conf. Annies of Conf. Conf					Note that the COLOT was a Color of the Color
And the standard control of the designed control of product and point insighted or place of the file of the standard control o					Note that the 2012 Liven or passencean Local size Plan (Adopted Ducellin April 2013) identified the modifications of Whitfield Street as the number one priority. Consider allowing truth and any and to Guildron and This would reprove the large purple to the large parties the property of the large parties of Whitfield Street as the number one priority.
designation could be proposed on the proposed control group of control proposed control group of the proposed control group of					A befire route for the SAS would be using West Road (West side) from Guildright to Oil Path Road as this it had logical way to accept the phospital control and God authority and United Safe (in the Control of Safe (in the
We find the search of the control control of the co					of the shopping centre for people on bicycles and gooher cars is dangerous. Hawaiian should be involved in the re-routing. The nath could then follow Old perform the people on bicycles and gooher cars is dangerous. Hawaiian should be involved in the re-routing. The nath could then follow Old perform the property when the people of the shopping centre for people on bicycles and gooher cars is dangerous. Hawaiian should be involved in the re-routing. The nath could then follow Old perform the property when the people of the shopping centre for people on bicycles and gooher cars is dangerous. Hawaiian should be involved in the re-routing. The nath could then follow Old perform the people on bicycles and gooher cars is dangerous.
Charget the season of the proof of this proble of the season of this proble of the season of the proof of this proble of the season of the proof of this proble of the season of the proof of this proof of the proof					centre past boin the main truck unloading areas.
Clear Vity Vity Contractions of the Special policy of the Special					Where there are pedestrian crossings, how are they marked? Are they elevated zebra walks? Where whole crossings are elevated, the SAS should have a softer ramp than the cross streets.
HEY databased May If stirt the foreign School has a depolery case on this stocks If stirt the foreign School has a depolery case on this stocks If stirt the foreign School has a depolery case on this stocks If stirt the foreign School has a depolery case on this stocks If stirt the foreign School has a depolery case on this stocks If stirt the foreign School has a speeduring and a speeduring school has a speeduring school has a speeduring and a speeduring school has a spe					
Fund pit in forging hashed the depoling caseline is classed on the control of policy and the control of the policy of the policy. Note that from an an art of persist min for the control of the policy of the policy. Note that from an an art of persist min for the control of the policy o					ene of the futural limitation design contexts is not broken boulevards is that they are given prioray over the roads they are crossing. This should be applied in Bassendean as well.
The costage of CM Print Routin is problematic. In levelal work before 2 the ASA continues co-main Marked of gaing on to the loopenin. Slope styre for cas in Noth Gestellan on CN Print Routin a control print Routin. as well as specularing and a related publishme in deep control of the CN Print Routin and Print Routin and CN P					FLYT //detailed Map
Of the outs, both and find on a size of opport agree of OUT with local analysis. Of the outs, both and find from the size of opport agree of OUT with local analysis. On the outs, both and find outs a size of opport agree of OUT with local analysis. Additional road establishing joins on the relation is those on the country and the same of the distance of the country and the same of the distance of the country and the same of the distance of the same of the distance of the country and the same of the distance of the same of					If using the footpath behind the shopping centre it should be widened to 3metres, as there is a fair amount of pedestrian use and gopher cars on this stretch
Of the outs, both and find on a size of opport agree of OUT with local analysis. Of the outs, both and find from the size of opport agree of OUT with local analysis. On the outs, both and find outs a size of opport agree of OUT with local analysis. Additional road establishing joins on the relation is those on the country and the same of the distance of the country and the same of the distance of the country and the same of the distance of the same of the distance of the country and the same of the distance of the same of					The crossing at Old Perth Road is problematic. It would work better if the SAS continues on-road instead of going on to the footpath. Stop signs for cars in both direction on Old Perth Road, as well as speedbumps and a raised platform in favour
Clase Princentom with pricely to the SAS, stop eight and upsed hongs on an inference stop, and other separate plasarage of largedes, as etherwise care will completely destinate the neurow point of school iron. A invitor passage does not allow for an activity of the SAS and the SAS					of the SAS. Note that there is a lack of speed signs on Old Perth Road already,
Additional most conservative points or the statistic investor to the state of the s					
Secretary of Waters and Bellocation of the protection of the secretary of Waters and Bellocation of Secretary of Waters and Bellocation - Secretar					Additional road narrowing points on the stretch around the school. Have them on alternate sides, and allow separate passage of biovelos, as otherwise cars will completely designed the paymy points of the stretch around the school. Have them on alternate sides, and allow separate passage of biovelos, as otherwise cars will completely designed to provide the school size of a stretch around
According at Wilston and Bridden — Shore yells and operation may not Waters and Bridden — Shore yells and person will have a little control of the standard pattern or processing May 10 to 10 to 6AS where the standard pattern or processing May 10 to 10					allow for a car to pass a dicycle legally.
Centific int Turnipit kin monity for care at Death, or care commits up Williams and Park Silvanian in the Park Silvanian in the Silvanian in the Control of production. Except pattern or except 20 Als to his may printly over Raid Steed. Name of the Park Silvanian is seed, the 454 can see the action of our park silvanian in the Silvanian is seed, the 454 can see the action of our park silvanian is seed of the 454 can see the action of our park silvanian is seed of the 454 can see the action of our park silvanian is seed of the 454 can see the action of our park silvanian is seed of the 454 can see the action o					Consider car traffic being forced to use Harcourt Street when using the SAS in either direction. This would have the same effect as a cul-de-sac, whilst retaining traffic flow. The SAS of course would continue unimpeded.
intersection with Field Street, Water to Picked Street, Water to Wilhard method and the base south, could be problement, Filture of pages to Water Wilhard method willing plant in sect, the 40°C cent test the action of pages as refine cytotics. ***APP Appear ** *					-Orossing at Watson and Bridson — Stop signs and speed humps on Watson and Bridson, priority to go to the SAS
When Whitelifed meets the Ashifed field, consider confirming the ASh Street), and private of pinning by white the channel quals at houses 160 West Road (size houses,) Times is an existing washing track miss can be followed. If the proposed distings justice is seen for the Section of the Se					existed init turning in turn only for cars at Deakin, so cars cannot use Whitted as a through road. Intersection with Paid Storet which is a pure route could be architectured receiving SAS to have printing and paid to the same and the sam
JON Report Bear of Information in internating. Controll, to a low traffic volumes, the 55% speed cut off shows that a reage staffic towers signify above the speed limit. The reage is supported to					Where Whitfield meets the Ashfield flats, consider continuing the ASS strategy for the Street and the Street an
Speed infination is interesting. Currently, on low traffic volumes, the 59% peed cut off howe that average whole the speed limit, with 15% of case occarding the speed milt by a over increasing magis. Truncaling these steed effective might provide the provided provided in the control of the provided provid					the proposed existing plan is used, the SAS can use the actual road space as traffic volumes are very low at this location.
Speed infination is interesting. Currently, on low traffic volumes, the 59% peed cut off howe that average whole the speed limit, with 15% of case occarding the speed milt by a over increasing magis. Truncaling these steed effective might provide the provided provided in the control of the provided provid					
tested celebrals might residue to the passed, logstforw with VEXO design apportunities. Cipida Wayr Vex 1 chart actually know exactly what the project entails. The national state of passed projects with the project entails. The national state of passed projects with the project entails. The national state of passed projects with the passed entails. The national state of passed projects with the passed entails. The national state of passed projects with the passed entails. The national state of passed projects with the passed entails. The national state of passed projects with the passed entails. The national state of passed projects with the passed entails. The national state of passed projects with the passed entails. The national state of passed projects with the passed entails. The national state of passed projects with the passed entails. The national state of passed projects with the passed entails. The national state of passed passed projects with the passed entails. The national state of passed passed passed projects with the passed entails and passed entails. The projects may be not passed to the passed passe					
It is of concern that the board distributor reads that cross the SAS are all operating at speech as shown this speed limit. Therefore changing the printy at Parkmenton, Briston and Rinds will help for reduce incidents of speeding. Parting storms the manufacture of your and an application beyond 50%. White food test is a contract of the storm of the manufacture of your and the properties above parting the storm of th					opers information is interesting, contently, on low trains voluntes, the objecting these street stretches might reduce the speed limit by an ever increasing margin. Truncating these street streets training the speed limit by an ever increasing margin. Truncating these streets training the speed limit by an ever increasing margin. Truncating these streets training the speed limit by an ever increasing margin. Truncating these
Cisins Way Parking parting treated is generally more than sufficient. Only 3 and off to measure should be made and parking titles and proposed 50%. White finds treat 'yes porth load. Water Road Yes This should be the sizerfard approach for all entry roads to the town centre. Including Load Street. Fize Annual Fize Annual					K is of concern that the local distributor roads that cross the SAS are all operation at speeds above the speed limit. Therefore changing the priority at Palmerston, Bridson and Reid will help to reduce incident at speeding
Clinical Way Test Identification of the control of					Parking along the route is generally more than sufficient. Only 3 out of 80 measured street segments show parking utilisation beyond 50%
month road Mailer fixed Vest This should be the standard approach for all entry roads to the town centro - including Lood Street. Fits Avenue Sessionshoon Sessi					I don't actually know exactly what the project entails - this is not made clear in the request for feedback. Is it speed humps? A cycle path? Crosswalks? In principle I agree with the idea, but I'd like to know more about it.
Water Road Yes First Avenue No					
First Avenue Busservichen Busse					This should be the standard approach for all entry roads to the town centre - including Lord Street.
will make that better einerillilility Yes, please of the II two on Parker St (near Old Perith Read) and want to have a way to cycle safely to Sardy Boach Reserve with my two boys. Currently it is a mish mash of crossing, busy streets and intersections that make me concerned -so West Road Yes Rathteen Yes Ingeneral incine moving to Baseserdean 3 months ago, I have noticed people speed on the back it where here is a bit. Stop signs aren't working and five seen many moral racidants. Would be worth looking at dowing cars down greater than the school. Bridson St Yes Although hib is a good scheme, I don't link it in needs to be implemented on Whitfield Street, I don't think there is a need. Whitfield steet has traitic stop signs at OID Perith Road and Palmerton at white the school. I shoo hink over zealous Police would set up speed currents to colonic review in a constant 30 km have precised to the school. I shoo hink over zealous Police would set up speed currents to colonic review in a constant 30 km have precised to the school. I shoo hink over zealous Police would set the school of the speed currents to colonic review in a constant 30 km have precised to the school of	1			No	I have no issues with the path, I believe its a great concept.
Parker SI Yes, please do this I live on Parker SI (seem CM Ferth Road) and want to have a way to cycle safely to Sardy Beach Reserve with my two boys. Currently it is a mibh mash of crossing, buys steets and intersections that make me concerned - so much so that I will instead office down to Sardy Beach Reserve want them take the billion of the cry. (Yould definitely believe though as a fact, Yould definitely be the hould want to ward on and very, we would definitely use this, Lots. Thanks. No. Bridson SI Yes Since Degree Steen, John I high it is a good scheme, John I high it needs to be implemented on Vivilified Street, I don't think three is a need. Willified street the neutral parkers of the control of the con			Bassendean		I disagree with modifications to the road itself on Whitfield street, Doing this to the road in only going to make it difficult for road users in general. The problem at the moment is the intersection of Whitfield and old perth road and I do not belive this
Much at the field with the field of the fiel			Parker St	Yes	Will make used of this Lilius on Parker St (near Old Perth Road) and want in have a way to revole eafely to Sandy Beach Reserve with my two hous Currently it is a mich mach of coscing busy stools and interesting the control of the
Near					much so that I will instead drive down to Sandy Beach Reserve and then take the bikes off the car. Would definitely prefer to have a safe bike boulevard to travel on and yes, we would definitely use this. Lots. Thanks.
Bridson St Yes Although this is a good scheme, I don't think it there is a need. Whitfield steet has traffic stop signs at Old Perth Read and Palmerston street intersections, then it becomes a cu-lde-sac at Walson Street, plus it already has speed curfews for school hours around the school. I also think over zealous Police works et up speed currents to collect revenue in a constant 30 kml zone. By simple encouraging people to park on the steet would create a slower road to navigate along. The min-Text un'n' the water also not before on the steet would create a slower road to navigate along. The min-Text un'n' the water also not before on the steet would create a slower road to navigate along. The min-Text un'n' the water also not before on the steet would create a slower road to navigate along. The min-Text un'n' the water also not before on the steet would create a slower road to navigate along. The min-Text un'n' the water also not before on the steet would create a slower road to navigate along. The min-Text un'n' the water along to park on the steet would create a slower road to navigate along. The min-Text un'n' the water along the steet of the min-Text unint the water along the steet along the steet of the min-Text unint the water along the steet along the steet of the min-Text unint the water along the steet along the st					No
Bridson St. Yes Although this is a good scheme, I don't think there is a need. Whitelided steer has traited soap gas not told Pertit Road and Palmerston steet intersections, then it becomes a cut-de-sac at Watson Street, plus it already has speed curfews for school hours around the school. I also think over zealous Police would set up speed cumers to collect revenue in a constant 30 kmł zone. By simple encoursajny popole to park not the steet would create a slower road to navigate along. The main 'Rat nor' in the area is on Briddon Street from the round-about at Kenny Street to Weel Road, where driver use this like a drag strip, or at any of the interescent on his street where the do donuts. Parker St. Yes The project should be exprorted by improvements to Street interesting and upgraded lighting and, where possible, extended to surrounding streets to slow traits and improve amenity. As resident's bring behaven OUT perit Road and Palmerston's 10 palmerston's			Katrileen	Yes	In general, since moving to Bassendean 3 months ago, I have noticed people speed on the back streets - a lot. Stop signs aren't working and I've seen many near accidents. Would be worth looking at stowing cars down greater than the school
Wilfield steek has traffic stop signs at Old Pertif Road and Palmerston street intersections, then it becomes a cul-de-sac at Watson Street, plus it already has speed curfews for school hours around the school. I also think over zealous Police would set up speed currents to Street, revenue in a constant 30 km hz zone. By simple encouraging people to park on the street would create a slower road to navigate along. The main Rat run' line areas to an Bridgeon Street from tundabout at Kenny Street to West Road, where driver use this like a drag strip, or at any of the intersection on this street where the do donuts. Wilson St Yes The project should be supported by improvements to Street frees, street treatments and upgraded lighting and, where possible, outended to surrounding streets to slow traffic and improve amenity. As residents bring between Old Pertif Nd and Palmerston St be have great concerns about the parking bays currently marked at the front of our house. Bucking out of our driveway can be extremely dangerous as our view can be totally blocked by parked cass. We see in favour of removing the heavy vehicle traffic from the street og Coles trucks and ostaurant delivery vehicles. Has anyone ever considered angled parking around the Palmerston St park for school and business patrons? Whitfield st Yes PLEASE II Whitfield st. between Old Pertif Nd and Palmerston at ONE WAY. Since the great increase in parking in this section, I have lost count of the number of times I have be action of Whitfield at between Old Pertif Nd and Palmerston and old pertif Nd. I don't live on Yes The concern I have is the closure of Whitfield st between Palmerston and old pertif Nd. I see that a new design to help with bismoses and residents could be achieved. Parking needs to be addressed for the safety of residents, and people wanting to access businesses in the area. I would like to see smarter parking available around palmerston square, on both whitfield st			Bridson St	Yes	Although this is a good scheme, I don't think it needs to be implemented on Whitfield Street, I don't think there is a need.
would set up speed cameras to collect revenue in a constant 30 kmh zone. By simple encouraging people to park on the street would create a slower forad to navigate along. The main 'Rat run' in the area is on Bridson Steet term the round-blood at Kenny Street to West Road, where driver use this like a drag strip, or at any of the inforsection on this street where the do donuts. Wison St Yes The project should be supported by improvements to Street frees, street treatments and upgraded lighting and, where possible, extended to surrounding streets to slow traffic and improve amenty. Great idea. Thanks for having the vision and drive to move this project forward. 35 Vhitfield St Yes A residents fiving be between 019 Porting and Palmerston St park for school and business patrons? Whitfield at Yes PLEASE !!! Make the section of Whitfield st Lehewen Old Parth in & Palmerston St ONE WAY. Since the great increase in parking in this section, have be section, have be section of Whitfield st Lehewen Old Parth in the section of the number of times I have had to mount the kerb to get out of the way of vehicles driving on the wrong side of this road into on coming traffic. Since projet are obviously not capable of obeying the park your credity, it is only a matter of time before there is a bad accident there. A part of the concern I have is the closure of Whitfield st Deviously not capable of obeying the percentage of host park in the section of part increase in parking in this section, have a business on this street. I feel that a new design to help with business and residents could be achieved. Parking mends to be addressed for the safety of residents, and people wonling to access businesses in the area. I would like to see smarter parking available arround prince to the property. The town of Bassendean is always thinking of ways to bring the community tepsthem, connelling that not to the property. The town of Bassendean is always thinking of ways to bring the community tepsthem, connelling that not to the proper					Whilfield street has traffic stop signs at Old Perth Road and Palmerston street intersections, then it becomes a cul-de-sac at Walson Street, plus it already has speed curfews for school hours around the school. I also (hink over zealous Police
The main 'Rat run' in the area is on Britison Sitelet from the roundshout at Kenny Sitelet (the Wesi Road, where driver use this like a drag sting, or at any of the intersection on this street where the do donuts. Parker Si Yes Great idea. Thanks for having the vision and drive to move this project forward. Si Whitfield Si Yes Great idea. Thanks for having the vision and drive to move this project forward. Whitfield Si Yes A residentia Ning between Old Porth Rd and Palmerston Si We have great concerns about the parking pays currently marked at the front of our house. Backing out of our driveway can be extremely dangerous as our view can be totally blocked by parked cars. We are in favour of removing the heavy vehicles traffic from the street eg Coles trucks and restaurant delivery vehicles. Has anyone ever considered angled parking around the Palmerston Si park for school and business patrons? Whitfield Si Yes PLEASE I! Make the section of Whitfield st between Oki Perth rd & Palmerston si ONE WAY. Since the great increase in parking in this section, have lost count of the number of times I have had to mount the karb to get out of the way of vehicles driving on the wrong side of the road into on coming traffic. Since people are obviously not capable of closelying the Road Level section of Whitfield st. Person would immediately stop all the problems. Thank you. I don. live on this street. I don. live on this street. Yes Whitfield Street Yes Whitfield Street Yes As a persent of school-aged children is support this proposal as it will reduce to the addressed for the safety of residents, and people wanting to access businesses in the area. I would like to see smarter parking available around palmerston square, on both whitfield and Hamiton is the parking on whittield ended to be addressed on both sides of old perth rd. I am not opposed to lowering the speed limit, or adding a stow point to help pedestrians, cars and residents coming and on this attreet. Whitfield Street Yes As a persent of school-					would set up speed cameras to collect revenue in a constant 30 kmh zone.
Parker SI Yes Creat idea. Thanks for having the vision and drive to move this project forward. 35 Whitfield SI. Yes Creat idea. Thanks for having the vision and drive to move this project forward. 36 Whitfield SI. Yes Creat idea. Thanks for having the vision and drive to move this project forward. 37 Whitfield SI. Yes As residents fiving between Old Porth Rd and Palmerston SI we have great concerns about the parking bays currently marked at the front of our house. Backing out of our driveway can be extremely dangerous as our view can be totally blocked by parked cars. We are in favour of removing the heavy vehicle traffic from the street og Coles trucks and restaurant delivery vehicles. Has anyone ever considered angled parking around the Palmerston SI park for school and business patrons? PLEASE !!! Make the section of Whitfield st. between Old Porth rd & Palmerston st ONE WAY. Since the great increase in parking in this section, have lost count of the number of times I have had to mount the kent to get out of the way of vehicles driving on the wrong side of the road into on coming traffic. Since people are obviously not capable of obeying the Road Laws & giving way correctly, it is only a matter of time before there is a bad accident there. A ONE WAY section would finmediately stop all the problems. Thank you. Thank you. 1 don't live on this street in the closure of Whitfield st between Palmerston and old perth rd. 1 feet that a new design to help with business and residents coming and on this street. 1 feet that a new design to help with business and residents coming and on this street. 2					By simple encouraging people to park on the street would create a slower road to navigate along.
Parker SI Yes Great idea. Thanks for having the vision and drive to move this project forward. As residents living between old Perith Rd and Palmerston SI ve have great concerns about the parking baye currently marked at the front of our house. Backing out of our driveway can be extremely dangerous as our view can be totally blocked by parked cars. We are in favour of removing the heavy vehicle traffic from the street eg Coles trucks and restaurant delivery vehicles. Has anyone ever considered angled parking around the Palmerston SI park for school and business patrons? Whitfield st Yes PLEASE II Make the section of Whitfield st, between Old Parth rd & Palmerston st ONE WAY. Since the spreat increase in parking in this section, have lost count of the number of times I have had to mount the kerb to get out of the way of vehicles driving on the wrong side of the road into on coming traffic. Since people are obviously not capable of obeying the Road Laws & giving way correctly, it is only a matter of time before there is a bad accident there. A ONE WAY section would immediately stop all the problems. Thank you. The concern have is the closure of Whitfield st between Palmerston and old perth rd. I feel that a new design to help with business and residents could be achieved. Parking needs to be addressed for the safety of residents, and people wanting to access businesses in the area, I would like to see smarter parking available around palmerston square, on both withfield and thanks of the vehic community. Whitfield Street Yes Whitfield Street Yes Surrey Street Yes Since the safety of bear the front of our driveway can be extremely dangerous as our view can be tutally blocked by parked and the project of the safety of residents, and people wanting to access businesses in the area, I would like to see smarter parking available around palmerston square, on both withfield and thanks or Larking on whitled and the project of the safety of residents, and people wanting to access businesses in the area, I wo			Wilson St	Yes	The project should be supported by improvements to Street reas start terms outside a drag strip, or at any of the infersection on this street where the do donuts. The project should be supported by improvements to Street reas street terms and any other properties and improvements to Street reas street terms and where prospects to support the project be close traffic and improve mentals.
Whitfield st Yes PLEASE !!! Make the section of Whitfield st, between Old Perth rd & Palmerston st ONE WAY. Since phengers in parking in this section, I have lost count of the number of times I have had to mount the kerb to get out of the way of vehicles driving on the wrong side of the road into on coming traffic. Since people are obviously not capable of obeying the Road Laws & giving way correctly, it is only a matter of time before there is a bad accident there. A ONE WAY section would immediately stop all the problems. Thank you. I idon, live on Yes I he concern I have is the closure of Whitfield at between Palmerston and old perth rd. I set that a new design to help with business and residents could be achieved. Parking needs to be addressed for the safety of residents, and people wanting to access businesses in the area. I would like to see smarter parking available around palmerston square, on both whitfield and Hamilton st. Parking on whitfield needs to be addressed on both sides of old perth rd. I am not opposed to lowering the speed limit, or adding a stow point to help pedestrians, cars and residents coming and going hibb their property. The town of Bassendean is always thinking of ways to bring the community, we can achieve a postitive result. My concern going alhead with a project to safety a few people without listering to time whole community. Whitfield Street Yes We are in travel of school-aged children's device and children community to eighe a post the result. My concern going alhead with a project to safety a few people without listering to the whole community. As a present of school-aged children's sping alhead with a project to safety a few people without listering to the whole community. As a present of school-aged children's sping alhead with a project to safety a few people without listering to the whole community. As a present of school-aged children's sping the community to eight the project to safety a few people without listering to the whole community. As a present of school-					Great idea. Thanks for having the vision and drive to move this project forward.
Whitfield st Yes PLEASE !!! Make the section of Whitfield st,between Old Perth rd & Palmerston st ONE WAY. Since the great increase in parking in this section, have lost count of the number of times I have had to mount the kerb to get out of the way of vehicles driving on the wrong side of the road into on coming traffic. Since people are obviously not capable of obaying the Road Laws & giving way correctly, it is only a matter of time before there is a bad accident there. A ONE WAY section would immediately stop all the problems. Thank you. I don't live on Yes this street, I have is the closure of Whitfield st between Palmerston and old perth rd. I lefe that a new design to help with business and residents could be achieved. Parking needs to be addressed for the safety of residents, and people wanting to access businesses in the area, I would like to see smarter parking available around palmerston square, on both whitfield and Hamilton st. Parking on whitfield needs to be addressed on both sides of old perth rd. I arm not opposed to lowering the speed limit, or adding a slow point to help pedestrians, cars and residents commandly or an achieve a positive result. My concern is going ahead with a project to salisty a few people without listening to the whole community. Whitfield Street Yes Taparent of school-aged children is support this proposal as it will reduce traffic and dollwary trucks around the school area, thereby make crossing Palmerston Steet hopefully easier. As a resident on a busy section of Whitfield Street, towards Old Perth Road, I strongly support the proposed cul-de-sac mki-way along, stopping through-traffic from Old Perth Road, It will be a minor inconvenionce for major gain - no delivery trucks heading forform shops & a reduction in cars trying to edge along past ALL, the parked cars. I PROPOSE a roundabout at the intersection of Palmerston & Whitfield Street PLEASE, for a couple of reasons: 1. To allow a safer crossing for children communiting to school 2. Slow down traffic that wi			35 Whitfield St	Yes	As residents living between Old Porth Rd and Palmerston St we have great concerns about the parking bays currently marked at the front of our house. Backing out of our driveway can be extremely dangerous as our view can be totally blocked by
Make the section of Whitfield st, between Old Perth rd & Palmerston st ONE WAY. Since the great increase in patients of the way of vehicles driving on the wrong side of the road into on coming traffic. Since people are obviously not capable of obeying the Road Laws & giving way correctly, it is only a matter of time before there is a bad accident there. A ONE WAY section would immediately stop all the problems. Thank you. The concern I have is the closure of Whitfield st between Palmerston and old perth rd. I leef that a new design to help with business and residents could be achieved. Parking needs to be addressed for the safety of residents, and people wanting to access businesses in the area. I would like to see smarter parking available around have a business on this street. I leef that a new design to help with business and residents could be achieved. Parking needs to be addressed on both sides of old perth rd. I am not opposed to lowering the speed limit, or adding a stow point to help pedestrians, cars and residents coming and going into their property. The town of Bassendean is always thinking of ways to bring the community together, something that needs to be congratulated. I truly think that listening to the needs of residents, businesses and the wider community, we can achieve a positive result. My concern is going alread with a project to satisfy a few people without listening to the whole community. As a parent of school-aged children I support this proposal as it will reduce traffic and dollvery trucks around the school area, thereby make crossing Palmerston Steet hopefully easier. As a resident on a busy section of Whitfield Street, towards Old Perth Road, I strongly support the proposed cul-de-sac mid-way along, stopping through-traffic from Old Perth Road. It will be a minor inconvenience for major gain - no delivery trucks heading forfrom shops & a reduction in care trying to edge along past ALL. the parked cars. I PROPOSE a roundabout at the intersection of Palmerston & Whitfield S					parked cars. We are in tayour of removing the heavy vehicle traffic from the street eg Coles trucks and restaurant delivery vehicles. Has anyone ever considered angled parking around the Palmerston St park for school and business partons?
Make the section of Whitfield st, between Old Perth rd & Palmerston st ONE WAY. Since the great increase in patients of the way of vehicles driving on the wrong side of the road into on coming traffic. Since people are obviously not capable of obeying the Road Laws & giving way correctly, it is only a matter of time before there is a bad accident there. A ONE WAY section would immediately stop all the problems. Thank you. The concern I have is the closure of Whitfield st between Palmerston and old perth rd. I leef that a new design to help with business and residents could be achieved. Parking needs to be addressed for the safety of residents, and people wanting to access businesses in the area. I would like to see smarter parking available around have a business on this street. I leef that a new design to help with business and residents could be achieved. Parking needs to be addressed on both sides of old perth rd. I am not opposed to lowering the speed limit, or adding a stow point to help pedestrians, cars and residents coming and going into their property. The town of Bassendean is always thinking of ways to bring the community together, something that needs to be congratulated. I truly think that listening to the needs of residents, businesses and the wider community, we can achieve a positive result. My concern is going alread with a project to satisfy a few people without listening to the whole community. As a parent of school-aged children I support this proposal as it will reduce traffic and dollvery trucks around the school area, thereby make crossing Palmerston Steet hopefully easier. As a resident on a busy section of Whitfield Street, towards Old Perth Road, I strongly support the proposed cul-de-sac mid-way along, stopping through-traffic from Old Perth Road. It will be a minor inconvenience for major gain - no delivery trucks heading forfrom shops & a reduction in care trying to edge along past ALL. the parked cars. I PROPOSE a roundabout at the intersection of Palmerston & Whitfield S			Whitfield st	Yes	PLEASE III
Since the great increase in parking in this section, have lost count of the number of times I have had to mount the kerb to get out of the way of vehicles driving on the wrong side of the road into on coming traffic. Since people are obviously not capable of obeying the Road Laws & giving way correctly, it is only a matter of time before there is a bad accident there. A ONE WAY section would immediately stop all the problems. Thank you. The concern I have is the closure of Whitfield st between Palmerston and old perth rd. I set that a new design to help with business and residents could be achieved. Parking needs to be addressed for the safety of residents, and people wanting to access businesses in the area. I would like to see smarter parking available around have a business on the business on the white and have a business on the will be a minor in the pedestrians, cars and residents coming and on this street Whitfield Street Whitfield Street Yes Since the great increase in parking in this section, have lost count of the way of vehicles driving on the wrong side of the road into on coming traffic. Since the great increase in parking and accident there. A ONE WAY section would immediately stop all the problems. Thank you. I be concern I have is the closure of Whitfield st between Palmerston and old perth rd. I feel that a new design to help with businesses and residents coming and on this street. I feel that a new design to help pedestrians, cars and residents coming and point in their property. The town of Bassendean is always thinking of ways to bring the community together, something that needs to be congratulated. I truly think that it istending to the needs of residents, businesses and the wider community, we can achieve a positive result. My concern is going aleaded with a project to satisfy a few people without listening to the whole community. As a parent of school-aged children I support this proposal as it will reduce trainfic and delivery trucks around the school area, thereby make c	1				
Since people are obviously not capable of obaying the Road Laws & giving way correctly, it is only a matter of time before there is a bad accident there. A ONE WAY's section would immediately stop all the problems. Thank you. The concern I have is the closure of Whitfield st between Palmerston and old perth rd. I feel that a new design to help with business and residents could be achieved. Parking needs to be addressed for the safety of residents, and people wanting to access businesses in the area. I would like to see smarter parking available around palmerston square, on both whitfield and Hamilton st. Parking on whitfield needs to be addressed on both sides of old perth rd. I am not opposed to lowering the speed limit, or adding a slow point to help pedestrians, cars and residents coming and going into their property. The town of Bassendean is always thinking of ways to bring the community, we can achieve a positive result. My concern is going ahead with a project to satisfy a few people without listening to the whole community. Whitfield Street Yes Whitfield Street Yes Surrey Street Yes I absolutely support this concept. One concern however will be the liming of rubbish trucks coming down Hamilton St past the primary school. If this happens at drop off time it could create quite a lot of concersion. I am also interested in the					Since the great increase in parking in this section,I have lost count of the number of times I have had to mount the kerb to get out of the way of vehicles driving on the wrong side of the road into on coming traffic.
Thank you. The concern I have is the closure of Whitfield st between Palmerston and old perth rd. I feel that a new design to help with business and residents could be achieved. Parking needs to be addressed for the safety of residents, and people wanting to access businesses in the area. I would like to see smarter parking available around palmerston square, on both whitfield and Hamilton st. Parking on whitfield needs to be addressed on both sides of old perth rd. I feel that a new design to help with business and residents could be achieved. Parking needs to be addressed on both sides of old perth rd. I feel that a new design to help with business and residents coming and palmerston square, on both whitfield and Hamilton st. Parking on whitfield needs to be addressed on both sides of old perth rd. I feel that a new design to help with business and residents could be achieved. Parking needs to be addressed on both sides of old perth rd. I feel that a new design to help with business and residents could be achieved. Parking needs to be addressed on both sides of old perth rd. I feel that a new design to help with business and residents could be achieved. Parking needs to be addressed on both sides of old perth rd. I feel that a new design to help within business and residents could be achieved. Parking needs to be addressed for the safety of residents, and people wanting to access businesses in the area. I would like to see smarter parking available around palmerston square, on both whitfield steeds to be addressed on both sides of old perth rd. I feel that a new design to help within that issening to be econgratulated. I truly think that istening to the needs of be congratulated. I truly think that listening to the needs of the people without listening the needs to be congratulated. I truly think that listening to the needs of the people without listening the needs to be congratulated. I truly think that listening to the needs of the congratulated. I truly think that listening to the needs of the peo					Since people are obviously not capable of obeying the Road Laws & giving way correctly, it is only a matter of time before there is a bad accident there.
The concern I have is the closure of Whitfield st between Palmerston and old perth rd. I feel that a new design to help with business and residents could be achieved. Parking needs to be addressed for the safety of residents, and people wanting to access businesses in the area. I would like to see smarter parking available around palmerston square, on both whitfield and Hamilton st. Parking on whitfield each to be addressed on both sides of old perth rd. I am not opposed to lowering the speed limit, or adding a slow point to help pedestrians, cars and residents coming and going into their property. The town of Bassendean is always thinking of ways to bring the community together, something that needs to be congratulated. I truly think that listening to the needs of residents, businesses and the wider community, we can achieve a positive result. My concern is going ahead with a project to satisfy a few people without listening to the whole community. As a parent of school-aged children I support this proposal as it will reduce traffic and dolivery trucks around the school area, thereby make crossing Palmerston Steet hopefully easier. As a resident on a busy section of Whitfield Street, towards Old Perth Road, I strongly support the proposed cut-de-sac mid-way along, stopping through-traffic from Old Perth Road. It will be a minor inconvenience for major gain - no delivery trucks heading to/from shops & a reduction in cars trying to edge along past ALL the parked cars. I PROPOSE a roundabout at the intersection of Palmerston & Whitfield Street PLEASE, for a couple of reasons: 1. To allow a safer crossing for children communiting to school 2. Slow down traffic that will be racing down Palmerston to West Road (from Gulldford Ro) given Whitfield will have a cut-de-sac. There have been numerous accidents at that intersection whereby drivers fail to stop at the stop sign & sail through Palmerston Street - and being ploughed by cars traveling legally along Palmerston. Surrey Street Yes I absolutely support this					
I feel that a new design to help with business and residents could be achieved. Parking needs to be addressed for the safety of residents, and people wanting to access businesses in the area, it would like to see smarter parking available around patimens to square, no both whithfield and Hamilton st. Parking on whithfield needs to be addressed on both sides of old perth r.d. I am not opposed to lowering the speed limit, or adding a slow point to help pedestrians, cars and residents coming and going into their property. The town of Bassendean is always thinking of ways to bring the community of bee congratulated. I truly think that listening to the needs of residents, businesses and the wider community, we can achieve a positive result. My concern is going ahead with a project to satisfy a few people without listening to the whole community. As a parent of school-aged children I support this proposal as it will reduce traffic and delivery trucks around the school area, thereby make crossing Palmerston Steet hopefully easier. As a parent of school-aged children I support this proposal as it will reduce traffic and delivery trucks around the school area, thereby make crossing Palmerston Steet hopefully easier. As a parent of school-aged children I support the proposal cul-de-sac mixt-way along, stopping through-traffic from Old Perth Road, I twill be a minor inconvenience for major gain - no delivery trucks heading toffrom shops & a reduction in cars trying to edge along past ALL, the parked cars. I PROPOSE a roundabout at the intersection of Palmerston & Whitfield Street PLEASE, for a couple of reasons: 1. To allow a safer crossing for children communiting to school 2. Stow down traffic that will be racing down Palmsetson to West Road (from Gulfford Rd) given Whitfield will have a cul-de-sac. There have been numerous accidents at that intersection whereby drivers fail to stop at the stop sign & sail through Palmerston Street - and being ploughed by cars traveling legally along Palmerston. Surrey Street Yes			i don.t live on	Ŷes	
have a business on this street patherston square, on both whitfield needs to be addressed on both sides of old pertlin cl. 1 am not opposed to lowering the speed limit, or adding a slow point to help pedestrians, cars and residents coming and going into their property. The town of Bassendean is always thinking of ways to bring the community together, something that needs to be congratulated. I truty think that listening to the needs of residents, businesses and the wider community, we can achieve a positive result. My concern is going ahead with a project to satisfy a few people without listening to the whole community. As a parent of school-aged children I support this proposal as it will reduce traffic and delivery trucks around the school area, thereby make crossing Palmerston Steet hopefully easier. As a parent of school-aged children I support this proposal as it will reduce traffic and delivery trucks around the school area, thereby make crossing for high traffic from Old Perth Road, I strongly support the proposed cul-de-sac mixt-way along, stopping through-traffic from Old Perth Road, I strongly support the proposed cul-de-sac mixt-way along, stopping through-traffic from Old Perth Road, I strongly support the proposed cul-de-sac mixt-way along, stopping through-traffic from Old Perth Road, I strongly support the proposed cul-de-sac mixt-way along, stopping through-traffic from Old Perth Road, I strongly support the proposed cul-de-sac mixt-way along, stopping through-traffic from Old Perth Road, I strongly support the proposed cul-de-sac mixt-way along, stopping through-traffic from Old Perth Road, I strongly support the proposed cul-de-sac mixt-way along, stopping through-traffic from Old Perth Road, I strongly support the proposed cul-de-sac mixt-way along, stopping through-traffic from Old Perth Road, I strongly support the proposed cul-de-sac mixt-way along of cul-de-sac mixt-way along through-traffic from Old Perth Road, I strongly support the proposed cul-de-sac mixt-way along through-traffic f	1		this street, i		I feel that a new design to help with business and residents could be achieved. Parking needs to be addressed for the safety of residents, and people wanting to access husinesses in the area. I would like to see smarter parking available around
on this street going into their property. The town of Bassendean is always thinking of ways to bring the community together, something that needs to be congratulated. I truly think that listening to the needs of residents, businesses and the wider community, we can achieve a positive result. My concern is going ahead with a project to satisfy a few people without listening to the whole community. Whitfield Street Yes As a parent of school-aged children I support this proposal as it will reduce traffic and delivery trucks around the school area, thereby make crossing Palmerston Steet hopefully easier. As a resident on a busy section of Whitfield Street, towards Old Perth Road, I strongly support the proposed cul-de-sac mkl-way along, stopping through-traffic from Old Perth Road. It will be a minor inconvenience for major gain - no delivery trucks heading to/from shops & a reduction in cars trying to edge along past ALL the parked cars. I PROPOSE a roundabout at the intersection of Palmerston & Whitfield Street PLEASE, for a couple of reasons: 1. To allow a safer crossing for children communiting to school 2. Slow down traffic that will be racing down Palmerston to West Road (from Guildford Rd) given Whitfield will have a cul-de-sac. There have been numerous accidents at that intersection whereby drivers fail to stop at the stop sign & sail through Palmerston Street - and being ploughed by cars traveling legally along Palmerston. Surrey Street Yes I absolutely support this concept. One concern however will be the timing of rubbish trucks coming down Hamilton St past the primary school. If this happens at drop off time it could create quite a lot of concestion. I am also interested in the	1				palmers for square, on both whitfield and Hamilton st. Parking on whitfield needs to be addressed on both sides of old peril red. Lem not conceed to lowering the speed limit, or adding a slow point to be needestrians, cars and recidents coming and
Whitfield Street Yes As a parent of school-aged children I support this proposal as it will reduce traffic and dolivery trucks around the school area, thereby make crossing Palmerston Steet hopefully easier. As a resident on a busy section of Whitfield Street, towards Old Perth Road, I strongly support the proposed cul-de-sac mid-way along, stopping through-traffic from Old Perth Road. It will be a minor inconvenience for major gain - no delivery trucks heading to/from shops & a reduction in cars trying to edge along past ALL, the parked cars. I PROPOSE a roundabout at the intersection of Palmerston & Whitfield Street PLEASE, for a couple of reasons: 1. To allow a safer crossing for children communiting to school 2, Stow down traffic that will be racing down Palmerston to West Road (from Guildford Rd) given Whitfield will have a cul-de-sac. There have been numerous accidents at that intersection whereby drivers fail to stop at the stop sign & sail through Palmerston Street - and being ploughed by cars traveling legally along Palmerston. Surrey Street Yes Reid Street I absolutely support this concept. One concern however will be the timing of rubbish trucks coming down Hamilton St past the primary school. If this happens at drop off time it could create quite a lot of concestion. I am also interested in the			on this street		going into their property. The town of Bassendean is always thinking of ways to bring the community together, something that needs to be congratulated. I truly think that listening to the needs of residents, businesses and the wider community, we
As a resident on a busy section of Whitfield Street, towards Old Perth Road, I strongly support the proposed cul-de-sac mid-way along, stopping through-traffic from Old Perth Road. It will be a minor inconvenience for major gain - no delivery trucks heading to/from shops & a reduction in cars trying to edge along past ALL the parked cars. I PROPOSE a roundabout at the intersection of Palmerston & Whitfield Street PLEASE, for a couple of reasons: 1. To allow a safer crossing for children communiting to school 2. Slow down traffic that will be racing down Palmerston to West Road (from Guildford Rd) given Whitfield will have a cul-de-sac. There have been numerous accidents at that intersection whereby drivers fail to stop at the stop sign & sail through Palmerston Street - and being ploughed by cars traveling legally along Palmerston. Surrey Street Yes Reid Street I absolutely support this concept. One concern however will be the timing of rubbish trucks coming down Hamilton St past the primary school. If this happens at drop off time it could create quite a lot of concestion. I am also interested in the			Whitfield Street	Yes	As a parent of school-aged children is support this proposal as it will reduce traffic and delivery trucks around the school area thereby make crossion Palmerston Staet honefully easier
heading Coffrom shops & a reduction in cars trying to edge along past ALL, the parked cars. I PROPOSE a roundabout at the intersection of Palmerston & Whitfield Street PLEASE, for a couple of reasons: 1. To allow a safer crossing for children communiting to school 2. Slow down traffic that will be racing down Palmerston to West Road (from Gulkflord Rd) given Whitfield will have a cul-de-sac. There have been numerous accidents at that intersection whereby drivers fail to stop at the stop sign & sail through Palmerston Street - and being ploughed by cars traveling legally along Palmerston. Surrey Street Yes Reid Street Yes I absolutely support this concept. One concern however will be the timing of rubbish trucks coming down Hamilton St past the primary school. If this happens at drop off time it could create quite a lot of concession. I am also interested in the					As a resident on a busy section of Whitfield Street, towards Old Perth Road, I strongly support the proposed cut-de-sac mid-way along, stopping through-traffic from Old Perth Road. It will be a mingr inconvenience for major gain - no delivery trucks
(from Guildford Rd) given Whithield will have a cut-de-sac. There have been numerous accidents at that intersection whereby drivers fail to stop at the stop sign & sail through Palmerston Street - and being ploughed by cars traveling legally along Palmerston. Surrey Street Yes Reid Street Yes I absolutely support this concept. One concern however will be the timing of rubbish trucks coming down Hamilton St past the primary school. If this happens at drop off time it could create quite a lot of concestion. I am also interested in the	1				heading to/from shops & a reduction in cars trying to edge along past ALL, the parked cars.
Palmerston. Surrey Street Yes Reid Street Yes Reid Street Yes I absolutely support this concept. One concern however will be the timing of rubbish trucks coming down Hamilton St past the primary school. If this happens at drop off time it could create quite a lot of concestion. I am also interested in the	1				I PROPOSE a roundabout at the intersection of Palmerston & Whitfield Street PLEASE, for a couple of reasons: 1. To allow a safer crossing for children communiting to school 2. Slow down traffic that will be racing down Palmsertson to West Road
Surrey Street Yes Reid Street Yes I absolutely support this concept. One concern however will be the timing of rubbish trucks coming down Hamilton St past the primary school. If this happens at drop off time it could create quite a lot of concestion. I am also interested in the					Ribertson. Street - and being ploughed by cars traveling legally along Palmerson.
Reid Street Yes I absolutely support this concept. One concern however will be the timing of rubbish trucks coming down Hamilton St past the primary school. If this happens at drop off time it could create quite a lot of congestion. I am also interested in the junctions with the intersecting major roads (le Reid, Bridson, Palmerston) and whether these will have traffic calming as well.					
junctions with the intersecting major roads (te Reid, Bridson, Palmerston) and whether these will have traffic calming as well.			Reid Street	Yes	Labsolutely support this concept. One concern however will be the timing of rubbish trucks coming down Hamilton St past the primary school. If this happens at drop off time it could create quite a lot of congestion. I am also interested in the
	<u> </u>			• • •	junctions with the miersecuring major roads (le Reiz, Bridson, Palmerston) and whether these will have traffic calming as well.

			Do you	
			generally	
		What street do		
Name:	Email: Q2 Response	you live on?	project? Q4 Rosponse	Do you have any comments, concerns or questions about this project (including the concept design)? Q5 Response
ut nesponse	WE Nesponse	Parker Street		us response
		Claughton Way		
		Seventh avenue		
		Old Perth rd Jubilee Ave	Yes	
		Whitfield Street	Yes	Great project we need more of these streets around town. I think it is a great idea. The street design should be geared away from the automobile and promote walking and cycling (bike lanes). Promote the sustainable use of verge spaces - native vegetation and street trees.
		Whitfield St	Yes	I Generally Support the sale active at proposal. My concern is related to impact on Harcourt St at school start and finish times. Parents of the original carbon land to park depressions at the responsable of the proposal start and finish times.
				the actual corners of Whitfield and Harcourt. I have concerns that this creates an unsafe situation for users of the safe active path at school start and finish times and that loss of parking by the school will make this creates an unsafe situation for users of the safe active path at school start and finish times and that loss of parking by the school will make this considerably worse. Do you have any plans to widen the road/ create parking cutouts in the verges along Harcourt st running west from Whitfield SI?
		James St whitfield	Yes	Orleans of the state of the sta
		winglea	No	Only would support if cyclists (including children) are kept completely separated from cars. All the images etc show adults on bikes, kids are more unpredictable and sharing the road with a large mass (at whatever speed) is a recipe for disaster. Skateboards and scooters should also be taken into account. Suggest cutting two bike lanes into the verges and enforcing use of those and obeyance of road safety rules. Some of the scenarios put forward in say, Stirling are ridiculously unsafe with bottlenecks at slow points with bikes and two cars coming in opposite directions. Someone sconer of later will get impatient, this happens often enough now.
		Whitfield	Nο	1) Noise pollution caused by traffic going over the speed bumps for residents along Whitfield Street; as occurred with the trial on Bridson Street. What is currently a rather quiet street will become a noisy, cluttered and congested street, particularly with school traffic. Despite efforts from the school, parents will continue to drive their children to school. There doesn't seem to be a 'genuine desire' for parents to walk/cycle to school, even in fine weather. They would much rather park on verges, block residents driveways, cause congestion and the like even if they live less than a street away. I personally doubt that a 'cycle street' will be the incentive to bring about a 'substantial mindset and lifestyle' shift.
				2) The Town of Bassendean isn't the most cyclist-friendly suburb. Where will this cycleway lead cyclists? To facilities, namely the shopping precinct, which isn't equipped to handle cyclists i.e. poor/limited access, lack of bike racks.
				3) The Council makes mention of planting more trees in the project precinct. Such notion is concerning, as a walk along most streets within Bassendean will show that Council is struggling to maintain verge trees that it already has, with many growing through power lines. Any planting of trees and shrubs should be done with a little more forethought and care than those in the median strip on Old Perth Road, between the shopping car park and office/commercial buildings. The shrubs, one in particular, block/hinhedr the line of sight of approaching vehicles. Mothers with prams, the elderly in mobility devices and the disabled in wheelchairs need to move onto the road to assess whether it is safe to cross. An accident waiting to happen and poses real concerns whether the same will occur along Whitried Street with school children, congestion with the cycle way and traffic.
		West Road	Yes	
		Whilfield	No	1) Whilst the speed limit will be reduced, I struggle to see how narrowing, congesting and reducing the visibility along Whilfield Street will provide a safer outcome for pedestrians, in particular small school children. Evidence of poor placement of trees undertaken during the Town of Bassendean previous developments is evident on Old Perth Rd, where people need to step onto the road to see oncoming traffic, with their visual assessment hindered by shrubs and trees in the median strip. Motorists too are unable to see small pedestrians as they approach the crossing.
				2) Noise pollution to the residents of Whitfield Street, of traffic going over the speed bumps. Having previously lived in a house nearby to speed bumps within Bassendean; the speed bumps will change Whitfield Street from a quiet street to a noisy and congested street for residents.
				3) Has research been undertaken as to the 'demand and need' for a cycleway within Bassendean. Very few parents utilise the footpaths provided to walk their children to school, much preferring to drive and cause car parking and street congestion. Would the merits of a cycleway cause a massive change in pedestrian, motorists behaviour and mindsets to warrant the financial outlay to the Town of Bassendean and the burden placed on Whitfield Street residents? One only needs to observe cycle ways elsewhere to see where a cycleway is available, cyclists still elect to use the road.
	· ·	West Road	No	offer the following comments on the proposed concept design of the bike boulevard.
				The position stated that traffic from Whitfield Street will not be displaced to other roads is unlikely to be true. This is due to the proposed disconnection of Whitfield Street near the intersection with Old Perth Road. Traffic will need to go around this area and use other roads which could previously access through this area.
				The concept of having a bike boulevard is undermined and rendered largely ineffective by disconnecting the boulevard at major roads such as Bridson Street and Reid Street. The Bike Boulevard will generally reduce connectivity and legibility of the road network.
				The Department of Transport blike maps (Swan and Stirling Area) already identify a route through Bassendean along Bassendean Parade, North Road, and Devon Road which is a "Good Road Riding Environment" which links the origin and
				destination in the same manner as the Whitfield Safe Active Street would do. Previous traffic calming devices were installed on Shackleton Street and were subsequently removed after a poil of local residents Indicated their lack of popularity.
				This proposed work has not been co-ordinated with adjacent recent work on West Road to slow the traffic environment adjacent the school. The recent work on West Road has effectively slowed the traffic in this area, so implementation of this bike
				Doulevard is now less leasible due to a local distributor road already being subject to fraffic treatments.
				The bike boulevard fundamentally links Sandy Beach reserve to the town centre only. The number of people travelling between these 2 locations is very small. There is also no onwards connectivity from Sandy Beach reserve as the paths which run leaves the sandy Beach reserve to the town centre only. The number of people travelling between these 2 locations is very small. There is also no onwards connectivity from Sandy Beach reserve as the paths which run
				along the river towards Ashfield are in poor condition, sometimes flooded, and terminate at a set of stairs in Ashfield without any linkage to other river paths. The funds could be better spent connecting other parts of the cycling network, in particular providing a connection from the local area in Bassendean to the arterial cycle path along the railway line. There are very limited and widely spaced safe
				crossings of Guildiord Road Detween Tonkin Highway and Old Perth Road, meaning local cyclists have limited access to use the main cycle path
				In summary, the cycling environment in the areas on and around Whitfield Street is currently satisfactory and the proposed bike boulevard will unnecessarily shift traffic to other roads and create unintended consequences for the balance of the road.
				network. The funds proposed for this project could be better spent in linking existing cycle paths to the rest of the arterial cycling network, in particular across Guildford road which serves as a major barrier to people accessing existing cycling infrastructure from the Bassendean and Ashfield Areas. As such, I do not support this proposal.
		MILES-1101	hr.	
		Whitfield St	No	We live on the cul-de-sac, where the majority of residents recently rejected a path. It is very quietwe don't want additional cyclists etc.
				A designated active st and lack of parking at Sandy Beach could also result in increased at parking on the cul-de-sac to access the pathway. We would then demand resident parking only for the cul-de-sac.
				If the steps at end of twer path are opened to cycleway, more recreational cyclists will be attracted.
				We don't want nature path at end of cul-de-sac to be expanded/trees destroyed. We propose active st to come down to Reid, turn left as a shared cycle/pedestrian pathway to West Rd and then to follow as shared cycle/pedestrian pathway to river.
				we propose active st to come down to read, turn left as a shared cycle/pedestrian pathway to west Rd and then to follow as shared cycle/pedestrian pathway to river. Council could consider a cale for old vineyard site at junction of Bassendean Pde, Reid & West as cycle cale, as has been proposed previously.
		74B Whitfield	Yes	It is very important that careful consideration in partnership with landscapers and planners be undertaken to ensure the vegetation/slow points/chicages do not appear as after thoughts as they do on the Bayswater Leake St Boylevard. The
		Street		landscaping, or lack thereof, on Leake Street is detrimental to the street appeal and detracts from the benefits of such an innovative concept
				Careful planning with regards slow points/chicanes and driveway/verge/bin access needs to assessed, reassessed and with continued resident consultation as many people own 4WD's, trailors, caravans, etc and currently some of the locations will impede access. I specifically refer to around my residence at 74b Whitfield which includes new construction and driveway locations across the road. This is of great concern to me.
				Further, more consideration needs to be given to the high level of traffic during school drop off/pick up times with Whitfield St a primary school access point. Potential for bottlenecking at slow points may lead to increased frustration/danger on an
				aiready dusy street with many children using it as a way to get to school.
1				Integration of the full design and ongoing resident consultation will be key to its success. Thank you.

		11-11	Do you generally	
		What street do		
Name: Q1 Response	Email: Q2 Response	you live on? Q3 Response	project? Q4 Response	
		Whitfield St	•	lattended the recent briefing on this concept design last week.
				I have also visited the Bayswater concept to fully appreciate design elements.
				The meeting fast week could not inform interested parties of the final design. Details such as type/height of traffic calming were unavailable, meaning that it is impossible to be firm in ones opinion as to how this project will impact residents and the wider community.
				Speed signs do not slow traffic down, and I am concerned that measures to do so will involve barriers that are too steep, resulting in braking on approach, and acceleration away from whatever is being proposed. It is disconcerting to learn that the street is proposed to be altered, yet minimal research has been undertaken to see if residents/community members have any interest in riding bikes along this route. Today (5th March) one bike used the street between 10 and 11am.
				From a personal perspective, I have greater faith in closing streets off - as has already taken place at Whitfield St/Watson st, and measures of this nature could easily be implomented at Whitfield St/Deakin St Intersection, allowing the street to be much safer for all users, with lower speeds and bike paths allowed to pass through the closed element. This would negatively impact fewer numbers of residents, avoid the unsightly signs and road markings currently used in these designs, and give more of a community feel to the street.
				Narrowing the roads and using raised barriers will make life difficult for boat and trailer owners, lead to excessive noise when 4WD owners blast over the ramps, and do little for the community in general.
				Untit proper surveys are carried out (how many senior citizens intend to use bikes?), and final proposals put to paper, it is pretty poor to expect residents to be able to give a considered opinion.
				Regards, ·
			No	Andy S.
		Whitfield St.		General response: -Live on Whitfield St and support the notion of PSPs feeding into Safe Active Streets. -WSUD opportunities: I strongly support the implementation of Water Sensitive Urban Design for road verges and drains and see this proposal as an opportunity to make some real changes along this route – please give this high priority. -Design templates: I ask that common sense prevail when looking at the reality on the ground so that dumb application of the model does not impose a nonsense solution such as seems to be about to happen along the PSP on Railway Parade alongside Success Hill Station where the formulaic application of a design template will cause removal of valuable vegetation in a very low-traffic street.
				Sheet 1, 2, 3 & 4 of 15. Need a traffic design that brings trucks in and out onto Guildford Road at Whitfield St rather than from south. Like that the design tries to discourage trucks accessing Village from Shackleton St but is there a more effective way to do that? Where will they go when this route is closed?
				Sheet 5 of 15 *Balmerston Square park – replace mountable kerbing so that road drains into park. Could be used for angle parking to ease pressure on cafe strip. *Balmerston St Intersection – good to switch the Stop signs to Palmerston St as this slows east-west traffic. *BDkph is good.
				Sheet 6 of 15 •The school is the most important part of this plan. As people approach from all the access points to drop off and pickup. I did wonder why the design does not base itself around the school so that there is a safer circle of access to the east and west of the school, rather than going north-south past it but now I get that the idea is to put in a safe-cycle grid connection, rather than choose a section in isolation.
				Sheet 7 & 8 of 15 *The pinch point is probably the only one in the whole plan that is likely to make a valuable difference. Good to slow drivers approaching the school, perhaps help to achieve 30kph limit. *Things are already quiet at the Watson St intersection. *Lots of scope for tree planting. How were these vegetation spots selected?
				Sheet 9 & 10 of 15 This is already a slow section due to the closure at Watson St. Can't see any point to pinch points – let's have the WSUD features without the pinching?
	~		Yes	Sheet 11, 12, 13 of 14 •Bheets 11 & 12 I support the removal of mountable curb all along this section as traffic is minimal and it would allow more rainwater to roadside vegetation. In particular the cut de sac end onto the Ashfield Flats. •Clan't see any point to pinch points on sheets 11 & 12 – except to facilitate WSUD features - is there another way to do this? •Slowing traffic on Reid Street would be a good thing, but


.

ı



Appendix 5 – Hardcopy Survey / Feedback Form Responses

• 32 responses via the letter drop hardcopy survey / feedback form





Do you generally support this project? / Yes No
Do you generally support this project? Ves No Do you have any comments, concerns or questions about this project (including the concept
design)?
The crossing over from whitfield (crossing over Bridson) shows
a speed hump - will there be a speed hump furthal along Bondson? to slow traffic before this crossing?
magne mas drawing.
What street do you live on?
Conta
Name
Email:
Thank
Disclaimer: The information contained in this publication is
provided in good faith and believed to be accurate at time of publication. The Town shall in no way be liable for any loss sustained or incurred by anyone relying on the information.
January 2018
EAS

(A.d)

Do you generally support this project?	No.
docion\2	or questions about this project (including the concept
Fally support the co proposal. Site is w Must ensure speed The streetscape illi- environment which into the roadway for	ell chosen - limit is physically enforceable ustrated below suggests an may see children spill over or play - I support this.
What street do you live on? Hami	LTON Street Southern End.
Contact	
Name:	E Commence of the Commence of
Email:	
Thank you for your input.	
	Disclaimer: The information contained in this publication is provided in good faith and believed to be accurate at time
	of publication. The Town shall in no way be liable for any loss sustained or incurred by anyone relying on the information. January 2018
RE E	

Do you generally support this project? No Do you have any comments, concerns or questions about this project (including the concept design)? Not at the moment. The map that you included, was self explanatory and answered my questions, there you. What street do you live on? Hamilton Street. Contact Name: Email: Thank y Disclaimer: The information contained in this publication is provided in good faith and believed to be accurate at time of publication. The Town shall in no way be liable for any loss sustained or incurred by anyone relying on the information. January 2018

Do you generally support this project? Ves No
Do you have any comments, concerns or questions about this project (including the concept design)?
THIS IS A SENSIBLE IDEA, AS IT TAKES BIKES OFF WEST ROAD.
THERE SHOULD ALSO BE A DEDICATED BIKE LANE ON
REID STREET, BRISDON, PALMERSTON AND OLD PERTH ROAD
What street do you live on? WHITFIELD STREET
Contact details (optional):
Name:
Email:
Thank you for your input.
Disclaimer: The information contained in this publication is provided in good faith and believed to be accurate at time
of publication. The Town shall in no way be liable for any loss sustained or incurred by anyone relying on the information. January 2018
Salidaly 2018
TATITIES TO THE TOTAL PROPERTY.
E

Do you generally support this project?	Yes No
Do you have any comments, concerns design)?	or questions about this project (including the concept
I Believe THE FOR	MODING SHOULD BE CONSIDERED.
1. WHITERD ST TO C	BE ONE DAY TRAFFIE TO THE NEXT
2 REMOVE THE FIRST	6 PRAVIAL BAYS ON THE EASTERN STEAM PORCH.
THIS IS COLRENTLY A IN	RAFFIC DANGER NOW & LOW CONTINUE TO
	HAPPIÐN.
what street do you live on?	Des REATH RO & WHITTERD STREET.
Contact details (optional):	
Name:	The state of the s
Email:	and the same of th
Thank you for y	
	Disclaimer: The information contained in this publication is
	provided in good faith and believed to be accurate at time of publication. The Town shall in no way be liable for any loss sustained or incurred by anyone relying on the information.
	January 2018
Š. Ž	
	The second secon

E

1

Do you generally support this project? Yes No
Do you have any comments, concerns or questions about this project (including the concept design)?
If you make this street semi under able it will turn James It into a worse rat nun than it already is. Other streets suffer. Is this Jair? Does a councillor line on whitfield?
What street do you live on? James
Contact details (optional):
Name:
Email:
Thank you for your input.
JAECEINED 13 LEB VOIR 1 OMN OF BASSENDEAN
Disclaimer: The information contained in this publication is provided in good faith and believed to be accurate at time of publication. The Town shall in no way be liable for any loss sustained or incurred by anyone relying on the information. January 2018
A RELIGION ASSET

Do you generally support this project? Yes No
Do you have any comments, concerns or questions about this project (including the concept design)?
IT APPEARS TO BE A GOOD PLAN TO HELP CYCLISTS AND PEDESTRIANS AND SLOWING CAR TRAFFIC IS NOT A BAD THING
What street do you live on? OLD PEATH ROAD
Contact details (optional):
Name:
Email:
Thank you for your input.
Disclaimer: The information contained in this publication is provided in good faith and believed to be accurate at time of publication. The Town shall in no way be liable for any loss sustained or incurred by anyone relying on the information. January 2018
To the state of th
SE S

W 2.4

Do you generally support this project? Ves No
Do you have any comments, concerns or questions about this project (including the concept design)?
I suggest ripple strips on West Rol to deter mit run traffic avoiding Whitfield St. Possibly block West Rd at the roundabout near the football ground and re-route along OPR, giving Local Dusinesses more access to through-traffic. E-bikes are the new way to traverse the city so perhaps set up charging stations.
What street do you live on? West Rd
Contact details (optional):
Name:
Email:
Thank y
Disclaimer: The information contained in this publication is provided in good faith and believed to be accurate at time of publication. The Town shall in no way be liable for any loss sustained or incurred by anyone relying on the information. January 2018
A RELIEF TO A STATE OF THE RESIDENCE OF

Do you generally support this project? Yes No
Do you have any comments, concerns or questions about this project (including the concept design)?
I SUCCEST A CLEARLY MARKED CROSSWALK COULD BE CONSIDERED FROM STH TO NTH SIDE ON CHE OF BRIDSON & WHITFIELD STS FOR CHILDREN GOING TO AND FROM BEHOOL, SOME THOUGHT ALSO FOR SPEED HUMPS INSTALLED ON BRIDSON ST SPACED BETWEEN WILSON ST & WEST R P TO COUNTER THE SPEEDING TRAFFIC THAT FLYS DOWN BRIDSON ST ALSO SOME SPEED LIMIT SIGHS WOULD BE APPRECIATED IT'S A VERY BUSY STREET & CARRIES A LOT OF TRAFFIC.
What street do you live on?
Contact details (optional):
Email: Thank y
Disclaimer: The information contained in this publication is provided in good faith and believed to be accurate at time of publication. The Town shall in no way be liable for any loss sustained or incurred by anyone relying on the information. January 2018
E
BE BE

Do you generally support this project? Yes No	
Do you have any comments, concerns or questions about this project (included design)?	ling the concept
I like the idea however I think we should considering running all of the above	be
considering running all of the above power along the street undergroup help with the positive effect	of to
vejdyponypood	r on the
What street do you live on? Westroad	
Contact details (optional):	
Name	
Email	3
Thank you for your input.	
Disclaimer: The Information contain provided in good faith and believe of publication. The Town shall in no sustained or incurred by anyone re	d to be accurate at time way be liable for any loss
	4 7 4
SE E	

Do you generally support this project? Ves No Do you have any comments, concerns or questions about this project (includesign)? Sounds AWESOME!! His the voute my 9 year old to the and from school, plus the we take to the shops and visioner to be be friendlier.	
What street do you live on? Watson Street.	
Contact details (optional): Name: Email: Thank	
Thank	
Disclaimer: The information cont provided in good faith and believ of publication, The Town shall in a sustained or incurred by anyone	ved to be accurate at time to way be liable for any loss

E

Do you generally support this project? No Yes Do you have any comments, concerns or questions about this project (including the concept design)? The is a waste of public money with no sensible purpose. If it has, an impact on rates it will be at the expense of more worthwhile projects pent on cycling it should be to ensure that busines on, as ere west Streets What street do you live on? WEST ROAD Contact details (optional): Name Email Than Disclaimer: The information contained in this publication is provided in good faith and believed to be accurate at time of publication. The Town shall in no way be liable for any loss sustained or incurred by anyone relying on the information. January 2018

Do you generally support this project? Yes No Do you have any comments, concerns or questions about this project (including the concept design)? THE STATE GOV & NOW THE SHIRE IS GOING TO SPOND OUR RATES ON PROVIDING MORE FACILITIES TOX CYCHESTS. BUT THEY ARE NOT ASKED TO PAY AN ANNUAL FEE TO HEEP WHEEP THE INTRACTURE - WE MOTORISTE PRY REGO FOR / INST GTC TO HAVE THE RIGHT TO USE THE ROLLS. NOW WE GET THE 30 KISMS / PMETRE RUCE BUT ALOT SPORTS REPTRICTIONS ON THE CYCLOSTS - NO REQUIREMENT TO RISE SINGLE FILE / NO REQUIREMENT TO INSCRIMENTAL BHORE WANNE FICE THU IS A KORM OF REVORED DISCRIMINATION WEST RE What street do you live on? Contact details (optional): Name: Email: Thank you for your input. Disclaimer: The information contained in this publication is provided in good faith and believed to be accurate at time of publication. The Town shall in no way be liable for any loss sustained or incurred by anyone relying on the information. January 2018

Do you generally support this project	? Yes No
design)?	s or questions about this project (including the concept
I do support this project doesn't negatively is street. Faveing how a at ork vitersection times when the new e	ect/concept as long as it impact on residents in the Iready become an issue in Whitfield which is effecting residents during acting options are open for business.
What street do you live on? Par W	
Contact details (optional):	
Name:	
Email:	Laday.
Thank you for your input.	Disclaimer: The information contained in this publication is provided in good faith and believed to be accurate at time
	of publication. The Town shall in no way be liable for any loss sustained or incurred by anyone relying on the information. January 2018
RE RESERVED	

Do you generally support this project? Yes No	
Do you have any comments, concerns or questions about this project design)?	ct (including the concept
I have a concern about the speed so	ema Vehicles
Come Down Bridson ST from Renny	ST/SHACKleton ST
Come Down Bridson ST from Renny Roundabout this has been a long ten has been pointed out to Town of Basso	of problem which
I would suggest you need to slow	Traffic Down
coming Down this Hill because the vehicles approaching the whitefield intersection in this	are going very fast
What street do you live on? Bridson STREET COR	Market 2
SICCOLD BY CIRCLE Crick	withdata
Contact details (optional): Name:	
	wee
Email:	
Thank you for your input.	
provided in good faith of publication. The Tow	ation contained in this publication is and believed to be accurate at time on shall in no way be liable for any loss
sustained or incurred b	by anyone relying on the information. January 2018
E	* *
RE CONTROLLED	0 0 0 N


Do you generally support this project? Ves No
Do you have any comments, concerns or questions about this project (including the concept design)?
Sounds great - especially for children
Sounds great - especially for children travelling to Bassendean Primary School
What street do you live on? Whitfeld Street
Contact details (optional):
Nam
Ema
Thank you for your input.
Disclaimer: The information contained in this publication is provided in good faith and believed to be accurate at time of publication. The Town shall in no way be liable for any loss
sustained or incurred by anyone relying on the information. January 2018
YAT TITT I TITT
E AS .
A RECORD

an the tottow condution
Do you generally support this project? Yes X No
Do you generally support this project? Yes X No Do you have any comments, concerns or questions about this project (including the concept design)?
The same live at #79, on a very small cul-de-sac section of whitfield st, Between Bridson + watson streets. We are concerned, as are our neighbours that the street will be opened up. As it is, we have had problems with cars driving across our verges and the pavement to get through and so opening up this section will, I aim sure, cause this to happen even more. I am surport of the projector the condition that the cul-de-sac is not opened up:
What street do you live on? whit field
Contact details (optional):
Name:
Email:
Thank you for your input.
Disclaimer: The information contained in this publication is provided in good faith and believed to be accurate at time of publication. The Town shall in no way be liable for any loss sustained or incurred by anyone relying on the information. January 2018
A A SE STATE OF A STAT

Whitfield Safe Active Street Project - Feedback

I support the project and offer a number of constructive and cost saving suggestions

- 1. Change the nominated street tree for Whitfield St from Red Flowering Gum E. Ficifolia to a variety of species suited to clay soils that will grow quickly and have a wide canopy. Red Flowering Gums perform very poorly in clay soil and prefer well drained sand. This preference is evident in the newly planted trees south of Reid St where most are visibly stressed as they have gone into species survival mode and are putting energy into flowering and nut (seed) production rather than the expected vigorous growth expected in young trees. The JDA report, on page one, states that clay is present below the topsoil down to depths of approximately 12 to 16 metres and that infiltration of the natural soil will be poor.
- 2. Bridson St is a very busy Local Distributor road and traffic controls here should be upgraded to those proposed at Reld and Palmerston Sts.
- 3. Abandon the proposal for Whitfield St south of Reid St. This is a quiet, low usage cul de sacked 'no through road' and residents recently declined the offer to have a footpath. Instead continue to widen the path on West Rd from Villiers St to Reid St and then duplicate the crossing proposed to go at the Villiers St intersection. Raise the paving 'entry statement' opposite 148 West Rd. (For the record this paving was meant to be raised when constructed but the supervisor misread the plans and set the paving into the road). Complete the link along Reid St to Whitfield St. There is already a well-established use pattern of cyclists 'following the river' and going West, Reid to Bassendean Pde. This suggestion achieves the same desired outcome but is far less expensive.
- 4. Enhance the project by approaching the owners of the vineyard to enquire as to their interest in Council rezoning the corner location of the dwelling and winery (that Council sought to have heritage listed) as Cycle Café. This then becomes a community meeting place as described in the Notional Planning Precinct proposal and tidily links the foreshore cycle route with that of the Safe Active Street Project.



? have se reservations.
Do you generally support this project? Yes No
Do you have any comments, concerns or questions about this project (including the concept design)?
As a resident of 85 OPR living on the Whithield side of the Unitaling. I am concerned for the brucks needing access to our hilding and the Unsinesse in the even . It is now a very they intersect street opp to Palmerstan. Loosing Park is also of concern. What street do you live on? WHITEFIELD ST
Contact details (optional):
Emai
Thank you for your input.
Disclaimer: The information contained in this publication is provided in good faith and believed to be accurate at time of publication. The Town shall in no way be liable for any loss sustained or incurred by anyone relying on the information. January 2018
A REAL AND A

re: Whitfield Safe Active Street Project

Our concerns are the following:-

- A. Large 6 wheel trucks use our right-of-way to collect bins, empty the grease trap and general deliveries to the rear of the shops at 77-83 Old Perth Road. We are in the process of checking the turning circle of these vehicles.
- B. The entry from Old Perth Road into Whitfield Street will be very tight if 2 commercial vehicles are there at the same time, as you are aware each vehicle is 2.4 metres wide plus their mirrors.
- C. The Town is promoting more denser living and we now have quite a few eateries in this area and we are now losing parking bays.
- D. We are not against safer bike paths, but maybe more thought needs to be put into this project and in this particular section of Whitfield Street.
- E. If someone from this project would care to look at the verge at 32 Whitfield Street on general and recycle bin days they may have concerns how your contractor can collect all of these bins in a safe manner.



What a load of rubbish.

How are our visitors going to park? In the next street? Are children allowed to play in the street? How many people who live in Bassendean are bikers, most come from outside Bassendean, and the council should put the people of Bassendean first.

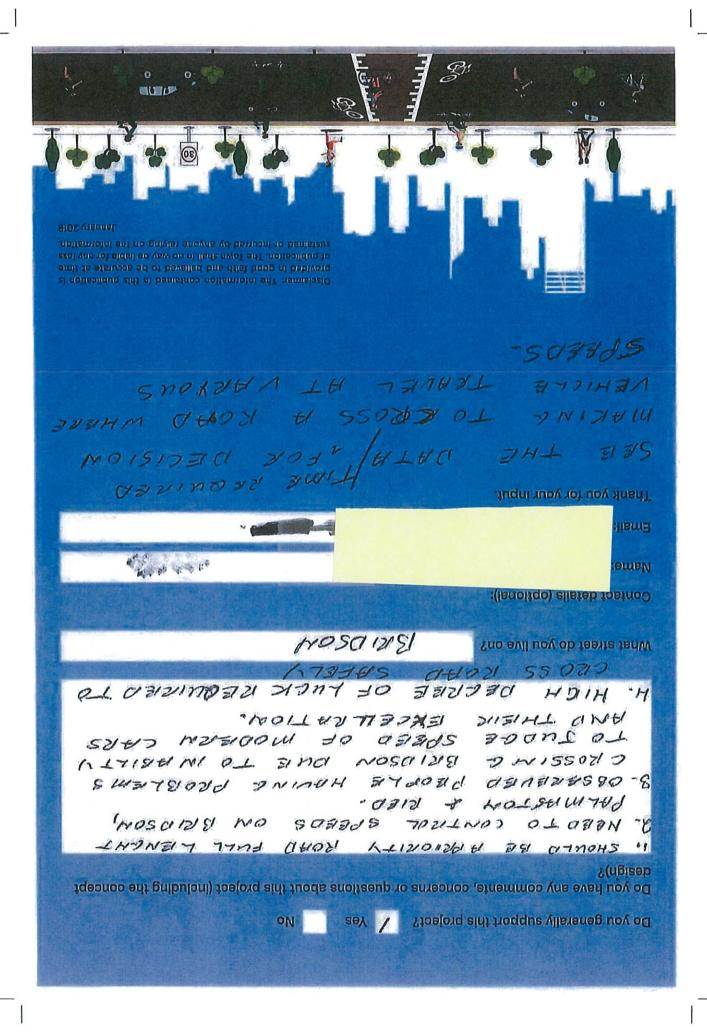
Have you looked at who rides bikes? At this moment in time, most bikes use North Road and Bassendean Parade from Guildford road and bridge to connect to Sandy Beach.

North Road with its wide verges would make for a good bike path, without the need for road slow points, no need to make expensive road works

WHAT A WASTEFUL USE OF TAX PAYERS MONEY.



Do you generally support this project? Yes No Do you have any comments, concerns or questions about this project (including the concept design)?
During school pick ups children will be at risk. Put more cars on the other side of BPS. More near missis on whitfield St everyday. Putting more tide on the road will with bike is deadly mix
What street do you live on? WATSON
Contac (aptional): Name:
Email
Thank you for your input.
Disclaimer: The information contained in this publication is provided in good faith and believed to be accurate at time of publication. The Town shall in no way be liable for any loss sustained or incurred by anyone relying on the information. January 2018
I I I I I I I I I I I I I I I I I I I
The second second



Do you generally support this project? Yes Do you have any comments, concerns or questions about this project (including the concept design)? Parking BRS at ranking at BPS is crazy making is restricted access will make this time worse. Throw kids in atta the same time is dangerous. Also, cur writted and old ferth road is very busy, there are units there with 40 + households. What street do you live on? What Street do Contact details (optional): Nam Thank you for your input. provided in good faith and believed to be accurate at time of publication. The Town shall in no way be liable for any loss

Do you generally support this project? VYes No Do you have any comments, concerns or questions about this project (including the concept design)? Brillandt iolea. Love the cul-de-sacs. It will stop the trucks and extra traffic which will make it safer for cyclists of children. What street do you live on? Whitfield St Contact details (optional): Name: Email: Thank you for your input.

Do you generally support this project? Ves Do you have any comments, concerns or questions about this project (including the concept design)? The concerpt plan is a winner. I do like the culdesac. What street do you live on? WHITFIELD ST. Contact details (optional): Nam Emai Thank you for your input. Disclaimer: The information contained in this publication is provided in good faith and believed to be accurate at time of publication. The Town shall in no way be liable for any loss sustained or incurred by anyone relying on the information.

Do you generally support this project?
Do you have any comments, concerns or questions about this project (including the concept design)?
Agree with concept totally however would like to see following points being take into consideration: 1. Restrict parking in front of residential homes between # 16 WHITFIELD Old Perts. Road to 2-br limits. 2. Provide these residents with parking permits for enther their visitors. Workness etc. 3. Introduce 2 sets of speed humps in order to reduce speeding drivers. 4. Introduce marked parking bays with lines to better manage parking practices along both sides of this section of wintifield st. From Guiloford Rd - Old Perts Rd.
What street do you live on? 18 LIHITPIELO ST
Contact details (optional):
Name:
Email:
Thank you for your input.
Disclaimer: The information contained in this publication is provided in good faith and believed to be accurate at time of publication. The Town shall in no way be liable for any loss sustained or incurred by anyone relying on the information. January 2018
RE LANGE OF THE RESERVE OF THE RESER

Do you generally support this project? Ves No
Do you have any comments, concerns or questions about this project (including the concept design)?
Fantastic Idea!
More eggle friendly afterns one always going to benefit the community.
Well dane!!
What street do you live on? WATSON ST
Contact details (optional):
Name:
Email:
Thank you for your input.
Disclaimer: The information contained in this publication is
provided in good faith and believed to be accurate at time of publication. The Town shall in no way be liable for any loss sustained or incurred by anyone relying on the information.
January 2018
SE S

Do you generally support this project? Yes No
Do you have any comments, concerns or questions about this project (including the concept design)?
Money would be better spend on other projects. I have lived on whitfield street a long time and don't see many people riding bikes, it needs to stay to same because of the School Parking they take up the street now and its a nightmare to go down whitfield swith all the marked Parked egyr already. What street do you live on? Intelligible
VVIII (CO)
Contact details (optional): Name:
Email:
Thank
Disclaimer: The information contained in this publication is provided in good faith and believed to be accurate at time of publication. The Town shall in no way be liable for any loss sustained or incurred by anyone relying on the information. January 2018
E E E

Do you generally support this project? Yes V No
Do you have any comments, concerns or questions about this project (including the concept design)?
I HAVE A SEVEN YEAR OLD AND A NINE YEAR OLD, WE FREQUENTLY PLOE OUR BIKES TO SANDY BEACH EASILY AMONG FOOT PATHS CURPENTLY IN PLACE. MAIN CONCERN IS INCREASE IN TRAFFIC ON HAMILTON STREET AND WE BELIEVE MONEY CAN BE USED ELSE WHERE IN THE COMMUNITY.
What street do you live on? HAMILTON STREET
Contact details (optional):
Name:
Email:
Thank you for your input.
Disclaimer: The Information contained in this publication is provided in good faith and believed to be accurate at time of publication. The Town shall in no way be liable for any loss sustained or incurred by anyone relying on the information. January 2018
RECORD OF THE RE

WHITFIELD STREET ACTIVE STREET PROJECT

Thank you for the presentation last night ,to clarify some of the ratepayers concerns.

Overall the Project will be an asset for Bassendean.

My main concern is the bottleneck Cul de Sac at the intersection of Whitfield Street and Old Perth Road.

As explained last night I live in the Apartment Complex on the corner of these Streets. There are 40 families living in this apartment in addition to 4 Commercial businesses.

Morning and evening there are the vehicle movements for these families and business people, in and out of the Basement and driveway.

During the day as many as 6 trucks go up and down the driveway to remove Rubbish ,and supply goods to the shops along OPR. These are mostly heavy vehicles and not just Utilities.

This is the only access for all these activities.

Traffic along Whitfield St also includes several COLES Freezer trucks, most often at night but also seen during the day.

Business parking along Whitfield Street is always at a premium and it is correct that these businesses have spaces available.

There has been an increase in people using the Hamburger and Pizza shops, some walking but still a lot of people coming in cars.

May I suggest that you consider making 'OFF – STREET' parking spaces on the Whitfield and Palmerston street borders of PALMERSTON PARK

The verge around the park would have room to accommodate this. This could be used as a drop off space for the School and for people using the park. Also an area for Football parking during the season.

The overall Plan will be good for the Town and if you are able to smooth out the Bottle neck at Old Perth Road it will be a real asset.

Perth Road, BASSENDEAN



Do you generally support this project? Yes No
Do you have any comments, concerns or questions about this project (including the concept design)?
Yes. As a resident of Hamilton Sheet, traffic will absolutely therease for us, There is already not enough school pering (it's always all over our verge) and this will also therease. One feedback form with theologicate information and one community
What street do you live on? Hamilton Street
Contact details (optional):
Name:
Email:
Thank you for your input.
Session with no promotion in the Bassendean Briefie (??) was simply not enough! I totally Oppose this project in it current lecation. Please cloose a street that is not under the xishy pressure as Whitheld Street is —) Disclaimer: The Information contained in this publication is provided in good faith and believed to be accurate at time pf publication. The Town shall in no way be liable for any loss Year's simply month the trafficient or incurred by anyone relying on the Information. January 2018 and paring issues to surrounding streets The contribation means asking / putting afteraction of the contribation
REAL AND

Whitfield St Boulevard

General response:

- Support for beneficial change: I live on Whitfield St and support the notion of PSPs feeding into Safe Active Streets.
- WSUD opportunities: I strongly support the implementation of water sensitive urban design for road verges and drains and see this proposal as an opportunity to make some real changes along this route please give this high priority.
- Design templates: I ask that common sense prevail when looking at the reality on the
 ground so that dumb application of the model does not impose a nonsense solution such as
 seems to be about to happen along the PSP on Railway Parade alongside Success Hill Station
 where the formulaic application of a design template will cause removal of valuable
 vegetation in a very low-traffic street.

Sheet 1, 2, 3 & 4 of 15. Guildford Road

- Need a traffic design that brings trucks in and out onto Guildford Road at Whitfield St rather than from south.
- Like that the design tries to discourage trucks accessing Village from Shackleton St but is there a more effective way to do that? Where will they go when this route is closed?

Sheet 5 of 15

- Palmerston Square park replace mountable kerbing so that road drains into park. Could be used for angle parking to ease pressure on cafe strip.
- Palmerston St intersection good to switch the Stop signs to Palmerston St as this slows east-west traffic.
- · 30kph is good.

Sheet 6 of 15

• The school is the most important part of this plan. As people approach from all the access points to drop off and pickup. I did wonder why the design does not base itself around the school so that there is a safer circle of access to the east and west of the school, rather than going north-south past it but now I get that the idea is to put in a safe-cycle grid connection, rather than choose a section in isolation.

Sheet 7 & 8 of 15

- The pinch point is probably the only one in the whole plan that is likely to make a valuable difference, good to slow drivers approaching the school, perhaps help to achieve 30kph limit.
- Bridson St needs to be slowed from 60kph to 50kph or slower.
- Things are already quiet at the Watson St intersection.
- Lots of scope for tree planting.

Sheet 9 & 10 of 15

• This is already a slow section due to the closure at Watson St. Can't see any point to pinch points – let's have the WSUD features without the pinching.

Sheet 11, 12, 13 of 14

- Sheets 11 & 12 I support the removal of mountable curb all along this section as traffic is minimal and it would allow more rainwater to roadside vegetation. In particular the cul de sac end onto the Ashfield Flats.
- Can't see any point to pinch points on sheets 11 & 12 except to facilitate WSUD features is there another way to do this?
- Slowing traffic on Reid Street would be a good thing, but...
- ... I don't support putting a stop sign on a bus route in this location. It does nothing to improve the bus service and will be noisier for the near neighbours, (of which I am one).
- Actually, while I like the concept of living on a safe active street, I think the cycle path should turn into Reid St and that the Boulevard should be taken down West Road from Reid St as that is where the traffic goes and therefore the investment in road improvement would be better spent – Whitfield St south of Reid St is already a quiet boulevard – just needs the WSUD verge treatment.

Sheet 15 of 15

- Fine to connect recreational cycle path with the PSP
- Not fine to develop a major nature playground in the floodway.