
Possible future connection to Whiteman Park 5 Success Road To Train Station To City Existing Path

SUCCESS HILL RESERVE Town of Bassendean



Resting | Picnic Areas

- Resting Area
- Picnic Area: An adequate number of BBQs, seating, bins, drink fountains and strategic lighting are to be provided*.
- C. Playground
- Furniture designed using materials with natural finishes.
- Strategic location of Picnic Areas create a diversity of experience and allow for a range of activity levels. Bins to position near BBQs.
- Resting areas provide a buffer to adjacent residential and higher usage areas.
- Resting nodes within the Bush Forever and foreshore are located in existing clearings and take advantage of key views and vistas.


Legend

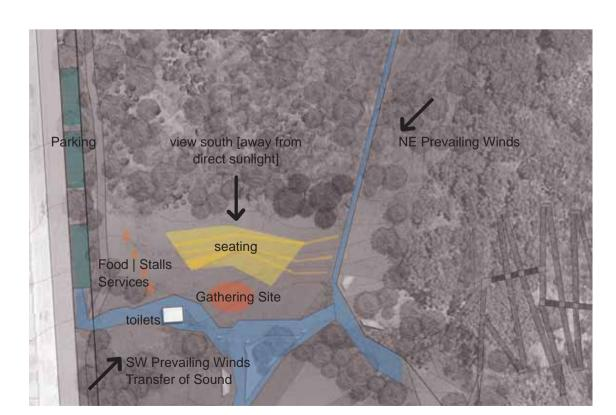
- Resting Area
- 2. Picnic Area Including Seating, BBQ's, Bins, Drink Fountains + Strategic Lighting
- 3. Gathering Site | Recreation | Events Space
- Playground Including Shade Structures
- **Existing Toilets**
- Recreational Shared Path
- Shared Path
- Boardwalk + Fishing Platform October 2007 Council adopted Stage 1 of the access stairs and floating fishing platform
- 9. Bicentennial Walk
- 10. Lookout
- 11. Subsurface Wetland
- 12. Bush Forever
- 13. Establishment of Fringing Foreshore Vegetation Endemic to the Area
- 14. Beach
- 15. Pedestrian Bridge Potential long-term vision : Joint venture between various Government agencies
- 16. Bike Racks
- 17. Carpark with Porous Paving [25 Bays]
- 18. Vegetated Carpark Evapotranspiration Swale
- 19. Potential Overflow Grassed Carpark
- 20. Grove of Trees
- 21. Freshwater Spring A
- 22. Freshwater Spring B



Gathering Site | Recreation | Events Space

- Gathering Site | Recreation | Events Space is centrally located between Picnic Areas.
- Wide terracing enables varying recreational opportunities. This space can also perform the dual role of accommodating and











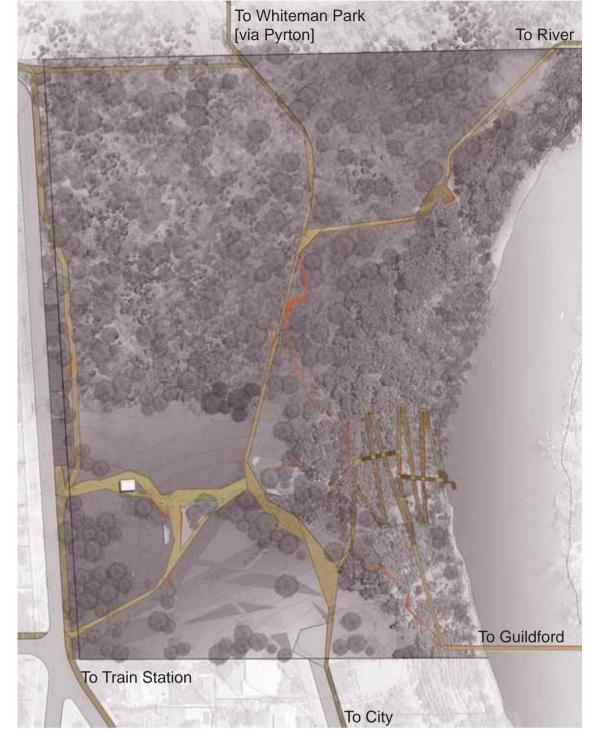
Calytrix flaverscens - Yellow Starflower



Calytrix fraseri - Pink Summer Calytrix

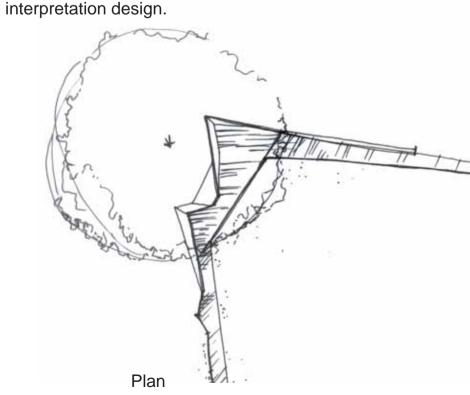


Dasypogon bromeliifolius - Pineapple Bush



Interpretive Trails | Pedestrian Movement

- Network of interpretive trails which communicate historical, cultural and environmental significance of the site bringing understanding, insight and interest.
- Pathways formalise existing tracks and to incorporate key vantage points to provide equitable links between regional destinations and
- Pathway widens and narrows to accommodate varied usage and
- All paths allow for universal access and constructed using natural
- Interpretation signage located along trails and incorporated at picnic and resting areas.
- Consultation with Indigenous community members to assist with



Parking + Roads

- Proposed Parking
- **Existing Parking**
- Vegetated Carpark Evapotranspiration Swale
- D. Potential Overflow Carpark
- More efficient configuration of parking reclaimes public open space for the community.
- Evapotranspiration Swale provides collection and treatment of stormwater runoff.
- An adequate number of bike racks are to be provided*.

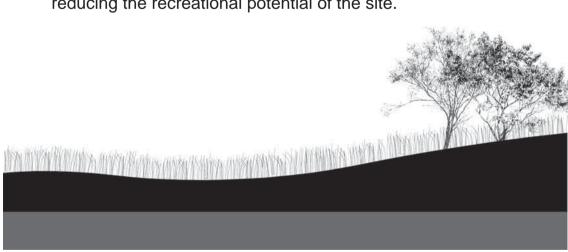
* [to be determined during D+D].






Subsurface Stormwater Treatment Wetland + Foreshore Restoration

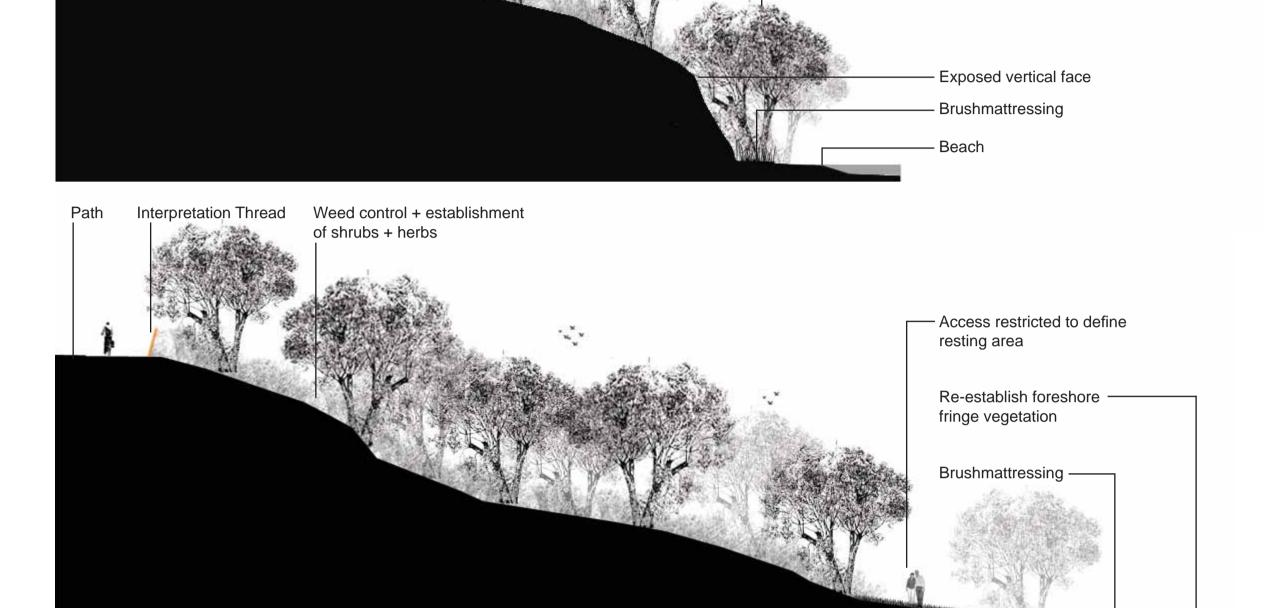
- Subsurface Flow Wetland Vegetated Mound
- Subsurface Flow Wetland Grass Cover Cascade, structural integrity to be examined
- Establishment of Fringing Foreshore Vegetation Endemic to the
- To provide substantial improvement in stormwater quality prior to discharge to the Swan River.
- Subsurface treatment allows for treatment to occur without reducing the recreational potential of the site.



Typical Section - A. Subsurface Flow Wetland - Vegetated Mound



Typical Section - B. Subsurface Flow Wetland - Grass Cover



Foreshore Restoration

Interpretation Thread

Weed control + establishment

of shrubs + herbs

- Long-term protection of the foreshore through bioengineering and
- Planting of deep rooted species to stabilise embankment above
- Establishment of rushes and sedges for stabilisation and prevention of further erosion.





Planting of deep rooted species

- Establishment of tree line at base

at top of vertical face







Perspective